

COPY OF ORDINANCE (ORD.#	SE # (1) 150016-005 P&Z DATE		CC DATE
□ SPECIFIC USE PERMIT □ APPLICATIONS □ ZONING CHANGE □ RECIEPT □ PD CONCEPT PLAN □ LOCATION MAP □ PON MAP □ PON MAP □ FLU MAP □ NEWSPAPTER PUBLIC NOTICE □ 500-FT. BUFFER PUBLIC NOTICE □ PROJECT REVIEW □ SITE PLAN □ STAFF REPORT □ LANDSCAPE PLAN □ CORRESPONDENCE □ TREESCAPE PLAN □ COPY-ALL PLANS REQUIRED □ PHOTOMETRIC PLAN □ COPY-MARK-UPS □ BUILDING ELEVATIONS □ CITY COUNCIL MINUTES-LASERFICHE	/ED/DENIED ARB DATE	_ HPAB DATE	PARK BOARD DATE
SITE PLAN APPLICATION SITE PLAN SITE PLAN LANDSCAPE PLAN TREESCAPE PLAN PHOTOMETRIC PLAN BUILDING ELEVATIONS 500-FT. BUFFER PUBLIC NOTICE PROJECT REVIEW CORRESPONDENCE CORRESPONDENCE COPY-ALL PLANS REQUIRED COPY-MARK-UPS CITY COUNCIL MINUTES-LASERFICHE	ZONING APPLICATION SPECIFIC USE PERMIT ZONING CHANGE PD CONCEPT PLAN	☐ COI ☐ APF ☐ REC ☐ LOC ☐ HO. ☐ POI ☐ FLU	PY OF ORDINANCE (ORD.#PLICATIONS CIEPT CATION MAP A MAP N MAP
MATERIAL SAMPLES MINOTES-LASERFICHE	☐ SITE PLAN ☐ LANDSCAPE PLAN ☐ TREESCAPE PLAN ☐ PHOTOMETRIC PLAN	☐ 500 ☐ PRO ☐ STA ☐ COI ☐ COI ☐ COI ☐ CIT	O-FT. BUFFER PUBLIC NOTICE DJECT REVIEW AFF REPORT RRESPONDENCE PY-ALL PLANS REQUIRED PY-MARK-UPS
	PLATTING APPLICATION MASTER PLAT PRELIMINARY PLAT FINAL PLAT REPLAT ADMINISTRATIVE (MINIOR PLAT		
☐ MASTER PLAT ☐ PRELIMINARY PLAT ☐ FINAL PLAT ☐ USE OF THE PLAT ☐	☐ VACATION PLAT ☐ LANDSCAPE PLAN ☐ TREESCAPE PLAN	ZONIN	G MAP UPDATED

From: John Delin
To: Miller, Ryan

Subject: Ladera Rockwall Hwy 66 Landscape

Date: Tuesday, February 06, 2018 1:33:09 PM

Attachments: image001.jpg

17191SUR (08-15-17).pdf 17191SUR (01-26-18).pdf

2018.02.06 SOUTH BERM SCREENING COLOR.PDF

Importance: High

Ryan,

Last week it was brought to our attention the Title Co in our purchase transaction left off the Easement for North Texas Municipal Water District. This is a 30' easement (see attached before and after surveys) which runs parallel to Hwy 66 from the property line North towards our homes. This is a major miss by the Title Abstract and is causing major issues and also conflicts with the Landscape requirements for Hwy 66.

Also Attached you will find a proposed alternate to the landscape requirement. It features removing the trees and instead berming 3-4' in height, the 30' easement along with the planting of shrubs and other "grass plants" to create what we believe will be a viable alternate. NTMWD will not allow ANY trees in their easement, however they will allow plants. Additionally you will note that the wrought iron fence we proposed with Stone Columns cannot be allowed in the easement. We believe (waiting for their approval) they will allow wrought iron fence without stone columns. So we are proposing 2 fence items. The first and best choice would be to allow the fence without columns in the easement. The 2nd and worse choice would be to move the fence to the North Easement line with Stone Columns. We believe this would be visually VERY unappealing due to the fences proximity to the homes.

Thank you for getting these on the calendars for P&Z and Council that we discussed and let me know if you need any additional information.

Best,

John Delin 817.252.4281 D 817.919.8111 C

john@integritygroups.com

IntegrityGroups.com | LaderaTexas.com 361 W Byron Nelson Blvd Ste. 104, Roanoke, TX 76262 Main Office (817) 430-3318

Integrity-Group-Logo-EMAIL
2

Confidentiality Notice:

This e-mail and any attachments may contain confidential and/or copyright protected information and is intended for the sole use of recipient and may not be used, altered, distributed or changed without expressed written permission from sender. If you are not the intended recipient, please notify the sender immediately by return e-mail, delete this e-mail and destroy any copies. Any dissemination, use, reproduction or forwarding of this information by a person other than the intended recipient is unauthorized and may be illegal. Unless otherwise stated, opinions expressed in this e-mail are those of the author and may not reflect the view or opinions of Integrity Group, LLC, or any party it is representing. This email and any attachments is covered by the Electronic Communications Privacy Act, 18 U.S.C. 2510 et seq.



TO: Planning and Zoning Commission

FROM: Ryan Miller, *Director of Planning and Zoning*

DATE: February 13, 2018

SUBJECT: Variance Request for PD-85

On October 16, 2017, the City Council approved Planned Development District 85 (PD-85) establishing zoning for a 37.932-acre tract of land composed of two (2) separate tracts of land that are situated at the northeast and northwest corners of the intersection of John King Boulevard and SH-66. On the northwest side of the intersection is a 9.894-acre tract of land (*i.e. Tract 1*) and on the northeast side of the intersection is a 28.011-acre tract of land (*i.e. Tract 2*). Upon approval of the zoning *Tract 1* was designated for General Retail (GR) District land uses and *Tract 2* was designated for an age restricted senior living community -- *setup in a condominium regime (i.e. all single family homes will be constructed on a single condominium lot)* -- subject to Single Family 7 (SF-7) District land uses. The proposed age restricted, senior living community was planned to consist of 84-89 single-family homes. On January 16, 2018, the City Council approved a preliminary plat for the condominium lot on *Tract 2*.

On February 6, 2018, the applicant of these cases (i.e. John Delin of Integrity Groups) contacted staff to notify them that the title company had missed locating a 30' North Texas Municipal Water District (NTMWD) easement on the survey that runs parallel to SH-66. This easement conflicts with the landscape and hardscape requirements approved with PD-85 [Section F(2)(a), Exhibit 'C'; Ordinance No. 17-55], which state, "(a) minimum of a 20-foot landscape buffer shall be provided along the frontage of SH-66 ... and shall incorporate ground cover, a built-up berm and/or shrubbery or a combination there of ... (i)n addition, two (2) canopy trees and four (4) accent trees shall be planted per 100-linear feet." Specifically, the NTMWD has told the applicant that no trees are to be planted within the easement. In addition. PD-85 [Section E, Exhibit 'C'; Ordinance No. 17-55] requires that the applicant construct a six (6) foot wrought iron fence with masonry columns a maximum of 45-feet on center. The NTMWD has stated that the masonry columns would not be permitted to be constructed within the easement; however the six (6) wrought iron fence maybe permitted to be constructed within the easement pending approval of the proposed location of the fence by the NTMWD. As of the date of this memorandum, the NTMWD has not granted approval of the fence location. Staff should also note that the easement may reduce the number of units that the applicant can provide on the property.

In response to these developments, the applicant is requesting that the City Council grant variances to the landscape, hardscape and fencing requirements in accordance with the variance procedures outlined in PD-85. These requirements state, "(t)he variance procedures and standards for approval that are set forth in the Unified Development Code [Ordinance No. 04-38] shall apply to any application for variances to this ordinance." [Section N, Exhibit 'C'; Ordinance No. 17-55] This would translate to the following:

1) Landscape and Hardscape Requirements. The landscape and hardscape requirements were inserted into the ordinance in accordance with the SH-66 Overlay (SH-66 OV) District.

The variance procedures for this district require that any variance to the overlay district requirements be subject to a three-quarter (¾) majority vote of all City Council members present for approval of the request, with a minimum of four (4) affirmative votes.

2) Fencing Requirements. The fencing requirements were inserted in accordance with the typical Planned Development District standards contained in Article X, Planned Development Regulations, of the Unified Development Code. This section states that all variances shall be subject to the Criteria for Granting Special Exceptions contained is Section 8.5 of Article II, Authority and Administrative Procedures, of the Unified Development Code. This means that the variance to the fence requirements will require a simple majority vote of all City Council members present.

In lieu of conforming to the landscaping requirements in PD-85, the applicant has submitted an alternative landscape plan showing a three (3) foot berm and increased shrub and ground cover planting. In addition, the applicant has indicated two (2) possible alternatives for the fence location and construction: (1) the fence be located within the easement without the masonry columns (*i.e.* not in conformance with PD-85), and (2) the fence be located outside of the easement with the masonry columns (*i.e.* in conformance with PD-85). The applicant's letter (contained in the attached packet) states a preference for Option 1 due to the separation of the fence from the back of the proposed homes (see attached alternative landscape plan for a depiction of the two [2] proposed fence locations).

In evaluating variance requests, the City Council is asked to review the request to establish if there is a unique or extraordinary condition that would constitute a hardship or that would prohibit an applicant from conforming to the requirements of the zoning. In this case, the applicant was not aware of the easement until after the zoning and preliminary plat were approved, and had the intent of complying with the ordinance at the time of adoption. The applicant's situation may constitute a hardship; however, variance requests are discretionary decisions for the City Council pending a recommendation from the Planning and Zoning Commission. Should the Planning and Zoning Commission have any questions staff will be available at the February 13, 2018 meeting.

From: John Delin
To: Miller, Ryan

Subject: Ladera Rockwall Hwy 66 Landscape

Date: Tuesday, February 06, 2018 1:33:09 PM

Attachments: image001.jpg

17191SUR (08-15-17).pdf 17191SUR (01-26-18).pdf

2018.02.06 SOUTH BERM SCREENING COLOR.PDF

Importance: High

Ryan,

Last week it was brought to our attention the Title Co in our purchase transaction left off the Easement for North Texas Municipal Water District. This is a 30' easement (see attached before and after surveys) which runs parallel to Hwy 66 from the property line North towards our homes. This is a major miss by the Title Abstract and is causing major issues and also conflicts with the Landscape requirements for Hwy 66.

Also Attached you will find a proposed alternate to the landscape requirement. It features removing the trees and instead berming 3-4' in height, the 30' easement along with the planting of shrubs and other "grass plants" to create what we believe will be a viable alternate. NTMWD will not allow ANY trees in their easement, however they will allow plants. Additionally you will note that the wrought iron fence we proposed with Stone Columns cannot be allowed in the easement. We believe (waiting for their approval) they will allow wrought iron fence without stone columns. So we are proposing 2 fence items. The first and best choice would be to allow the fence without columns in the easement. The 2nd and worse choice would be to move the fence to the North Easement line with Stone Columns. We believe this would be visually VERY unappealing due to the fences proximity to the homes.

Thank you for getting these on the calendars for P&Z and Council that we discussed and let me know if you need any additional information.

Best,

John Delin 817.252.4281 D 817.919.8111 C

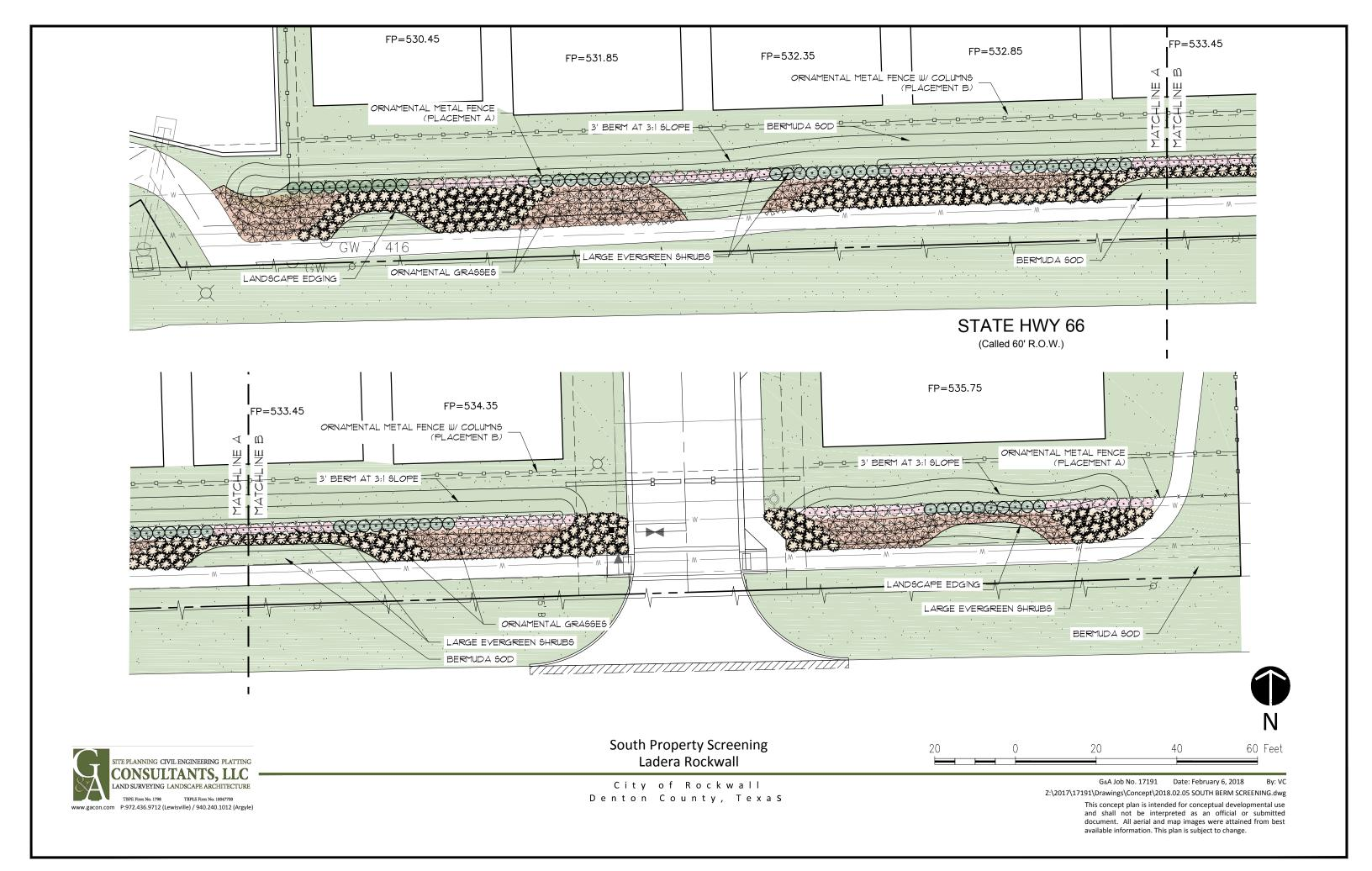
john@integritygroups.com

IntegrityGroups.com | LaderaTexas.com 361 W Byron Nelson Blvd Ste. 104, Roanoke, TX 76262 Main Office (817) 430-3318

Integrity-Group-Logo-EMAIL
2

Confidentiality Notice:

This e-mail and any attachments may contain confidential and/or copyright protected information and is intended for the sole use of recipient and may not be used, altered, distributed or changed without expressed written permission from sender. If you are not the intended recipient, please notify the sender immediately by return e-mail, delete this e-mail and destroy any copies. Any dissemination, use, reproduction or forwarding of this information by a person other than the intended recipient is unauthorized and may be illegal. Unless otherwise stated, opinions expressed in this e-mail are those of the author and may not reflect the view or opinions of Integrity Group, LLC, or any party it is representing. This email and any attachments is covered by the Electronic Communications Privacy Act, 18 U.S.C. 2510 et seq.



F. M. 1141 1/2" RF Δ=3*42'00" L=187.59' N 85*22'41" E

LC=N 87*13'41" E, 187.56' 122.78' 1/2 (Called 80' R.O.W.) N 89°04'41" E 513.19' BETTY BOGARD TRACT 2 CALLED 16.000 ACRES INST. NO. 2008-00396742 CITY OF ROCKWALL CALLED 10.942 ACRES INST. NO. 2007-00389123 N 89°54'11" E 842.07' "DRAINAGE ESMT." 100 200 300 Feet CITY OF ROCKWALL, TEXAS JOHN CULLINS AND WIFE, JANE CULLINS SCALE: 1"=100' AND BURKS T. PAYNE, JR. "DRAINAGE ESMT." LEGAL DESCRIPTION CAUSE NO. 180-633 CITY OF ROCKWALL, TEXAS CALLED 3.989 ACRES Tract 1 INST. NO. 2009-00410863 JOHN CULLINS AND WIFE, JANE CULLINS 28.011 acres AND BURKS T. PAYNE, JR. M. B. Jones Survey, Abstract No. 122 CAUSE NO. 180-633 CALLED 3.989 ACRES City of Rockwall INST. NO. 2009-00410863 Rockwall County, Texas N 89**°**26'01" N 89**°**26'01" 65.39 BEING all that certain lot, tract or parcel of land situated in the M. B. Jones Survey, Abstract No. 122, N 89°26'01" E City of Rockwall, Rockwall County, Texas, and being a portion of a called 41.921 acre tract of land S 89°26'01" W 200.01' described as Tract 3, in deed to John H. Cullins, recorded in Instrument No. 2008-00396743, Deed Records, Rockwall County, Texas, and being more particularly described as follows: BEGINNING at a 1/2 inch rebar found at the southeast corner of said 41.921 acre tract, and being the southwest corner of a called 73.2744 acre tract of land described in deed to Mike L. People, recorded · N 84°45'18" E 차 in Volume 850, Page 15, Deed Records, Rockwall County, Texas, and being in the north line of U. S. √¹20.00° Highway 66; THENCE S 88°18'19"W, with the north line of U. S. Highway 66, a distance of 490.46 feet to a 1/2 inch N 84°45'18" E rebar set with cap stamped "G&A CONSULTANTS", being the most southeasterly corner of a called 3.989 20.00' acre tract of land being titled as "Highway 205 Bypass R.O.W." in City of Rockwall vs. John Cullins and Burks T. Payne, Jr., Cause No. 180-633, recorded in Instrument No. 2009-00410863, Deed Records, Rockwall County, Texas, also known as John King Boulevard; THENCE Northwesterly with the east line of said 3.989 acre tract and John King Boulevard, the following seven (7) calls: N 30°39'57" W, a distance of 19.43 feet to a 1/2 inch rebar set with cap stamped "G&A CONSULTANTS"; S 59°20'03" W, a distance of 21.30 feet to a 1/2 inch rebar set with cap stamped "G&A CONSULTANTS"; TRACT 1 N 89°26'01" E 200.01 28.011 Acres N 30°39'57" W, a distance of 211.63 feet to a 1/2 inch rebar set with cap stamped "G&A CONSULTANTS"; Northwesterly with a curve to the right having a radius of 1940.00 feet, a central angle of 25°25'15", MIKE L. PEOPLE and an arc length of 860.73 feet, whose chord bears N 17°57'20" W, a distance of 853.69 feet to a CALLED 73.2744 ACRES "HIGHWAY 205 BYPASS R.O.W." 1/2 inch rebar set with cap stamped "G&A CONSULTANTS"; VOL. 850, PG 15 CITY OF ROCKWALL, TEXAS N 05°14'42" W, a distance of 158.73 feet to a 1/2 inch rebar set with cap stamped "G&A JOHN CULLINS AND WIFE, JANE CONSULTANTS"; CULLINS AND BURKS T. PAYNE, JR. CAUSE NO. 180-633 CALLED 3.989 ACRES N 84°45'18" E, a distance of 20.00 feet to a 1/2 inch rebar set with cap stamped "G&A INST. NO. 2009-00410863 N 05°14'42" W, a distance of 136.88 feet to a 1/2 inch rebar set with cap stamped "G&A CONSULTANTS" in the south line of a called 10.942 acre tract of land described in deed to City of Rockwall, recorded in Instrument No. 2007-00389123, Deed Records, Rockwall County, Texas; THENCE N 89°26'01" E, with the south line of said 10.942 acre tract, a distance of 15.52 feet to a 1/2 CONSULTANTS"; inch rebar set with cap stamped "G&A CONSULTANTS", being the southeast corner thereof; THENCE N $00^{\circ}10'47''$ W, with the east line of said 10.942 acre tract, a distance of 271.63 feet to a 1/2inch rebar set with cap stamped "G&A CONSULTANTS", being the southwest corner of a 16.000 acre TRACT 2 tract of land described as Tract 2 in deed to Betty Bogard, recorded in Instrument No. 9.894 Acres 2008-00396742, Deed Records, Rockwall County, Texas; THENCE N 89°54'11" E, with the south line of said 16.000 acres, a distance of 842.07 feet to a 1/2 inch rebar set with cap stamped "G&A CONSULTANTS", being the southeast corner thereof and being in the west line of said 73.2744 acre tract; THENCE S 01°28'09" W, with the west line of said 73.2744 acre tract of land, a distance of 1555.42 feet to the POINT OF BEGINNING and containing approximately 28.011 acres of land. "DRAINAGE ESMT." CITY OF ROCKWALL, TEXAS ∆=7°34′10″ CONSULTANTS": JOHN CULLINS AND WIFE, JANE CULLINS R=586.00' AND BURKS T. PAYNE, JR. L=77.42'~ CAUSE NO. 180-633 CD=S 24°47'26" E CALLED 3.989 ACRES acres of land. INST. NO. 2009-00410863 CL=77.36'△=9'39'36" R=314.00'L=52.94'-S 59°20'03" W CD=S 25°50'09" E `21.30' CL=52.88'N 30°39'57" W S 30°39'57" E _S 28**°**49'11" √ 19.43° 32.25 ·60.93' ⊻s 88°18'19" ₩ 490.46'_ S 88°18'∜9" W 234.09' √ _S 88°18'19" W 553.89'_ TXDOT MON. BEARS N 8818' E 1.0' FROM PROPERTY CORNER TXDOT MON. BEARS S 8818' W 0.7' U.S. HWY 66 (Called 60' R.O.W.) NOTES: 1. Bearings based on Texas Coordinate System, North Central Zone (4202), NAD '83... 2. This survey was performed without the benefit of a current title policy. LEGEND = REBAR FOUND 5. Surveyor has made no investigation or independent search for easement of record, = CAPPED REBAR SET encumbrances, restrictive covenants, ownership title evidence, or any other facts that an = BUILDING LINE accurate abstract of title may disclose. = UTILITY EASEMENT = CAPPED REBAR FOUND 4. No flood zone area analysis has been performed on the subject property G&A = POINT OF BEGINNING G&A = G&A CONSULTANTS, INC. = PLAT RECORDS, DENTON COUNTY, TEXAS = REAL PROPERTY RECORDS DENTON COUNTY, TEXAS 5. All property corners are 1/2" rebar set with cap stamped "G&A CONSULTANTS", = MUTUAL ACCESS EASEMENT unless otherwise noted. = SANITARY SEWER EASEMENT = WATER LINE EASEMENT 6. All improvements are not shown.

LEGAL DESCRIPTION Tract 2 9.894 acres M. B. Jones Survey, Abstract No. 122 City of Rockwall Rockwall County, Texas

BEING all that certain lot, tract or parcel of land situated in the M. B. Jones Survey, Abstract No. 122, City of Rockwall, Rockwall County, Texas, and being a portion of a called 41.921 acre tract of land described as Tract 3, in deed to John H. Cullins, recorded in Instrument No. 2008-00396743, Deed Records, Rockwall County, Texas, and being more particularly described as follows:

BEGINNING at a 1/2 inch rebar set with cap stamped "G&A CONSULTANTS", being in the north line of U S. Highway 66, from which a 1/2 inch rebar found at the southeast corner of said 41.921 acres bears N 88°18'19" E, a distance 724.55 feet;

THENCE S 88'18'19" W, with the north line of U. S. Highway 66, a distance of 553.89 feet to a wooden right-of-way monument found at the southwest corner of said 41.921 acre tract, and being in the east line of F. M. 1141;

THENCE N 02°39'30" W, with the east line of F. M. 1141, a distance of 601.94 to a 1/2 inch rebar

THENCE N 01°20'56" W, continuing with the east line of F. M. 1141, a distance of 314.19 feet to a 1/2 inch rebar set with cap stamped "G&A CONSULTANTS", being the southwest corner of a called 1.837 acre tract of land described as Tract 1 in deed to Betty Bogard, recorded in Instrument No. 2008-00396742, Deed Records, Denton County, Texas;

THENCE N 89°26'01" E, with the south line of said 1.837 acre tract, a distance of 200.01 feet to a 1/2 inch rebar set with cap stamped "G&A CONSULTANTS", being the southeast corner thereof, and being at an inner ell corner of said 41.921 acre tract;

THENCE N 01°20'56" W, with the east line of said 1.837 acre tract, a distance of 400.02 feet to a 1/2 inch rebar set with cap stamped "G&A CONSULTANTS", being in the south line of a 10.942 acre tract of land described in deed to City of Rockwall, recorded in Instrument No. 2007-00389123, Deed Records, Rockwall County, Texas;

THENCE N 89°26'01" E, with the south line of said 10.942 acre tract, a distance of 65.39 feet to a 1/2 inch rebar set with cap stamped "G&A CONSULTANTS", being the most northwesterly corner of a called 3.989 acre tract of land being titled as "Highway 205 Bypass R.O.W." in City of Rockwall vs. John Cullins and Burks T. Payne, Jr., Cause No. 180-633, recorded in Instrument No. 2009-00410863, Deed Records, Rockwall County, Texas, also known as John King Boulevard;

THENCE Southeasterly with the west line of said 3.989 acre tract and John King Boulevard, the following

S 05°14'42" E, a distance of 119.42 feet to a 1/2 inch rebar set with cap stamped "G&A

N 84°45'18" E, a distance of 20.00 feet to a 1/2 inch rebar set with cap stamped "G&A

S 05°14'42" E, a distance of 189.30 feet to a 1/2 inch rebar set with cap stamped "G&A

Southeasterly with a curve to the left having a radius of 2060.00 feet, a central angle of 2319'48", and an arc length of 838.80 feet, whose chord bears S 16°54'36" E, a distance of 833.02 feet to a 1/2 inch rebar set with cap stamped "G&A CONSULTANTS";

Southeasterly with a curve to the right having a radius of 586.00 feet, a central angle of 07°34'10", and an arc length of 77.42 feet, whose chord bears S 24°47'26" E, a distance of 77.36 feet to a 1/2 inch rebar set with cap stamped "G&A CONSULTANTS";

Southeasterly with a curve to the left having a radius of 314.00 feet, a central angle of 09°39'36", and an arc length of 52.94 feet, whose chord bears S 25°50'09" E, a distance of 52.88 feet to a 1/2 inch rebar set with cap stamped "G&A CONSULTANTS";

S 30°39'57" E, a distance of 32.25 feet to a 1/2 inch rebar set with cap stamped "G&A

S 28°49'11" W, a distance of 32.25 feet to the POINT OF BEGINNIGN and containing approximately 9.894

PRELIMINARY DOCUMENT: THIS DOCUMENT SHALL NOT BE RECORDED FOR ANY PURPOSE AND SHALL NOT BE USED OR VIEWED OR RELIED UPON AS A FINAL SURVEY DOCUMENT. W. THAD MURLEY III, RPLS 5802 8/15/17

SURVEY PLAT 37.905 Acres

in the M. B. JONES SURVEY, ABSTRACT NO. 122 CITY OF ROCKWALL ROCKWALL COUNTY, TEXAS



111 Hillside Drive • Lewisville, TX 75057 • P: 972.436.9712 • F: 972.436.9715 144 Old Town Blvd. North, Ste 2 • Argyle, TX 76226 • P: 940.240.1012 • F: 940.240.1028 TBPE Firm No. 1798 TBPLS Firm No. 10047700

DRAWN BY: TM DATE: 07/20/17 SCALE: 1"=100' JOB. No. 17191

F. M. 1141 1/2" RF Δ=3*42'00" L=187.59' N 85*22'41" E

LC=N 87*13'41" E, 187.56' 122.78' 1/2 (Called 80' R.O.W.) 1/2" RF N 89°04'41" E 513.19' LEGAL DESCRIPTION Tract 1 28.011 acres B. Jones Survey, Abstract No. 122 BETTY BOGARD City of Rockwall Rockwall County, Texas TRACT 2 CALLED 16.000 ACRES BEING all that certain lot, tract or parcel of land situated in the M. B. Jones Survey, Abstract No. 122, City of Rockwall, Rockwall County, Texas, and being a portion of a called 41.921 acre tract of land described as Tract 3, in deed to John H. INST. NO. 2008-00396742 CITY OF ROCKWALL Cullins, recorded in Instrument No. 2008—00396743, Deed Records, Rockwall County, Texas, and being more particularly described CALLED 10.942 ACRES INST. NO. 2007-00389123 BEGINNING at a 1/2 inch rebar found at the southeast corner of said 41.921 acre tract, and being the southwest corner of a called 73.2744 acre tract of land described in deed to Mike L. People, recorded in Volume 850, Page 15, Deed Records, Rockwall County, Texas, and being in the north line of U. S. Highway 66; N 89'54'11" E 842.15' THENCE S 88°18'19"W, with the north line of U.S. Highway 66, a distance of 490.46 feet to a 1/2 inch rebar set with cap stamped "G&A CONSULTANTS", being the most southeasterly corner of a called 3.989 acre tract of land being titled as "Highway 205 Bypass R.O.W." in City of Rockwall vs. John Cullins and Burks T. Payne, Jr., Cause No. 180-633, recorded in Instrument No. 2009-00410863, Deed Records, Rockwall County, Texas, also known as John King Boulevard; "DRAINAGE ESMT." 100 300 Feet 200 CITY OF ROCKWALL, TEXAS THENCE Northwesterly with the east line of said 3.989 acre tract and John King Boulevard, the following seven (7) calls: JOHN CULLINS AND WIFE, JANE CULLINS SCALE: 1"=100 N 30°39'57" W, a distance of 19.44 feet to a 1/2 inch rebar set with cap stamped "G&A CONSULTANTS"; AND BURKS T. PAYNE, JR. "DRAINAGE ESMT." CAUSE NO. 180-633 S 59°20'03" W, a distance of 21.30 feet to a 1/2 inch rebar set with cap stamped "G&A CONSULTANTS"; CITY OF ROCKWALL, TEXAS CALLED 3.989 ACRES INST. NO. 2009-00410863 JOHN CULLINS AND WIFE, JANE CULLINS N 30°39'57" W, a distance of 211.63 feet to a 1/2 inch rebar set with cap stamped "G&A CONSULTANTS"; AND BURKS T. PAYNE, JR. CAUSE NO. 180-633 Northwesterly with a curve to the right having a radius of 1940.00 feet, a central angle of 25°25'15", and an arc CALLED 3.989 ACRES length of 860.73 feet, whose chord bears N 17*57'20" W, a distance of 853.69 feet to a 1/2 inch rebar set with INST. NO. 2009-00410863 cap stamped "G&A CONSULTANTS"; N 89°26'01" N 89**°**26'01' N 05°14'42" W, a distance of 158.73 feet to a 1/2 inch rebar set with cap stamped "G&A CONSULTANTS"; 65.39 N 84*45'18" E, a distance of 20.00 feet to a 1/2 inch rebar set with cap stamped "G&A CONSULTANTS"; N 89°26'01" S 89°26'01" W 200.01' N 05°14'42" W, a distance of 136.88 feet to a 1/2 inch rebar set with cap stamped "G&A CONSULTANTS" in the south line of a called 10.942 acre tract of land described in deed to City of Rockwall, recorded in Instrument No. 2007-00389123, Deed Records, Rockwall County, Texas; THENCE N 89°26'01" E, with the south line of said 10.942 acre tract, a distance of 15.52 feet to a 1/2 inch rebar set with cap N 84°45'18" E 🕏 🕻 stamped "G&A CONSULTANTS", being the southeast corner thereof; 1 20.00° THENCE N 00°10'47" W, with the east line of said 10.942 acre tract, a distance of 271.63 feet to a 1/2 inch rebar set with cap stamped "G&A CONSULTANTS", being the southwest corner of a 16.000 acre tract of land described as Tract 2 in deed to Betty Bogard, recorded in Instrument No. 2008-00396742, Deed Records, Rockwall County, Texas; N 84°45'18" E THENCE N 89°54'11" E, with the south line of said 16.000 acres, a distance of 842.15 feet to a 1/2 inch rebar set with cap 20.00' stamped "G&A CONSULTANTS", being the southeast corner thereof and being in the west line of said 73.2744 acre tract; THENCE S 01°28'09" E, with the west line of said 73.2744 acre tract of land, a distance of 1555.42 feet to the POINT OF BEGINNING and containing approximately 28.011 acres of land. 9.894 acres B. Jones Survey, Abstract No. 122 City of Rockwall Rockwall County, Texas BEING all that certain lot, tract or parcel of land situated in the M. B. Jones Survey, Abstract No. 122, City of Rockwall, Rockwall County, Texas, and being a portion of a called 41.921 acre tract of land described as Tract 3, in deed to John H. Cullins, recorded in Instrument No. 2008—00396743, Deed Records, Rockwall County, Texas, and being more particularly described TRACT 1 N 89°26'01" E 200.01 BEGINNING at a 1/2 inch rebar set with cap stamped "G&A CONSULTANTS", being in the north line of U. S. Highway 66, from 28.011 Acres which a 1/2 inch rebar found at the southeast corner of said 41.921 acres bears N 8818'19" E, a distance 724.55 feet; THENCE S 88°18'19" W, with the north line of U.S. Highway 66, a distance of 553.89 feet to a wooden right-of-way monument found at the southwest corner of said 41.921 acre tract, and being in the east line of F. M. 1141; MIKE L. PEOPLE THENCE N 02°39'30" W, with the east line of F. M. 1141, a distance of 601.94 to a 1/2 inch rebar found; CALLED 73.2744 ACRES "HIGHWAY 205 BYPASS R.O.W." VOL. 850, PG 15 THENCE N 01°20'56" W, continuing with the east line of F. M. 1141, a distance of 314.19 feet to a 1/2 inch rebar set with cap CITY OF ROCKWALL, TEXAS stamped "G&A CONSULTANTS", being the southwest corner of a called 1.837 acre tract of land described as Tract 1 in deed to Betty Bogard, recorded in Instrument No. 2008-00396742, Deed Records, Denton County. Texas: JOHN CULLINS AND WIFE, JANE THENCE N 89°26'01" E, with the south line of said 1.837 acre tract, a distance of 200.01 feet to a 1/2 inch rebar set with cap CULLINS AND BURKS T. PAYNE, JR. stamped "G&A CONSULTANTS", being the southeast corner thereof, and being at an inner ell corner of said 41.921 acre tract; CAUSE NO. 180-633 CALLED 3.989 ACRES THENCE N 01°20'56" W, with the east line of said 1.837 acre tract, a distance of 400.02 feet to a 1/2 inch rebar set with cap INST. NO. 2009-00410863 stamped "G&A CONSULTANTS", being in the south line of a 10.942 acre tract of land described in deed to City of Rockwall recorded in Instrument No. 2007—00389123, Deed Records, Rockwall County, Texas; THENCE N 89°26'01" E, with the south line of said 10.942 acre tract, a distance of 65.39 feet to a 1/2 inch rebar set with cap stamped "G&A CONSULTANTS", being the most northwesterly corner of a called 3.989 acre tract of land being titled as "Highway 205 Bypass R.O.W." in City of Rockwall vs. John Cullins and Burks T. Payne, Jr., Cause No. 180-633, recorded in Instrument No. 2009-00410863, Deed Records, Rockwall County, Texas, also known as John King Boulevard; THENCE Southeasterly with the west line of said 3.989 acre tract and John King Boulevard, the following eight (8) calls: S 05°14'42" E, a distance of 119.42 feet to a 1/2 inch rebar set with cap stamped "G&A CONSULTANTS"; N 84°45'18" E, a distance of 20.00 feet to a 1/2 inch rebar set with cap stamped "G&A CONSULTANTS"; TRACT 2 S 05°14'42" E, a distance of 189.30 feet to a 1/2 inch rebar set with cap stamped "G&A CONSULTANTS"; 9.894 Acres Southeasterly with a curve to the left having a radius of 2060.00 feet, a central angle of 2319'48", and an arc TEXAS POWER & length of 838.80 feet, whose chord bears S 16°54'36" E, a distance of 833.02 feet to a 1/2 inch rebar set with LIGHT ESMT. VOL. 56, PG. 340 cap stamped "G&A CONSULTANTS"; Southeasterly with a curve to the right having a radius of 586.00 feet, a central angle of 07°34'10", and an arc length of 77.42 feet, whose chord bears S 24°47'26" E, a distance of 77.36 feet to a 1/2 inch rebar set with cap stamped "G&A CONSULTANTS"; Southeasterly with a curve to the left having a radius of 314.00 feet, a central angle of 09°39'36", and an arc ONCOR ELECTRIC
DELIVERY ESMT.
VOL. 3522, PG. 321 length of 52.94 feet, whose chord bears S 25°50'09" E, a distance of 52.88 feet to a 1/2 inch rebar set with cap stamped "G&A CONSULTANTS"; S 30°39'57" E, a distance of 32.25 feet to a 1/2 inch rebar set with cap stamped "G&A CONSULTANTS"; "DRAINAGE ESMT." S 28°49'11" W, a distance of 60.93 feet to the POINT OF BEGINNIGN and containing approximately 9.894 acres of CITY OF ROCKWALL, TEXAS ∆=7°34′10″ JOHN CULLINS AND WIFE, JANE CULLINS R=586.00' AND BURKS T. PAYNE, JR. L=77.42'~ CAUSE NO.1180-633 CD=S 24°47'26" E CALLED 3.989 ACRES INST. NO. 2009-00410863 CL=77.36'∆=9°39'36" R=314.00'30' NORTH TEXAS MUNICIPAL
— WATER DISTRICT OF TEXAS ESMT. PRELIMINARY DOCUMENT: L=52.94'-THIS DOCUMENT SHALL NOT BE RECORDED FOR ANY PURPOSE AND SHALL VOL. 56, PG. 349 S 59°20'03" W CD=S 25°50'09" E TEXAS POWER & NOT BE USED OR VIEWED OR RELIED UPON AS A FINAL SURVEY DOCUMENT. LIGHT ESMT. VOL. 44, PG. 89 GNAL 7, 21.30' CL=52.88' TEXAS POWER & ⁶_`__N 30°39′57″ W.__ S 30°39'57" E_ **/**S 28'49'11" W. THAD MURLEY III, RPLS 5802 1/26/18 32.25**'**-1/2" R 30' NORTH TEXAS MUNICIPAL
WATER DISTRICT OF TEXAS ESMT.
VOL. 56. PG/ 351. 60.93 _S 88°18'19" W 490.46'_ WOODEN ROW S 881819" W 234.09" **SURVEY PLAT** HEADWALL Vx x x S 88'18'19" W 553.89' TXDOT MON. BEARS S 8818' W 0.7' U.S. HWY 66 FROM PROPERTY CORNER 37.905 Acres (Called 60' R.O.W.) in the M. B. JONES SURVEY, ABSTRACT NO. 122 NOTES: CITY OF ROCKWALL 1. Bearings based on Texas Coordinate System, North Central Zone (4202), NAD '83... ROCKWALL COUNTY, TEXAS This survey was prepared in connection with the real estate transaction related to LEGEND Republic Title, G.F. No, 1002-225611-RTT, and G.F. No. 1002-225512-RTT effective October 25, 2017. Any other use thereof is prohibited. SITE PLANNING CIVIL ENGINEERING PLATTING = REBAR FOUND = CAPPED REBAR SET CONSULTANTS, LLC 3. Surveyor has made no investigation or independent search for easement of record, = BUILDING LINE = UTILITY EASEMENT encumbrances, restrictive covenants, ownership title evidence, or any other facts that an = CAPPED REBAR FOUND accurate abstract of title may disclose. LAND SURVEYING LANDSCAPE ARCHITECTURE = POINT OF BEGINNING G&A = G&A CONSULTANTS, INC. 4. No flood zone area analysis has been performed on the subject property G&A = PLAT RECORDS, DENTON COUNTY, TEXAS 111 Hillside Drive • Lewisville, TX 75057 • P: 972.436.9712 • F: 972.436.9715 = REAL PROPERTY RECORDS DENTON COUNTY, TEXAS 144 Old Town Blvd. North, Ste 2 • Argyle, TX 76226 • P: 940.240.1012 • F: 940.240.1028 = MUTUAL ACCESS EASEMENT TBPE Firm No. 1798 TBPLS Firm No. 10047700 5. All property corners are 1/2" rebar set with cap stamped "G&A CONSULTANTS",

= SANITARY SEWER EASEMENT

= WATER LINE EASEMENT

unless otherwise noted.

6. All improvements are not shown.

DRAWN BY: TM DATE: 07/20/17 SCALE: 1"=100' JOB. No. 17191

Revisions:

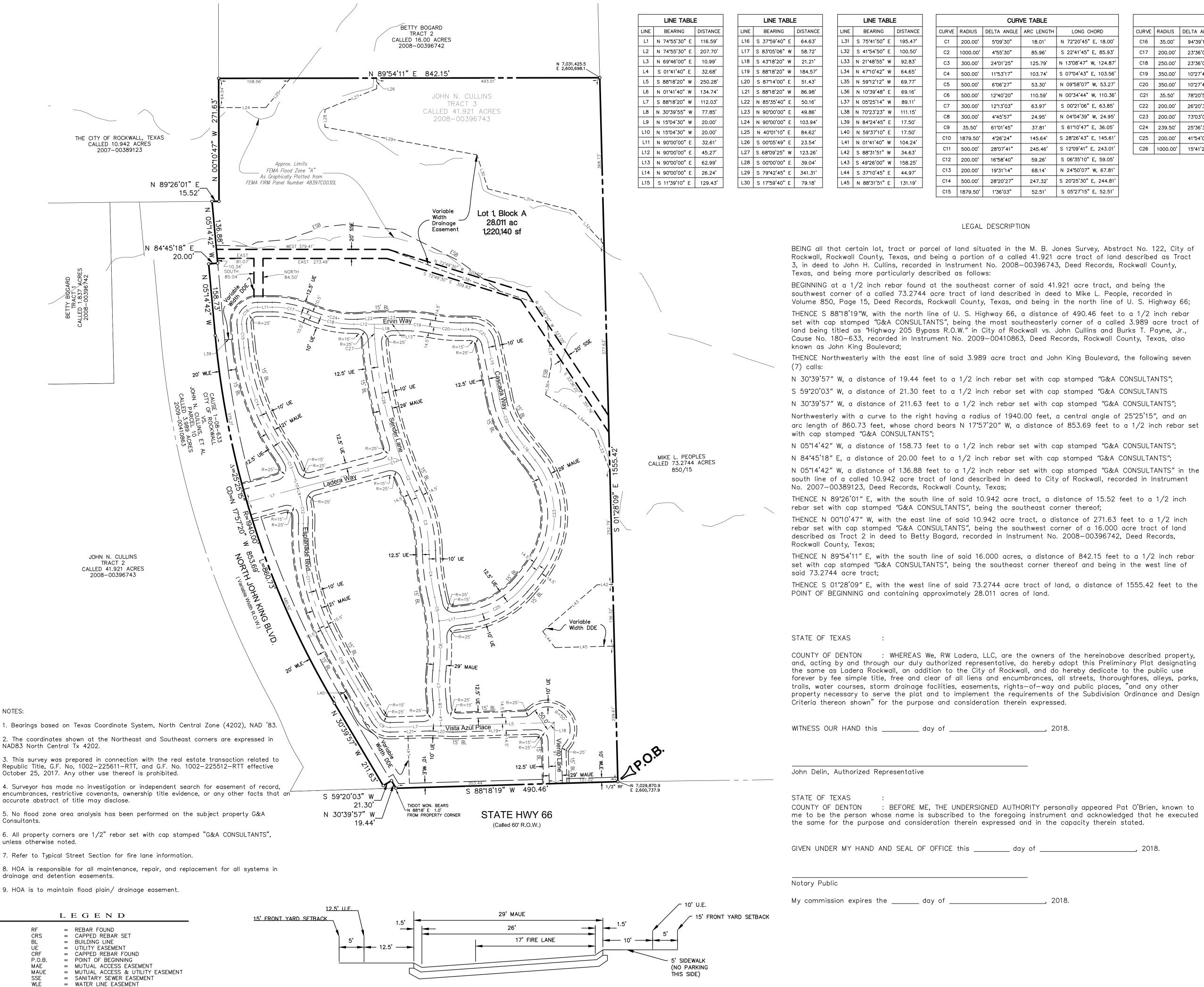
01/26/18 - ADD ESMT

EXHIBIT NCEPT F 0

THIS DOCUMENT IS FOR INTERIM REVIEW AND IS NOT INTENDED FOR CONSTRUCTION, BIDDING, OR PERMIT PURPOSES. G&A CONSULTANTS, F-1798 ROBERT JOHN DOLLAK, JR., P.E. #86898 DATE 9/20/2017

17191





TYPICAL STREET SECTION (NTS)

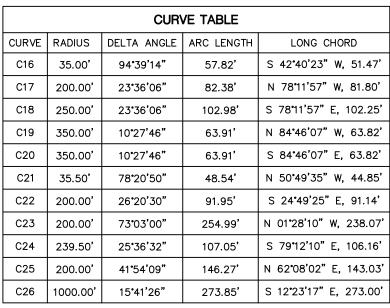
*PARKING ALLOWED ON ONE

SIDE OF STREET ONLY, OPPOSITE SIDE OF SIDEWALK

= PIPELINE EASEMENT

= DRAINAGE & DETENTION EASEMENT

= EROSION HAZADROUS SETBACK





200

300 Feet



SCALE: 1"=100'

Recommended for Preliminary Approval

Chairman, Planning & Zoning Commission

Approved for preparation of Final Plat

Mayor, City of Rockwall, Texas

SURVEYOR'S STATEMENT

I, W. Thad Murley III, a Registered Professional Land Surveyor in the State of Texas, have prepared this plat of the above property from an actual survey on the ground, and this plat represents that survey made by me or under my supervision.

PRELIMINARY DOCUMENT:
THIS DOCUMENT SHALL NOT BE RECORDED FOR ANY PURPOSE AND SHALL NOT BE
USED OR VIEWED OR RELIED UPON AS A FINAL SURVEY DOCUMENT.
W. THAD MURLEY III, RPLS 5802 1/3/18

W. Thad Murley III Texas Registration No. 5802

PRELIMINARY PLAT
Lot 1, Block A
LADERA ROCKWALL
28.011 Acres
Zoned: PD-85

M. JONES SURVEY, ABSTRACT NO. 122
CITY OF ROCKWALL
ROCKWALL COUNTY, TEXAS

in the



SITE PLANNING CIVIL ENGINEERING PLATTING CONSULTANTS, LLC LAND SURVEYING LANDSCAPE ARCHITECTURE

111 Hillside Drive • Lewisville, TX 75057 • P: 972.436.9712 • F: 972.436.9715

144 Old Town Blvd. North, Ste 2 • Argyle, TX 76226 • P: 940.240.1012 • F: 940.240.1028

TBPE Firm No. 1798

TBPLS Firm No. 10047700

DRAWN BY: CC DATE: 12/14/2017 SCALE: 1"=100' JOB. No. 17191

OWNER/DEVELOPER
RW LADERA, LLC.
361 W. BYRON NELSON
BLVD. STE. 104
ROANOKE, TX 76262
Ph. 817.430.3318
Contact: John Delin

Case No. P2017-068



TO: Mayor and City Council

CC: Rick Crowley, *City Manager*

Brad Griggs, Assistant City Manager

FROM: Ryan Miller, *Director of Planning and Zoning*

DATE: February 19, 2018

SUBJECT: Variance Request for PD-85

On October 16, 2017, the City Council approved Planned Development District 85 (PD-85) establishing zoning for a 37.932-acre tract of land composed of two (2) separate tracts of land that are situated at the northeast and northwest corners of the intersection of John King Boulevard and SH-66. On the northwest side of the intersection is a 9.894-acre tract of land (*i.e. Tract 1*) and on the northeast side of the intersection is a 28.011-acre tract of land (*i.e. Tract 2*). Upon approval of the zoning *Tract 1* was designated for General Retail (GR) District land uses and *Tract 2* was designated for an age restricted senior living community -- *setup in a condominium regime (i.e. all single family homes will be constructed on a single condominium lot)* -- subject to Single Family 7 (SF-7) District land uses. The proposed age restricted, senior living community was planned to consist of 84-89 single-family homes. On January 16, 2018, the City Council approved a preliminary plat for the condominium lot on *Tract 2*.

On February 6, 2018, the applicant of these cases (i.e. John Delin of Integrity Groups) contacted staff to notify them that the title company had missed locating a 30' North Texas Municipal Water District (NTMWD) easement on the survey that runs parallel to SH-66. This easement conflicts with the landscape and hardscape requirements approved with PD-85 [Section F(2)(a), Exhibit 'C'; Ordinance No. 17-55], which state, "(a) minimum of a 20-foot landscape buffer shall be provided along the frontage of SH-66 ... and shall incorporate ground cover, a built-up berm and/or shrubbery or a combination there of ... (i)n addition, two (2) canopy trees and four (4) accent trees shall be planted per 100-linear feet." Specifically, the NTMWD has told the applicant that no trees are to be planted within the easement. In addition, PD-85 [Section E, Exhibit 'C'; Ordinance No. 17-55] requires that the applicant construct a six (6) foot wrought iron fence with masonry columns a maximum of 45-feet on center. The NTMWD has stated that the masonry columns would not be permitted to be constructed within the easement; however the six (6) wrought iron fence maybe permitted to be constructed within the easement pending approval of the proposed location of the fence by the NTMWD. As of the date of this memorandum, the NTMWD has not granted approval of the fence location. Staff should also note that the easement may reduce the number of units that the applicant can provide on the property.

In response to these developments, the applicant is requesting that the City Council grant variances to the landscape, hardscape and fencing requirements in accordance with the variance procedures outlined in PD-85. These requirements state, "(t)he variance procedures and standards for approval that are set forth in the Unified Development Code [Ordinance No. 04-38] shall apply to any application for variances to this ordinance." [Section N, Exhibit 'C'; Ordinance No. 17-55] This would translate to the following:

- 1) Landscape and Hardscape Requirements. The landscape and hardscape requirements were inserted into the ordinance in accordance with the SH-66 Overlay (SH-66 OV) District. The variance procedures for this district require that any variance to the overlay district requirements be subject to a three-quarter (¾) majority vote of all City Council members present for approval of the request, with a minimum of four (4) affirmative votes.
- 2) Fencing Requirements. The fencing requirements were inserted in accordance with the typical Planned Development District standards contained in Article X, Planned Development Regulations, of the Unified Development Code. This section states that all variances shall be subject to the Criteria for Granting Special Exceptions contained is Section 8.5 of Article II, Authority and Administrative Procedures, of the Unified Development Code. This means that the variance to the fence requirements will require a simple majority vote of all City Council members present.

In lieu of conforming to the landscaping requirements in PD-85, the applicant has submitted an alternative landscape plan showing a three (3) foot berm and increased shrub and ground cover planting. In addition, the applicant has indicated two (2) possible alternatives for the fence location and construction: (1) the fence be located within the easement without the masonry columns (*i.e.* not in conformance with PD-85), and (2) the fence be located outside of the easement with the masonry columns (*i.e.* in conformance with PD-85). The applicant's letter (contained in the attached packet) states a preference for Option 1 due to the separation of the fence from the back of the proposed homes (see attached alternative landscape plan for a depiction of the two [2] proposed fence locations).

In evaluating variance requests, the City Council is asked to review the request to establish if there is a unique or extraordinary condition that would constitute a hardship or that would prohibit an applicant from conforming to the requirements of the zoning. In this case, the applicant was not aware of the easement until after the zoning and preliminary plat were approved, and had the intent of complying with the ordinance at the time of adoption. The applicant's situation may constitute a hardship; however, variance requests are discretionary decisions for the City Council pending a recommendation from the Planning and Zoning Commission. On February 13, 2018, the Planning and Zoning Commission reviewed the applicant's request and approved a motion to recommend approval of the variances by a vote of 5-0, with Commissioners Fishman and Chodun absent. Should the City Council have any questions concerning the request the applicant and staff will be available at the February 19, 2018 City Council meeting.

From: John Delin
To: Miller, Ryan

Subject: Ladera Rockwall Hwy 66 Landscape

Date: Tuesday, February 06, 2018 1:33:09 PM

Attachments: image001.jpg

17191SUR (08-15-17).pdf 17191SUR (01-26-18).pdf

2018.02.06 SOUTH BERM SCREENING COLOR.PDF

Importance: High

Ryan,

Last week it was brought to our attention the Title Co in our purchase transaction left off the Easement for North Texas Municipal Water District. This is a 30' easement (see attached before and after surveys) which runs parallel to Hwy 66 from the property line North towards our homes. This is a major miss by the Title Abstract and is causing major issues and also conflicts with the Landscape requirements for Hwy 66.

Also Attached you will find a proposed alternate to the landscape requirement. It features removing the trees and instead berming 3-4' in height, the 30' easement along with the planting of shrubs and other "grass plants" to create what we believe will be a viable alternate. NTMWD will not allow ANY trees in their easement, however they will allow plants. Additionally you will note that the wrought iron fence we proposed with Stone Columns cannot be allowed in the easement. We believe (waiting for their approval) they will allow wrought iron fence without stone columns. So we are proposing 2 fence items. The first and best choice would be to allow the fence without columns in the easement. The 2nd and worse choice would be to move the fence to the North Easement line with Stone Columns. We believe this would be visually VERY unappealing due to the fences proximity to the homes.

Thank you for getting these on the calendars for P&Z and Council that we discussed and let me know if you need any additional information.

Best,

John Delin 817.252.4281 D 817.919.8111 C


john@integritygroups.com

IntegrityGroups.com | LaderaTexas.com 361 W Byron Nelson Blvd Ste. 104, Roanoke, TX 76262 Main Office (817) 430-3318

Integrity-Group-Logo-EMAIL
2

Confidentiality Notice:

This e-mail and any attachments may contain confidential and/or copyright protected information and is intended for the sole use of recipient and may not be used, altered, distributed or changed without expressed written permission from sender. If you are not the intended recipient, please notify the sender immediately by return e-mail, delete this e-mail and destroy any copies. Any dissemination, use, reproduction or forwarding of this information by a person other than the intended recipient is unauthorized and may be illegal. Unless otherwise stated, opinions expressed in this e-mail are those of the author and may not reflect the view or opinions of Integrity Group, LLC, or any party it is representing. This email and any attachments is covered by the Electronic Communications Privacy Act, 18 U.S.C. 2510 et seq.



F. M. 1141 1/2" RF Δ=3*42'00" L=187.59' N 85*22'41" E

LC=N 87*13'41" E, 187.56' 122.78' 1/2 (Called 80' R.O.W.) N 89°04'41" E 513.19' BETTY BOGARD TRACT 2 CALLED 16.000 ACRES INST. NO. 2008-00396742 CITY OF ROCKWALL CALLED 10.942 ACRES INST. NO. 2007-00389123 N 89°54'11" E 842.07' "DRAINAGE ESMT." 100 200 300 Feet CITY OF ROCKWALL, TEXAS JOHN CULLINS AND WIFE, JANE CULLINS SCALE: 1"=100' AND BURKS T. PAYNE, JR. "DRAINAGE ESMT." LEGAL DESCRIPTION CAUSE NO. 180-633 CITY OF ROCKWALL, TEXAS CALLED 3.989 ACRES Tract 1 INST. NO. 2009-00410863 JOHN CULLINS AND WIFE, JANE CULLINS 28.011 acres AND BURKS T. PAYNE, JR. M. B. Jones Survey, Abstract No. 122 CAUSE NO. 180-633 CALLED 3.989 ACRES City of Rockwall INST. NO. 2009-00410863 Rockwall County, Texas N 89**°**26'01" N 89**°**26'01" 65.39 BEING all that certain lot, tract or parcel of land situated in the M. B. Jones Survey, Abstract No. 122, N 89°26'01" E City of Rockwall, Rockwall County, Texas, and being a portion of a called 41.921 acre tract of land S 89°26'01" W 200.01' described as Tract 3, in deed to John H. Cullins, recorded in Instrument No. 2008-00396743, Deed Records, Rockwall County, Texas, and being more particularly described as follows: BEGINNING at a 1/2 inch rebar found at the southeast corner of said 41.921 acre tract, and being the southwest corner of a called 73.2744 acre tract of land described in deed to Mike L. People, recorded · N 84°45'18" E 차 in Volume 850, Page 15, Deed Records, Rockwall County, Texas, and being in the north line of U. S. √¹20.00° Highway 66; THENCE S 88°18'19"W, with the north line of U. S. Highway 66, a distance of 490.46 feet to a 1/2 inch N 84°45'18" E rebar set with cap stamped "G&A CONSULTANTS", being the most southeasterly corner of a called 3.989 20.00' acre tract of land being titled as "Highway 205 Bypass R.O.W." in City of Rockwall vs. John Cullins and Burks T. Payne, Jr., Cause No. 180-633, recorded in Instrument No. 2009-00410863, Deed Records, Rockwall County, Texas, also known as John King Boulevard; THENCE Northwesterly with the east line of said 3.989 acre tract and John King Boulevard, the following seven (7) calls: N 30°39'57" W, a distance of 19.43 feet to a 1/2 inch rebar set with cap stamped "G&A CONSULTANTS"; S 59°20'03" W, a distance of 21.30 feet to a 1/2 inch rebar set with cap stamped "G&A CONSULTANTS"; TRACT 1 N 89°26'01" E 200.01 28.011 Acres N 30°39'57" W, a distance of 211.63 feet to a 1/2 inch rebar set with cap stamped "G&A CONSULTANTS"; Northwesterly with a curve to the right having a radius of 1940.00 feet, a central angle of 25°25'15", MIKE L. PEOPLE and an arc length of 860.73 feet, whose chord bears N 17°57'20" W, a distance of 853.69 feet to a CALLED 73.2744 ACRES "HIGHWAY 205 BYPASS R.O.W." 1/2 inch rebar set with cap stamped "G&A CONSULTANTS"; VOL. 850, PG 15 CITY OF ROCKWALL, TEXAS N 05°14'42" W, a distance of 158.73 feet to a 1/2 inch rebar set with cap stamped "G&A JOHN CULLINS AND WIFE, JANE CONSULTANTS"; CULLINS AND BURKS T. PAYNE, JR. CAUSE NO. 180-633 CALLED 3.989 ACRES N 84°45'18" E, a distance of 20.00 feet to a 1/2 inch rebar set with cap stamped "G&A INST. NO. 2009-00410863 N 05°14'42" W, a distance of 136.88 feet to a 1/2 inch rebar set with cap stamped "G&A CONSULTANTS" in the south line of a called 10.942 acre tract of land described in deed to City of Rockwall, recorded in Instrument No. 2007-00389123, Deed Records, Rockwall County, Texas; THENCE N 89°26'01" E, with the south line of said 10.942 acre tract, a distance of 15.52 feet to a 1/2 CONSULTANTS"; inch rebar set with cap stamped "G&A CONSULTANTS", being the southeast corner thereof; THENCE N $00^{\circ}10'47''$ W, with the east line of said 10.942 acre tract, a distance of 271.63 feet to a 1/2inch rebar set with cap stamped "G&A CONSULTANTS", being the southwest corner of a 16.000 acre TRACT 2 tract of land described as Tract 2 in deed to Betty Bogard, recorded in Instrument No. 9.894 Acres 2008-00396742, Deed Records, Rockwall County, Texas; THENCE N 89°54'11" E, with the south line of said 16.000 acres, a distance of 842.07 feet to a 1/2 inch rebar set with cap stamped "G&A CONSULTANTS", being the southeast corner thereof and being in the west line of said 73.2744 acre tract; THENCE S 01°28'09" W, with the west line of said 73.2744 acre tract of land, a distance of 1555.42 feet to the POINT OF BEGINNING and containing approximately 28.011 acres of land. "DRAINAGE ESMT." CITY OF ROCKWALL, TEXAS ∆=7°34′10″ CONSULTANTS": JOHN CULLINS AND WIFE, JANE CULLINS R=586.00' AND BURKS T. PAYNE, JR. L=77.42'~ CAUSE NO. 180-633 CD=S 24°47'26" E CALLED 3.989 ACRES acres of land. INST. NO. 2009-00410863 CL=77.36'△=9'39'36" R=314.00'L=52.94'-S 59°20'03" W CD=S 25°50'09" E `21.30' CL=52.88'N 30°39'57" W S 30°39'57" E _S 28**°**49'11" √ 19.43° 32.25 ·60.93' ⊻s 88°18'19" ₩ 490.46'_ S 88°18'∜9" W 234.09' √ _S 88°18'19" W 553.89'_ TXDOT MON. BEARS N 8818' E 1.0' FROM PROPERTY CORNER TXDOT MON. BEARS S 8818' W 0.7' U.S. HWY 66 (Called 60' R.O.W.) NOTES: 1. Bearings based on Texas Coordinate System, North Central Zone (4202), NAD '83... 2. This survey was performed without the benefit of a current title policy. LEGEND = REBAR FOUND 5. Surveyor has made no investigation or independent search for easement of record, = CAPPED REBAR SET encumbrances, restrictive covenants, ownership title evidence, or any other facts that an = BUILDING LINE accurate abstract of title may disclose. = UTILITY EASEMENT = CAPPED REBAR FOUND 4. No flood zone area analysis has been performed on the subject property G&A = POINT OF BEGINNING G&A = G&A CONSULTANTS, INC. = PLAT RECORDS, DENTON COUNTY, TEXAS = REAL PROPERTY RECORDS DENTON COUNTY, TEXAS 5. All property corners are 1/2" rebar set with cap stamped "G&A CONSULTANTS", = MUTUAL ACCESS EASEMENT unless otherwise noted. = SANITARY SEWER EASEMENT = WATER LINE EASEMENT 6. All improvements are not shown.

LEGAL DESCRIPTION Tract 2 9.894 acres M. B. Jones Survey, Abstract No. 122 City of Rockwall Rockwall County, Texas

BEING all that certain lot, tract or parcel of land situated in the M. B. Jones Survey, Abstract No. 122, City of Rockwall, Rockwall County, Texas, and being a portion of a called 41.921 acre tract of land described as Tract 3, in deed to John H. Cullins, recorded in Instrument No. 2008-00396743, Deed Records, Rockwall County, Texas, and being more particularly described as follows:

BEGINNING at a 1/2 inch rebar set with cap stamped "G&A CONSULTANTS", being in the north line of U S. Highway 66, from which a 1/2 inch rebar found at the southeast corner of said 41.921 acres bears N 88°18'19" E, a distance 724.55 feet;

THENCE S 88'18'19" W, with the north line of U. S. Highway 66, a distance of 553.89 feet to a wooden right-of-way monument found at the southwest corner of said 41.921 acre tract, and being in the east line of F. M. 1141;

THENCE N 02°39'30" W, with the east line of F. M. 1141, a distance of 601.94 to a 1/2 inch rebar

THENCE N 01°20'56" W, continuing with the east line of F. M. 1141, a distance of 314.19 feet to a 1/2 inch rebar set with cap stamped "G&A CONSULTANTS", being the southwest corner of a called 1.837 acre tract of land described as Tract 1 in deed to Betty Bogard, recorded in Instrument No. 2008-00396742, Deed Records, Denton County, Texas;

THENCE N 89°26'01" E, with the south line of said 1.837 acre tract, a distance of 200.01 feet to a 1/2 inch rebar set with cap stamped "G&A CONSULTANTS", being the southeast corner thereof, and being at an inner ell corner of said 41.921 acre tract;

THENCE N 01°20'56" W, with the east line of said 1.837 acre tract, a distance of 400.02 feet to a 1/2 inch rebar set with cap stamped "G&A CONSULTANTS", being in the south line of a 10.942 acre tract of land described in deed to City of Rockwall, recorded in Instrument No. 2007-00389123, Deed Records, Rockwall County, Texas;

THENCE N 89°26'01" E, with the south line of said 10.942 acre tract, a distance of 65.39 feet to a 1/2 inch rebar set with cap stamped "G&A CONSULTANTS", being the most northwesterly corner of a called 3.989 acre tract of land being titled as "Highway 205 Bypass R.O.W." in City of Rockwall vs. John Cullins and Burks T. Payne, Jr., Cause No. 180-633, recorded in Instrument No. 2009-00410863, Deed Records, Rockwall County, Texas, also known as John King Boulevard;

THENCE Southeasterly with the west line of said 3.989 acre tract and John King Boulevard, the following

S 05°14'42" E, a distance of 119.42 feet to a 1/2 inch rebar set with cap stamped "G&A

N 84°45'18" E, a distance of 20.00 feet to a 1/2 inch rebar set with cap stamped "G&A

S 05°14'42" E, a distance of 189.30 feet to a 1/2 inch rebar set with cap stamped "G&A

Southeasterly with a curve to the left having a radius of 2060.00 feet, a central angle of 2319'48", and an arc length of 838.80 feet, whose chord bears S 16°54'36" E, a distance of 833.02 feet to a 1/2 inch rebar set with cap stamped "G&A CONSULTANTS";

Southeasterly with a curve to the right having a radius of 586.00 feet, a central angle of 07°34'10", and an arc length of 77.42 feet, whose chord bears S 24°47'26" E, a distance of 77.36 feet to a 1/2 inch rebar set with cap stamped "G&A CONSULTANTS";

Southeasterly with a curve to the left having a radius of 314.00 feet, a central angle of 09°39'36", and an arc length of 52.94 feet, whose chord bears S 25°50'09" E, a distance of 52.88 feet to a 1/2 inch rebar set with cap stamped "G&A CONSULTANTS";

S 30°39'57" E, a distance of 32.25 feet to a 1/2 inch rebar set with cap stamped "G&A

S 28°49'11" W, a distance of 32.25 feet to the POINT OF BEGINNIGN and containing approximately 9.894

PRELIMINARY DOCUMENT: THIS DOCUMENT SHALL NOT BE RECORDED FOR ANY PURPOSE AND SHALL NOT BE USED OR VIEWED OR RELIED UPON AS A FINAL SURVEY DOCUMENT. W. THAD MURLEY III, RPLS 5802 8/15/17

SURVEY PLAT 37.905 Acres

in the M. B. JONES SURVEY, ABSTRACT NO. 122 CITY OF ROCKWALL ROCKWALL COUNTY, TEXAS



111 Hillside Drive • Lewisville, TX 75057 • P: 972.436.9712 • F: 972.436.9715 144 Old Town Blvd. North, Ste 2 • Argyle, TX 76226 • P: 940.240.1012 • F: 940.240.1028 TBPE Firm No. 1798 TBPLS Firm No. 10047700

DRAWN BY: TM DATE: 07/20/17 SCALE: 1"=100' JOB. No. 17191

F. M. 1141 1/2" RF Δ=3*42'00" L=187.59' N 85*22'41" E

LC=N 87*13'41" E, 187.56' 122.78' 1/2 (Called 80' R.O.W.) 1/2" RF N 89°04'41" E 513.19' LEGAL DESCRIPTION Tract 1 28.011 acres B. Jones Survey, Abstract No. 122 BETTY BOGARD City of Rockwall Rockwall County, Texas TRACT 2 CALLED 16.000 ACRES BEING all that certain lot, tract or parcel of land situated in the M. B. Jones Survey, Abstract No. 122, City of Rockwall, Rockwall County, Texas, and being a portion of a called 41.921 acre tract of land described as Tract 3, in deed to John H. INST. NO. 2008-00396742 CITY OF ROCKWALL Cullins, recorded in Instrument No. 2008—00396743, Deed Records, Rockwall County, Texas, and being more particularly described CALLED 10.942 ACRES INST. NO. 2007-00389123 BEGINNING at a 1/2 inch rebar found at the southeast corner of said 41.921 acre tract, and being the southwest corner of a called 73.2744 acre tract of land described in deed to Mike L. People, recorded in Volume 850, Page 15, Deed Records, Rockwall County, Texas, and being in the north line of U. S. Highway 66; N 89'54'11" E 842.15' THENCE S 88°18'19"W, with the north line of U.S. Highway 66, a distance of 490.46 feet to a 1/2 inch rebar set with cap stamped "G&A CONSULTANTS", being the most southeasterly corner of a called 3.989 acre tract of land being titled as "Highway 205 Bypass R.O.W." in City of Rockwall vs. John Cullins and Burks T. Payne, Jr., Cause No. 180-633, recorded in Instrument No. 2009-00410863, Deed Records, Rockwall County, Texas, also known as John King Boulevard; "DRAINAGE ESMT." 100 300 Feet 200 CITY OF ROCKWALL, TEXAS THENCE Northwesterly with the east line of said 3.989 acre tract and John King Boulevard, the following seven (7) calls: JOHN CULLINS AND WIFE, JANE CULLINS SCALE: 1"=100 N 30°39'57" W, a distance of 19.44 feet to a 1/2 inch rebar set with cap stamped "G&A CONSULTANTS"; AND BURKS T. PAYNE, JR. "DRAINAGE ESMT." CAUSE NO. 180-633 S 59°20'03" W, a distance of 21.30 feet to a 1/2 inch rebar set with cap stamped "G&A CONSULTANTS"; CITY OF ROCKWALL, TEXAS CALLED 3.989 ACRES INST. NO. 2009-00410863 JOHN CULLINS AND WIFE, JANE CULLINS N 30°39'57" W, a distance of 211.63 feet to a 1/2 inch rebar set with cap stamped "G&A CONSULTANTS"; AND BURKS T. PAYNE, JR. CAUSE NO. 180-633 Northwesterly with a curve to the right having a radius of 1940.00 feet, a central angle of 25°25'15", and an arc CALLED 3.989 ACRES length of 860.73 feet, whose chord bears N 17*57'20" W, a distance of 853.69 feet to a 1/2 inch rebar set with INST. NO. 2009-00410863 cap stamped "G&A CONSULTANTS"; N 89°26'01" N 89**°**26'01' N 05°14'42" W, a distance of 158.73 feet to a 1/2 inch rebar set with cap stamped "G&A CONSULTANTS"; 65.39 N 84*45'18" E, a distance of 20.00 feet to a 1/2 inch rebar set with cap stamped "G&A CONSULTANTS"; N 89°26'01" S 89°26'01" W 200.01' N 05°14'42" W, a distance of 136.88 feet to a 1/2 inch rebar set with cap stamped "G&A CONSULTANTS" in the south line of a called 10.942 acre tract of land described in deed to City of Rockwall, recorded in Instrument No. 2007-00389123, Deed Records, Rockwall County, Texas; THENCE N 89°26'01" E, with the south line of said 10.942 acre tract, a distance of 15.52 feet to a 1/2 inch rebar set with cap N 84°45'18" E 🕏 🕻 stamped "G&A CONSULTANTS", being the southeast corner thereof; 1 20.00° THENCE N 00°10'47" W, with the east line of said 10.942 acre tract, a distance of 271.63 feet to a 1/2 inch rebar set with cap stamped "G&A CONSULTANTS", being the southwest corner of a 16.000 acre tract of land described as Tract 2 in deed to Betty Bogard, recorded in Instrument No. 2008-00396742, Deed Records, Rockwall County, Texas; N 84°45'18" E THENCE N 89°54'11" E, with the south line of said 16.000 acres, a distance of 842.15 feet to a 1/2 inch rebar set with cap 20.00' stamped "G&A CONSULTANTS", being the southeast corner thereof and being in the west line of said 73.2744 acre tract; THENCE S 01°28'09" E, with the west line of said 73.2744 acre tract of land, a distance of 1555.42 feet to the POINT OF BEGINNING and containing approximately 28.011 acres of land. 9.894 acres B. Jones Survey, Abstract No. 122 City of Rockwall Rockwall County, Texas BEING all that certain lot, tract or parcel of land situated in the M. B. Jones Survey, Abstract No. 122, City of Rockwall, Rockwall County, Texas, and being a portion of a called 41.921 acre tract of land described as Tract 3, in deed to John H. Cullins, recorded in Instrument No. 2008—00396743, Deed Records, Rockwall County, Texas, and being more particularly described TRACT 1 N 89°26'01" E 200.01 BEGINNING at a 1/2 inch rebar set with cap stamped "G&A CONSULTANTS", being in the north line of U. S. Highway 66, from 28.011 Acres which a 1/2 inch rebar found at the southeast corner of said 41.921 acres bears N 8818'19" E, a distance 724.55 feet; THENCE S 88°18'19" W, with the north line of U.S. Highway 66, a distance of 553.89 feet to a wooden right-of-way monument found at the southwest corner of said 41.921 acre tract, and being in the east line of F. M. 1141; MIKE L. PEOPLE THENCE N 02°39'30" W, with the east line of F. M. 1141, a distance of 601.94 to a 1/2 inch rebar found; CALLED 73.2744 ACRES "HIGHWAY 205 BYPASS R.O.W." VOL. 850, PG 15 THENCE N 01°20'56" W, continuing with the east line of F. M. 1141, a distance of 314.19 feet to a 1/2 inch rebar set with cap CITY OF ROCKWALL, TEXAS stamped "G&A CONSULTANTS", being the southwest corner of a called 1.837 acre tract of land described as Tract 1 in deed to Betty Bogard, recorded in Instrument No. 2008-00396742, Deed Records, Denton County. Texas: JOHN CULLINS AND WIFE, JANE THENCE N 89°26'01" E, with the south line of said 1.837 acre tract, a distance of 200.01 feet to a 1/2 inch rebar set with cap CULLINS AND BURKS T. PAYNE, JR. stamped "G&A CONSULTANTS", being the southeast corner thereof, and being at an inner ell corner of said 41.921 acre tract; CAUSE NO. 180-633 CALLED 3.989 ACRES THENCE N 01°20'56" W, with the east line of said 1.837 acre tract, a distance of 400.02 feet to a 1/2 inch rebar set with cap INST. NO. 2009-00410863 stamped "G&A CONSULTANTS", being in the south line of a 10.942 acre tract of land described in deed to City of Rockwall recorded in Instrument No. 2007—00389123, Deed Records, Rockwall County, Texas; THENCE N 89°26'01" E, with the south line of said 10.942 acre tract, a distance of 65.39 feet to a 1/2 inch rebar set with cap stamped "G&A CONSULTANTS", being the most northwesterly corner of a called 3.989 acre tract of land being titled as "Highway 205 Bypass R.O.W." in City of Rockwall vs. John Cullins and Burks T. Payne, Jr., Cause No. 180-633, recorded in Instrument No. 2009-00410863, Deed Records, Rockwall County, Texas, also known as John King Boulevard; THENCE Southeasterly with the west line of said 3.989 acre tract and John King Boulevard, the following eight (8) calls: S 05°14'42" E, a distance of 119.42 feet to a 1/2 inch rebar set with cap stamped "G&A CONSULTANTS"; N 84°45'18" E, a distance of 20.00 feet to a 1/2 inch rebar set with cap stamped "G&A CONSULTANTS"; TRACT 2 S 05°14'42" E, a distance of 189.30 feet to a 1/2 inch rebar set with cap stamped "G&A CONSULTANTS"; 9.894 Acres Southeasterly with a curve to the left having a radius of 2060.00 feet, a central angle of 2319'48", and an arc TEXAS POWER & length of 838.80 feet, whose chord bears S 16°54'36" E, a distance of 833.02 feet to a 1/2 inch rebar set with LIGHT ESMT. VOL. 56, PG. 340 cap stamped "G&A CONSULTANTS"; Southeasterly with a curve to the right having a radius of 586.00 feet, a central angle of 07°34'10", and an arc length of 77.42 feet, whose chord bears S 24°47'26" E, a distance of 77.36 feet to a 1/2 inch rebar set with cap stamped "G&A CONSULTANTS"; Southeasterly with a curve to the left having a radius of 314.00 feet, a central angle of 09°39'36", and an arc ONCOR ELECTRIC
DELIVERY ESMT.
VOL. 3522, PG. 321 length of 52.94 feet, whose chord bears S 25°50'09" E, a distance of 52.88 feet to a 1/2 inch rebar set with cap stamped "G&A CONSULTANTS"; S 30°39'57" E, a distance of 32.25 feet to a 1/2 inch rebar set with cap stamped "G&A CONSULTANTS"; "DRAINAGE ESMT." S 28°49'11" W, a distance of 60.93 feet to the POINT OF BEGINNIGN and containing approximately 9.894 acres of CITY OF ROCKWALL, TEXAS ∆=7°34′10″ JOHN CULLINS AND WIFE, JANE CULLINS R=586.00' AND BURKS T. PAYNE, JR. L=77.42'~ CAUSE NO.1180-633 CD=S 24°47'26" E CALLED 3.989 ACRES INST. NO. 2009-00410863 CL=77.36'∆=9°39'36" R=314.00'30' NORTH TEXAS MUNICIPAL
— WATER DISTRICT OF TEXAS ESMT. PRELIMINARY DOCUMENT: L=52.94'-THIS DOCUMENT SHALL NOT BE RECORDED FOR ANY PURPOSE AND SHALL VOL. 56, PG. 349 S 59°20'03" W CD=S 25°50'09" E TEXAS POWER & NOT BE USED OR VIEWED OR RELIED UPON AS A FINAL SURVEY DOCUMENT. LIGHT ESMT. VOL. 44, PG. 89 GNAL 7, 21.30' CL=52.88' TEXAS POWER & ⁶_`__N 30°39′57″ W.__ S 30°39'57" E_ **/**S 28'49'11" W. THAD MURLEY III, RPLS 5802 1/26/18 32.25**'**-1/2" R 30' NORTH TEXAS MUNICIPAL
WATER DISTRICT OF TEXAS ESMT.
VOL. 56. PG/ 351. 60.93 _S 88°18'19" W 490.46'_ WOODEN ROW S 881819" W 234.09" VINLET **SURVEY PLAT** HEADWALL Vx x x S 88'18'19" W 553.89' TXDOT MON. BEARS S 8818' W 0.7' U.S. HWY 66 FROM PROPERTY CORNER 37.905 Acres (Called 60' R.O.W.) in the M. B. JONES SURVEY, ABSTRACT NO. 122 NOTES: CITY OF ROCKWALL 1. Bearings based on Texas Coordinate System, North Central Zone (4202), NAD '83... ROCKWALL COUNTY, TEXAS This survey was prepared in connection with the real estate transaction related to LEGEND Republic Title, G.F. No, 1002-225611-RTT, and G.F. No. 1002-225512-RTT effective October 25, 2017. Any other use thereof is prohibited. SITE PLANNING CIVIL ENGINEERING PLATTING = REBAR FOUND = CAPPED REBAR SET CONSULTANTS, LLC 3. Surveyor has made no investigation or independent search for easement of record, = BUILDING LINE = UTILITY EASEMENT encumbrances, restrictive covenants, ownership title evidence, or any other facts that an = CAPPED REBAR FOUND accurate abstract of title may disclose. LAND SURVEYING LANDSCAPE ARCHITECTURE = POINT OF BEGINNING G&A = G&A CONSULTANTS, INC. 4. No flood zone area analysis has been performed on the subject property G&A = PLAT RECORDS, DENTON COUNTY, TEXAS 111 Hillside Drive • Lewisville, TX 75057 • P: 972.436.9712 • F: 972.436.9715 = REAL PROPERTY RECORDS DENTON COUNTY, TEXAS 144 Old Town Blvd. North, Ste 2 • Argyle, TX 76226 • P: 940.240.1012 • F: 940.240.1028 = MUTUAL ACCESS EASEMENT TBPE Firm No. 1798 TBPLS Firm No. 10047700 5. All property corners are 1/2" rebar set with cap stamped "G&A CONSULTANTS",

= SANITARY SEWER EASEMENT

= WATER LINE EASEMENT

unless otherwise noted.

6. All improvements are not shown.

DRAWN BY: TM DATE: 07/20/17 SCALE: 1"=100' JOB. No. 17191

Revisions:


01/26/18 - ADD ESMT

EXHIBIT NCEPT F 0

THIS DOCUMENT IS FOR INTERIM REVIEW AND IS NOT INTENDED FOR CONSTRUCTION, BIDDING, OR PERMIT PURPOSES. G&A CONSULTANTS, F-1798 ROBERT JOHN DOLLAK, JR., P.E. #86898 DATE 9/20/2017

17191





TYPICAL STREET SECTION (NTS)


*PARKING ALLOWED ON ONE

SIDE OF STREET ONLY, OPPOSITE SIDE OF SIDEWALK

= PIPELINE EASEMENT

= DRAINAGE & DETENTION EASEMENT

= EROSION HAZADROUS SETBACK





200

300 Feet



SCALE: 1"=100'

Recommended for Preliminary Approval

Chairman, Planning & Zoning Commission

Approved for preparation of Final Plat

Mayor, City of Rockwall, Texas

SURVEYOR'S STATEMENT

I, W. Thad Murley III, a Registered Professional Land Surveyor in the State of Texas, have prepared this plat of the above property from an actual survey on the ground, and this plat represents that survey made by me or under my supervision.

PRELIMINARY DOCUMENT:
THIS DOCUMENT SHALL NOT BE RECORDED FOR ANY PURPOSE AND SHALL NOT BE
USED OR VIEWED OR RELIED UPON AS A FINAL SURVEY DOCUMENT.
W. THAD MURLEY III, RPLS 5802 1/3/18

W. Thad Murley III Texas Registration No. 5802

PRELIMINARY PLAT
Lot 1, Block A
LADERA ROCKWALL
28.011 Acres
Zoned: PD-85

M. JONES SURVEY, ABSTRACT NO. 122
CITY OF ROCKWALL
ROCKWALL COUNTY, TEXAS

in the



SITE PLANNING CIVIL ENGINEERING PLATTING CONSULTANTS, LLC LAND SURVEYING LANDSCAPE ARCHITECTURE

111 Hillside Drive • Lewisville, TX 75057 • P: 972.436.9712 • F: 972.436.9715

144 Old Town Blvd. North, Ste 2 • Argyle, TX 76226 • P: 940.240.1012 • F: 940.240.1028


TBPE Firm No. 1798

TBPLS Firm No. 10047700

DRAWN BY: CC DATE: 12/14/2017 SCALE: 1"=100' JOB. No. 17191

OWNER/DEVELOPER
RW LADERA, LLC.
361 W. BYRON NELSON
BLVD. STE. 104
ROANOKE, TX 76262
Ph. 817.430.3318
Contact: John Delin

Case No. P2017-068



F. M. 1141 1/2" RF Δ=3*42'00" L=187.59' N 85*22'41" E

LC=N 87*13'41" E, 187.56' 122.78' 1/2 (Called 80' R.O.W.) N 89°04'41" E 513.19' BETTY BOGARD TRACT 2 CALLED 16.000 ACRES INST. NO. 2008-00396742 CITY OF ROCKWALL CALLED 10.942 ACRES INST. NO. 2007-00389123 N 89°54'11" E 842.07' "DRAINAGE ESMT." 100 200 300 Feet CITY OF ROCKWALL, TEXAS JOHN CULLINS AND WIFE, JANE CULLINS SCALE: 1"=100' AND BURKS T. PAYNE, JR. "DRAINAGE ESMT." LEGAL DESCRIPTION CAUSE NO. 180-633 CITY OF ROCKWALL, TEXAS CALLED 3.989 ACRES Tract 1 INST. NO. 2009-00410863 JOHN CULLINS AND WIFE, JANE CULLINS 28.011 acres AND BURKS T. PAYNE, JR. M. B. Jones Survey, Abstract No. 122 CAUSE NO. 180-633 CALLED 3.989 ACRES City of Rockwall INST. NO. 2009-00410863 Rockwall County, Texas N 89**°**26'01" N 89**°**26'01" 65.39 BEING all that certain lot, tract or parcel of land situated in the M. B. Jones Survey, Abstract No. 122, N 89°26'01" E City of Rockwall, Rockwall County, Texas, and being a portion of a called 41.921 acre tract of land S 89°26'01" W 200.01' described as Tract 3, in deed to John H. Cullins, recorded in Instrument No. 2008-00396743, Deed Records, Rockwall County, Texas, and being more particularly described as follows: BEGINNING at a 1/2 inch rebar found at the southeast corner of said 41.921 acre tract, and being the southwest corner of a called 73.2744 acre tract of land described in deed to Mike L. People, recorded · N 84°45'18" E 차 in Volume 850, Page 15, Deed Records, Rockwall County, Texas, and being in the north line of U. S. √¹20.00° Highway 66; THENCE S 88°18'19"W, with the north line of U. S. Highway 66, a distance of 490.46 feet to a 1/2 inch N 84°45'18" E rebar set with cap stamped "G&A CONSULTANTS", being the most southeasterly corner of a called 3.989 20.00' acre tract of land being titled as "Highway 205 Bypass R.O.W." in City of Rockwall vs. John Cullins and Burks T. Payne, Jr., Cause No. 180-633, recorded in Instrument No. 2009-00410863, Deed Records, Rockwall County, Texas, also known as John King Boulevard; THENCE Northwesterly with the east line of said 3.989 acre tract and John King Boulevard, the following seven (7) calls: N 30°39'57" W, a distance of 19.43 feet to a 1/2 inch rebar set with cap stamped "G&A CONSULTANTS"; S 59°20'03" W, a distance of 21.30 feet to a 1/2 inch rebar set with cap stamped "G&A CONSULTANTS"; TRACT 1 N 89°26'01" E 200.01 28.011 Acres N 30°39'57" W, a distance of 211.63 feet to a 1/2 inch rebar set with cap stamped "G&A CONSULTANTS"; Northwesterly with a curve to the right having a radius of 1940.00 feet, a central angle of 25°25'15", MIKE L. PEOPLE and an arc length of 860.73 feet, whose chord bears N 17°57'20" W, a distance of 853.69 feet to a CALLED 73.2744 ACRES "HIGHWAY 205 BYPASS R.O.W." 1/2 inch rebar set with cap stamped "G&A CONSULTANTS"; VOL. 850, PG 15 CITY OF ROCKWALL, TEXAS N 05°14'42" W, a distance of 158.73 feet to a 1/2 inch rebar set with cap stamped "G&A JOHN CULLINS AND WIFE, JANE CONSULTANTS"; CULLINS AND BURKS T. PAYNE, JR. CAUSE NO. 180-633 CALLED 3.989 ACRES N 84°45'18" E, a distance of 20.00 feet to a 1/2 inch rebar set with cap stamped "G&A INST. NO. 2009-00410863 N 05°14'42" W, a distance of 136.88 feet to a 1/2 inch rebar set with cap stamped "G&A CONSULTANTS" in the south line of a called 10.942 acre tract of land described in deed to City of Rockwall, recorded in Instrument No. 2007-00389123, Deed Records, Rockwall County, Texas; THENCE N 89°26'01" E, with the south line of said 10.942 acre tract, a distance of 15.52 feet to a 1/2 CONSULTANTS"; inch rebar set with cap stamped "G&A CONSULTANTS", being the southeast corner thereof; THENCE N $00^{\circ}10'47''$ W, with the east line of said 10.942 acre tract, a distance of 271.63 feet to a 1/2inch rebar set with cap stamped "G&A CONSULTANTS", being the southwest corner of a 16.000 acre TRACT 2 tract of land described as Tract 2 in deed to Betty Bogard, recorded in Instrument No. 9.894 Acres 2008-00396742, Deed Records, Rockwall County, Texas; THENCE N 89°54'11" E, with the south line of said 16.000 acres, a distance of 842.07 feet to a 1/2 inch rebar set with cap stamped "G&A CONSULTANTS", being the southeast corner thereof and being in the west line of said 73.2744 acre tract; THENCE S 01°28'09" W, with the west line of said 73.2744 acre tract of land, a distance of 1555.42 feet to the POINT OF BEGINNING and containing approximately 28.011 acres of land. "DRAINAGE ESMT." CITY OF ROCKWALL, TEXAS ∆=7°34′10″ CONSULTANTS": JOHN CULLINS AND WIFE, JANE CULLINS R=586.00' AND BURKS T. PAYNE, JR. L=77.42'~ CAUSE NO. 180-633 CD=S 24°47'26" E CALLED 3.989 ACRES acres of land. INST. NO. 2009-00410863 CL=77.36'△=9'39'36" R=314.00'L=52.94'-S 59°20'03" W CD=S 25°50'09" E `21.30' CL=52.88'N 30°39'57" W S 30°39'57" E _S 28**°**49'11" √ 19.43° 32.25 ·60.93' ⊻s 88°18'19" ₩ 490.46'_ S 88°18'∜9" W 234.09' √ _S 88°18'19" W 553.89'_ TXDOT MON. BEARS N 8818' E 1.0' FROM PROPERTY CORNER TXDOT MON. BEARS S 8818' W 0.7' U.S. HWY 66 (Called 60' R.O.W.) NOTES: 1. Bearings based on Texas Coordinate System, North Central Zone (4202), NAD '83... 2. This survey was performed without the benefit of a current title policy. LEGEND = REBAR FOUND 5. Surveyor has made no investigation or independent search for easement of record, = CAPPED REBAR SET encumbrances, restrictive covenants, ownership title evidence, or any other facts that an = BUILDING LINE accurate abstract of title may disclose. = UTILITY EASEMENT = CAPPED REBAR FOUND 4. No flood zone area analysis has been performed on the subject property G&A = POINT OF BEGINNING G&A = G&A CONSULTANTS, INC. = PLAT RECORDS, DENTON COUNTY, TEXAS = REAL PROPERTY RECORDS DENTON COUNTY, TEXAS 5. All property corners are 1/2" rebar set with cap stamped "G&A CONSULTANTS", = MUTUAL ACCESS EASEMENT unless otherwise noted. = SANITARY SEWER EASEMENT = WATER LINE EASEMENT 6. All improvements are not shown.

LEGAL DESCRIPTION Tract 2 9.894 acres M. B. Jones Survey, Abstract No. 122 City of Rockwall Rockwall County, Texas

BEING all that certain lot, tract or parcel of land situated in the M. B. Jones Survey, Abstract No. 122, City of Rockwall, Rockwall County, Texas, and being a portion of a called 41.921 acre tract of land described as Tract 3, in deed to John H. Cullins, recorded in Instrument No. 2008-00396743, Deed Records, Rockwall County, Texas, and being more particularly described as follows:

BEGINNING at a 1/2 inch rebar set with cap stamped "G&A CONSULTANTS", being in the north line of U S. Highway 66, from which a 1/2 inch rebar found at the southeast corner of said 41.921 acres bears N 88°18'19" E, a distance 724.55 feet;

THENCE S 88'18'19" W, with the north line of U. S. Highway 66, a distance of 553.89 feet to a wooden right-of-way monument found at the southwest corner of said 41.921 acre tract, and being in the east line of F. M. 1141;

THENCE N 02°39'30" W, with the east line of F. M. 1141, a distance of 601.94 to a 1/2 inch rebar

THENCE N 01°20'56" W, continuing with the east line of F. M. 1141, a distance of 314.19 feet to a 1/2 inch rebar set with cap stamped "G&A CONSULTANTS", being the southwest corner of a called 1.837 acre tract of land described as Tract 1 in deed to Betty Bogard, recorded in Instrument No. 2008-00396742, Deed Records, Denton County, Texas;

THENCE N 89°26'01" E, with the south line of said 1.837 acre tract, a distance of 200.01 feet to a 1/2 inch rebar set with cap stamped "G&A CONSULTANTS", being the southeast corner thereof, and being at an inner ell corner of said 41.921 acre tract;

THENCE N 01°20'56" W, with the east line of said 1.837 acre tract, a distance of 400.02 feet to a 1/2 inch rebar set with cap stamped "G&A CONSULTANTS", being in the south line of a 10.942 acre tract of land described in deed to City of Rockwall, recorded in Instrument No. 2007-00389123, Deed Records, Rockwall County, Texas;

THENCE N 89°26'01" E, with the south line of said 10.942 acre tract, a distance of 65.39 feet to a 1/2 inch rebar set with cap stamped "G&A CONSULTANTS", being the most northwesterly corner of a called 3.989 acre tract of land being titled as "Highway 205 Bypass R.O.W." in City of Rockwall vs. John Cullins and Burks T. Payne, Jr., Cause No. 180-633, recorded in Instrument No. 2009-00410863, Deed Records, Rockwall County, Texas, also known as John King Boulevard;

THENCE Southeasterly with the west line of said 3.989 acre tract and John King Boulevard, the following

S 05°14'42" E, a distance of 119.42 feet to a 1/2 inch rebar set with cap stamped "G&A

N 84°45'18" E, a distance of 20.00 feet to a 1/2 inch rebar set with cap stamped "G&A

S 05°14'42" E, a distance of 189.30 feet to a 1/2 inch rebar set with cap stamped "G&A

Southeasterly with a curve to the left having a radius of 2060.00 feet, a central angle of 2319'48", and an arc length of 838.80 feet, whose chord bears S 16°54'36" E, a distance of 833.02 feet to a 1/2 inch rebar set with cap stamped "G&A CONSULTANTS";

Southeasterly with a curve to the right having a radius of 586.00 feet, a central angle of 07°34'10", and an arc length of 77.42 feet, whose chord bears S 24°47'26" E, a distance of 77.36 feet to a 1/2 inch rebar set with cap stamped "G&A CONSULTANTS";

Southeasterly with a curve to the left having a radius of 314.00 feet, a central angle of 09°39'36", and an arc length of 52.94 feet, whose chord bears S 25°50'09" E, a distance of 52.88 feet to a 1/2 inch rebar set with cap stamped "G&A CONSULTANTS";

S 30°39'57" E, a distance of 32.25 feet to a 1/2 inch rebar set with cap stamped "G&A

S 28°49'11" W, a distance of 32.25 feet to the POINT OF BEGINNIGN and containing approximately 9.894

PRELIMINARY DOCUMENT: THIS DOCUMENT SHALL NOT BE RECORDED FOR ANY PURPOSE AND SHALL NOT BE USED OR VIEWED OR RELIED UPON AS A FINAL SURVEY DOCUMENT. W. THAD MURLEY III, RPLS 5802 8/15/17

SURVEY PLAT 37.905 Acres

in the M. B. JONES SURVEY, ABSTRACT NO. 122 CITY OF ROCKWALL ROCKWALL COUNTY, TEXAS



111 Hillside Drive • Lewisville, TX 75057 • P: 972.436.9712 • F: 972.436.9715 144 Old Town Blvd. North, Ste 2 • Argyle, TX 76226 • P: 940.240.1012 • F: 940.240.1028 TBPE Firm No. 1798 TBPLS Firm No. 10047700

DRAWN BY: TM DATE: 07/20/17 SCALE: 1"=100' JOB. No. 17191

F. M. 1141 1/2" RF Δ=3*42'00" L=187.59' N 85*22'41" E

LC=N 87*13'41" E, 187.56' 122.78' 1/2 (Called 80' R.O.W.) 1/2" RF N 89°04'41" E 513.19' LEGAL DESCRIPTION Tract 1 28.011 acres B. Jones Survey, Abstract No. 122 BETTY BOGARD City of Rockwall Rockwall County, Texas TRACT 2 CALLED 16.000 ACRES BEING all that certain lot, tract or parcel of land situated in the M. B. Jones Survey, Abstract No. 122, City of Rockwall, Rockwall County, Texas, and being a portion of a called 41.921 acre tract of land described as Tract 3, in deed to John H. INST. NO. 2008-00396742 CITY OF ROCKWALL Cullins, recorded in Instrument No. 2008—00396743, Deed Records, Rockwall County, Texas, and being more particularly described CALLED 10.942 ACRES INST. NO. 2007-00389123 BEGINNING at a 1/2 inch rebar found at the southeast corner of said 41.921 acre tract, and being the southwest corner of a called 73.2744 acre tract of land described in deed to Mike L. People, recorded in Volume 850, Page 15, Deed Records, Rockwall County, Texas, and being in the north line of U. S. Highway 66; N 89'54'11" E 842.15' THENCE S 88°18'19"W, with the north line of U.S. Highway 66, a distance of 490.46 feet to a 1/2 inch rebar set with cap stamped "G&A CONSULTANTS", being the most southeasterly corner of a called 3.989 acre tract of land being titled as "Highway 205 Bypass R.O.W." in City of Rockwall vs. John Cullins and Burks T. Payne, Jr., Cause No. 180-633, recorded in Instrument No. 2009-00410863, Deed Records, Rockwall County, Texas, also known as John King Boulevard; "DRAINAGE ESMT." 100 300 Feet 200 CITY OF ROCKWALL, TEXAS THENCE Northwesterly with the east line of said 3.989 acre tract and John King Boulevard, the following seven (7) calls: JOHN CULLINS AND WIFE, JANE CULLINS SCALE: 1"=100 N 30°39'57" W, a distance of 19.44 feet to a 1/2 inch rebar set with cap stamped "G&A CONSULTANTS"; AND BURKS T. PAYNE, JR. "DRAINAGE ESMT." CAUSE NO. 180-633 S 59°20'03" W, a distance of 21.30 feet to a 1/2 inch rebar set with cap stamped "G&A CONSULTANTS"; CITY OF ROCKWALL, TEXAS CALLED 3.989 ACRES INST. NO. 2009-00410863 JOHN CULLINS AND WIFE, JANE CULLINS N 30°39'57" W, a distance of 211.63 feet to a 1/2 inch rebar set with cap stamped "G&A CONSULTANTS"; AND BURKS T. PAYNE, JR. CAUSE NO. 180-633 Northwesterly with a curve to the right having a radius of 1940.00 feet, a central angle of 25°25'15", and an arc CALLED 3.989 ACRES length of 860.73 feet, whose chord bears N 17*57'20" W, a distance of 853.69 feet to a 1/2 inch rebar set with INST. NO. 2009-00410863 cap stamped "G&A CONSULTANTS"; N 89°26'01" N 89**°**26'01' N 05°14'42" W, a distance of 158.73 feet to a 1/2 inch rebar set with cap stamped "G&A CONSULTANTS"; 65.39 N 84*45'18" E, a distance of 20.00 feet to a 1/2 inch rebar set with cap stamped "G&A CONSULTANTS"; N 89°26'01" S 89°26'01" W 200.01' N 05°14'42" W, a distance of 136.88 feet to a 1/2 inch rebar set with cap stamped "G&A CONSULTANTS" in the south line of a called 10.942 acre tract of land described in deed to City of Rockwall, recorded in Instrument No. 2007-00389123, Deed Records, Rockwall County, Texas; THENCE N 89°26'01" E, with the south line of said 10.942 acre tract, a distance of 15.52 feet to a 1/2 inch rebar set with cap N 84°45'18" E 🕏 🕻 stamped "G&A CONSULTANTS", being the southeast corner thereof; 1 20.00° THENCE N 00°10'47" W, with the east line of said 10.942 acre tract, a distance of 271.63 feet to a 1/2 inch rebar set with cap stamped "G&A CONSULTANTS", being the southwest corner of a 16.000 acre tract of land described as Tract 2 in deed to Betty Bogard, recorded in Instrument No. 2008-00396742, Deed Records, Rockwall County, Texas; N 84°45'18" E THENCE N 89°54'11" E, with the south line of said 16.000 acres, a distance of 842.15 feet to a 1/2 inch rebar set with cap 20.00' stamped "G&A CONSULTANTS", being the southeast corner thereof and being in the west line of said 73.2744 acre tract; THENCE S 01°28'09" E, with the west line of said 73.2744 acre tract of land, a distance of 1555.42 feet to the POINT OF BEGINNING and containing approximately 28.011 acres of land. 9.894 acres B. Jones Survey, Abstract No. 122 City of Rockwall Rockwall County, Texas BEING all that certain lot, tract or parcel of land situated in the M. B. Jones Survey, Abstract No. 122, City of Rockwall, Rockwall County, Texas, and being a portion of a called 41.921 acre tract of land described as Tract 3, in deed to John H. Cullins, recorded in Instrument No. 2008—00396743, Deed Records, Rockwall County, Texas, and being more particularly described TRACT 1 N 89°26'01" E 200.01 BEGINNING at a 1/2 inch rebar set with cap stamped "G&A CONSULTANTS", being in the north line of U. S. Highway 66, from 28.011 Acres which a 1/2 inch rebar found at the southeast corner of said 41.921 acres bears N 8818'19" E, a distance 724.55 feet; THENCE S 88°18'19" W, with the north line of U.S. Highway 66, a distance of 553.89 feet to a wooden right-of-way monument found at the southwest corner of said 41.921 acre tract, and being in the east line of F. M. 1141; MIKE L. PEOPLE THENCE N 02°39'30" W, with the east line of F. M. 1141, a distance of 601.94 to a 1/2 inch rebar found; CALLED 73.2744 ACRES "HIGHWAY 205 BYPASS R.O.W." VOL. 850, PG 15 THENCE N 01°20'56" W, continuing with the east line of F. M. 1141, a distance of 314.19 feet to a 1/2 inch rebar set with cap CITY OF ROCKWALL, TEXAS stamped "G&A CONSULTANTS", being the southwest corner of a called 1.837 acre tract of land described as Tract 1 in deed to Betty Bogard, recorded in Instrument No. 2008-00396742, Deed Records, Denton County. Texas: JOHN CULLINS AND WIFE, JANE THENCE N 89°26'01" E, with the south line of said 1.837 acre tract, a distance of 200.01 feet to a 1/2 inch rebar set with cap CULLINS AND BURKS T. PAYNE, JR. stamped "G&A CONSULTANTS", being the southeast corner thereof, and being at an inner ell corner of said 41.921 acre tract; CAUSE NO. 180-633 CALLED 3.989 ACRES THENCE N 01°20'56" W, with the east line of said 1.837 acre tract, a distance of 400.02 feet to a 1/2 inch rebar set with cap INST. NO. 2009-00410863 stamped "G&A CONSULTANTS", being in the south line of a 10.942 acre tract of land described in deed to City of Rockwall recorded in Instrument No. 2007—00389123, Deed Records, Rockwall County, Texas; THENCE N 89°26'01" E, with the south line of said 10.942 acre tract, a distance of 65.39 feet to a 1/2 inch rebar set with cap stamped "G&A CONSULTANTS", being the most northwesterly corner of a called 3.989 acre tract of land being titled as "Highway 205 Bypass R.O.W." in City of Rockwall vs. John Cullins and Burks T. Payne, Jr., Cause No. 180-633, recorded in Instrument No. 2009-00410863, Deed Records, Rockwall County, Texas, also known as John King Boulevard; THENCE Southeasterly with the west line of said 3.989 acre tract and John King Boulevard, the following eight (8) calls: S 05°14'42" E, a distance of 119.42 feet to a 1/2 inch rebar set with cap stamped "G&A CONSULTANTS"; N 84°45'18" E, a distance of 20.00 feet to a 1/2 inch rebar set with cap stamped "G&A CONSULTANTS"; TRACT 2 S 05°14'42" E, a distance of 189.30 feet to a 1/2 inch rebar set with cap stamped "G&A CONSULTANTS"; 9.894 Acres Southeasterly with a curve to the left having a radius of 2060.00 feet, a central angle of 2319'48", and an arc TEXAS POWER & length of 838.80 feet, whose chord bears S 16°54'36" E, a distance of 833.02 feet to a 1/2 inch rebar set with LIGHT ESMT. VOL. 56, PG. 340 cap stamped "G&A CONSULTANTS"; Southeasterly with a curve to the right having a radius of 586.00 feet, a central angle of 07°34'10", and an arc length of 77.42 feet, whose chord bears S 24°47'26" E, a distance of 77.36 feet to a 1/2 inch rebar set with cap stamped "G&A CONSULTANTS"; Southeasterly with a curve to the left having a radius of 314.00 feet, a central angle of 09°39'36", and an arc ONCOR ELECTRIC
DELIVERY ESMT.
VOL. 3522, PG. 321 length of 52.94 feet, whose chord bears S 25°50'09" E, a distance of 52.88 feet to a 1/2 inch rebar set with cap stamped "G&A CONSULTANTS"; S 30°39'57" E, a distance of 32.25 feet to a 1/2 inch rebar set with cap stamped "G&A CONSULTANTS"; "DRAINAGE ESMT." S 28°49'11" W, a distance of 60.93 feet to the POINT OF BEGINNIGN and containing approximately 9.894 acres of CITY OF ROCKWALL, TEXAS ∆=7°34′10″ JOHN CULLINS AND WIFE, JANE CULLINS R=586.00' AND BURKS T. PAYNE, JR. L=77.42'~ CAUSE NO.1180-633 CD=S 24°47'26" E CALLED 3.989 ACRES INST. NO. 2009-00410863 CL=77.36'∆=9°39'36" R=314.00'30' NORTH TEXAS MUNICIPAL
— WATER DISTRICT OF TEXAS ESMT. PRELIMINARY DOCUMENT: L=52.94'-THIS DOCUMENT SHALL NOT BE RECORDED FOR ANY PURPOSE AND SHALL VOL. 56, PG. 349 S 59°20'03" W CD=S 25°50'09" E TEXAS POWER & NOT BE USED OR VIEWED OR RELIED UPON AS A FINAL SURVEY DOCUMENT. LIGHT ESMT. VOL. 44, PG. 89 GNAL 7, 21.30' CL=52.88' TEXAS POWER & ⁶_`__N 30°39′57″ W.__ S 30°39'57" E_ **/**S 28'49'11" W. THAD MURLEY III, RPLS 5802 1/26/18 32.25**'**-1/2" R 30' NORTH TEXAS MUNICIPAL
WATER DISTRICT OF TEXAS ESMT.
VOL. 56. PG/ 351. 60.93 _S 88°18'19" W 490.46'_ WOODEN ROW S 881819" W 234.09" VINLET **SURVEY PLAT** HEADWALL Vx x x S 88'18'19" W 553.89' TXDOT MON. BEARS S 8818' W 0.7' U.S. HWY 66 FROM PROPERTY CORNER 37.905 Acres (Called 60' R.O.W.) in the M. B. JONES SURVEY, ABSTRACT NO. 122 NOTES: CITY OF ROCKWALL 1. Bearings based on Texas Coordinate System, North Central Zone (4202), NAD '83... ROCKWALL COUNTY, TEXAS This survey was prepared in connection with the real estate transaction related to LEGEND Republic Title, G.F. No, 1002-225611-RTT, and G.F. No. 1002-225512-RTT effective October 25, 2017. Any other use thereof is prohibited. SITE PLANNING CIVIL ENGINEERING PLATTING = REBAR FOUND = CAPPED REBAR SET CONSULTANTS, LLC 3. Surveyor has made no investigation or independent search for easement of record, = BUILDING LINE = UTILITY EASEMENT encumbrances, restrictive covenants, ownership title evidence, or any other facts that an = CAPPED REBAR FOUND accurate abstract of title may disclose. LAND SURVEYING LANDSCAPE ARCHITECTURE = POINT OF BEGINNING G&A = G&A CONSULTANTS, INC. 4. No flood zone area analysis has been performed on the subject property G&A = PLAT RECORDS, DENTON COUNTY, TEXAS 111 Hillside Drive • Lewisville, TX 75057 • P: 972.436.9712 • F: 972.436.9715 = REAL PROPERTY RECORDS DENTON COUNTY, TEXAS 144 Old Town Blvd. North, Ste 2 • Argyle, TX 76226 • P: 940.240.1012 • F: 940.240.1028 = MUTUAL ACCESS EASEMENT TBPE Firm No. 1798 TBPLS Firm No. 10047700 5. All property corners are 1/2" rebar set with cap stamped "G&A CONSULTANTS",

= SANITARY SEWER EASEMENT

= WATER LINE EASEMENT

unless otherwise noted.

6. All improvements are not shown.

DRAWN BY: TM DATE: 07/20/17 SCALE: 1"=100' JOB. No. 17191

Revisions:


01/26/18 - ADD ESMT

EXHIBIT NCEPT F 0

THIS DOCUMENT IS FOR INTERIM REVIEW AND IS NOT INTENDED FOR CONSTRUCTION, BIDDING, OR PERMIT PURPOSES. G&A CONSULTANTS, F-1798 ROBERT JOHN DOLLAK, JR., P.E. #86898 DATE 9/20/2017

17191





TYPICAL STREET SECTION (NTS)


*PARKING ALLOWED ON ONE

SIDE OF STREET ONLY, OPPOSITE SIDE OF SIDEWALK

= PIPELINE EASEMENT

= DRAINAGE & DETENTION EASEMENT

= EROSION HAZADROUS SETBACK





200

300 Feet



SCALE: 1"=100'

Recommended for Preliminary Approval

Chairman, Planning & Zoning Commission

Approved for preparation of Final Plat

Mayor, City of Rockwall, Texas

SURVEYOR'S STATEMENT

I, W. Thad Murley III, a Registered Professional Land Surveyor in the State of Texas, have prepared this plat of the above property from an actual survey on the ground, and this plat represents that survey made by me or under my supervision.

PRELIMINARY DOCUMENT:
THIS DOCUMENT SHALL NOT BE RECORDED FOR ANY PURPOSE AND SHALL NOT BE
USED OR VIEWED OR RELIED UPON AS A FINAL SURVEY DOCUMENT.
W. THAD MURLEY III, RPLS 5802 1/3/18

W. Thad Murley III Texas Registration No. 5802

PRELIMINARY PLAT
Lot 1, Block A
LADERA ROCKWALL
28.011 Acres
Zoned: PD-85

M. JONES SURVEY, ABSTRACT NO. 122
CITY OF ROCKWALL
ROCKWALL COUNTY, TEXAS

in the



SITE PLANNING CIVIL ENGINEERING PLATTING CONSULTANTS, LLC LAND SURVEYING LANDSCAPE ARCHITECTURE

111 Hillside Drive • Lewisville, TX 75057 • P: 972.436.9712 • F: 972.436.9715

144 Old Town Blvd. North, Ste 2 • Argyle, TX 76226 • P: 940.240.1012 • F: 940.240.1028


TBPE Firm No. 1798

TBPLS Firm No. 10047700

DRAWN BY: CC DATE: 12/14/2017 SCALE: 1"=100' JOB. No. 17191

OWNER/DEVELOPER
RW LADERA, LLC.
361 W. BYRON NELSON
BLVD. STE. 104
ROANOKE, TX 76262
Ph. 817.430.3318
Contact: John Delin

Case No. P2017-068



F. M. 1141 1/2" RF Δ=3*42'00" L=187.59' N 85*22'41" E

LC=N 87*13'41" E, 187.56' 122.78' 1/2 (Called 80' R.O.W.) 1/2" RF N 89°04'41" E 513.19' LEGAL DESCRIPTION Tract 1 28.011 acres B. Jones Survey, Abstract No. 122 BETTY BOGARD City of Rockwall Rockwall County, Texas TRACT 2 CALLED 16.000 ACRES BEING all that certain lot, tract or parcel of land situated in the M. B. Jones Survey, Abstract No. 122, City of Rockwall, Rockwall County, Texas, and being a portion of a called 41.921 acre tract of land described as Tract 3, in deed to John H. INST. NO. 2008-00396742 CITY OF ROCKWALL Cullins, recorded in Instrument No. 2008—00396743, Deed Records, Rockwall County, Texas, and being more particularly described CALLED 10.942 ACRES INST. NO. 2007-00389123 BEGINNING at a 1/2 inch rebar found at the southeast corner of said 41.921 acre tract, and being the southwest corner of a called 73.2744 acre tract of land described in deed to Mike L. People, recorded in Volume 850, Page 15, Deed Records, Rockwall County, Texas, and being in the north line of U. S. Highway 66; N 89'54'11" E 842.15' THENCE S 88°18'19"W, with the north line of U.S. Highway 66, a distance of 490.46 feet to a 1/2 inch rebar set with cap stamped "G&A CONSULTANTS", being the most southeasterly corner of a called 3.989 acre tract of land being titled as "Highway 205 Bypass R.O.W." in City of Rockwall vs. John Cullins and Burks T. Payne, Jr., Cause No. 180-633, recorded in Instrument No. 2009-00410863, Deed Records, Rockwall County, Texas, also known as John King Boulevard; "DRAINAGE ESMT." 100 300 Feet 200 CITY OF ROCKWALL, TEXAS THENCE Northwesterly with the east line of said 3.989 acre tract and John King Boulevard, the following seven (7) calls: JOHN CULLINS AND WIFE, JANE CULLINS SCALE: 1"=100 N 30°39'57" W, a distance of 19.44 feet to a 1/2 inch rebar set with cap stamped "G&A CONSULTANTS"; AND BURKS T. PAYNE, JR. "DRAINAGE ESMT." CAUSE NO. 180-633 S 59°20'03" W, a distance of 21.30 feet to a 1/2 inch rebar set with cap stamped "G&A CONSULTANTS"; CITY OF ROCKWALL, TEXAS CALLED 3.989 ACRES INST. NO. 2009-00410863 JOHN CULLINS AND WIFE, JANE CULLINS N 30°39'57" W, a distance of 211.63 feet to a 1/2 inch rebar set with cap stamped "G&A CONSULTANTS"; AND BURKS T. PAYNE, JR. CAUSE NO. 180-633 Northwesterly with a curve to the right having a radius of 1940.00 feet, a central angle of 25°25'15", and an arc CALLED 3.989 ACRES length of 860.73 feet, whose chord bears N 17*57'20" W, a distance of 853.69 feet to a 1/2 inch rebar set with INST. NO. 2009-00410863 cap stamped "G&A CONSULTANTS"; N 89°26'01" N 89**°**26'01' N 05°14'42" W, a distance of 158.73 feet to a 1/2 inch rebar set with cap stamped "G&A CONSULTANTS"; 65.39 N 84*45'18" E, a distance of 20.00 feet to a 1/2 inch rebar set with cap stamped "G&A CONSULTANTS"; N 89°26'01" S 89°26'01" W 200.01' N 05°14'42" W, a distance of 136.88 feet to a 1/2 inch rebar set with cap stamped "G&A CONSULTANTS" in the south line of a called 10.942 acre tract of land described in deed to City of Rockwall, recorded in Instrument No. 2007-00389123, Deed Records, Rockwall County, Texas; THENCE N 89°26'01" E, with the south line of said 10.942 acre tract, a distance of 15.52 feet to a 1/2 inch rebar set with cap N 84°45'18" E 🕏 🕻 stamped "G&A CONSULTANTS", being the southeast corner thereof; 1 20.00° THENCE N 00°10'47" W, with the east line of said 10.942 acre tract, a distance of 271.63 feet to a 1/2 inch rebar set with cap stamped "G&A CONSULTANTS", being the southwest corner of a 16.000 acre tract of land described as Tract 2 in deed to Betty Bogard, recorded in Instrument No. 2008-00396742, Deed Records, Rockwall County, Texas; N 84°45'18" E THENCE N 89°54'11" E, with the south line of said 16.000 acres, a distance of 842.15 feet to a 1/2 inch rebar set with cap 20.00' stamped "G&A CONSULTANTS", being the southeast corner thereof and being in the west line of said 73.2744 acre tract; THENCE S 01°28'09" E, with the west line of said 73.2744 acre tract of land, a distance of 1555.42 feet to the POINT OF BEGINNING and containing approximately 28.011 acres of land. 9.894 acres B. Jones Survey, Abstract No. 122 City of Rockwall Rockwall County, Texas BEING all that certain lot, tract or parcel of land situated in the M. B. Jones Survey, Abstract No. 122, City of Rockwall, Rockwall County, Texas, and being a portion of a called 41.921 acre tract of land described as Tract 3, in deed to John H. Cullins, recorded in Instrument No. 2008—00396743, Deed Records, Rockwall County, Texas, and being more particularly described TRACT 1 N 89°26'01" E 200.01 BEGINNING at a 1/2 inch rebar set with cap stamped "G&A CONSULTANTS", being in the north line of U. S. Highway 66, from 28.011 Acres which a 1/2 inch rebar found at the southeast corner of said 41.921 acres bears N 8818'19" E, a distance 724.55 feet; THENCE S 88°18'19" W, with the north line of U.S. Highway 66, a distance of 553.89 feet to a wooden right-of-way monument found at the southwest corner of said 41.921 acre tract, and being in the east line of F. M. 1141; MIKE L. PEOPLE THENCE N 02°39'30" W, with the east line of F. M. 1141, a distance of 601.94 to a 1/2 inch rebar found; CALLED 73.2744 ACRES "HIGHWAY 205 BYPASS R.O.W." VOL. 850, PG 15 THENCE N 01°20'56" W, continuing with the east line of F. M. 1141, a distance of 314.19 feet to a 1/2 inch rebar set with cap CITY OF ROCKWALL, TEXAS stamped "G&A CONSULTANTS", being the southwest corner of a called 1.837 acre tract of land described as Tract 1 in deed to Betty Bogard, recorded in Instrument No. 2008-00396742, Deed Records, Denton County. Texas: JOHN CULLINS AND WIFE, JANE THENCE N 89°26'01" E, with the south line of said 1.837 acre tract, a distance of 200.01 feet to a 1/2 inch rebar set with cap CULLINS AND BURKS T. PAYNE, JR. stamped "G&A CONSULTANTS", being the southeast corner thereof, and being at an inner ell corner of said 41.921 acre tract; CAUSE NO. 180-633 CALLED 3.989 ACRES THENCE N 01°20'56" W, with the east line of said 1.837 acre tract, a distance of 400.02 feet to a 1/2 inch rebar set with cap INST. NO. 2009-00410863 stamped "G&A CONSULTANTS", being in the south line of a 10.942 acre tract of land described in deed to City of Rockwall recorded in Instrument No. 2007—00389123, Deed Records, Rockwall County, Texas; THENCE N 89°26'01" E, with the south line of said 10.942 acre tract, a distance of 65.39 feet to a 1/2 inch rebar set with cap stamped "G&A CONSULTANTS", being the most northwesterly corner of a called 3.989 acre tract of land being titled as "Highway 205 Bypass R.O.W." in City of Rockwall vs. John Cullins and Burks T. Payne, Jr., Cause No. 180-633, recorded in Instrument No. 2009-00410863, Deed Records, Rockwall County, Texas, also known as John King Boulevard; THENCE Southeasterly with the west line of said 3.989 acre tract and John King Boulevard, the following eight (8) calls: S 05°14'42" E, a distance of 119.42 feet to a 1/2 inch rebar set with cap stamped "G&A CONSULTANTS"; N 84°45'18" E, a distance of 20.00 feet to a 1/2 inch rebar set with cap stamped "G&A CONSULTANTS"; TRACT 2 S 05°14'42" E, a distance of 189.30 feet to a 1/2 inch rebar set with cap stamped "G&A CONSULTANTS"; 9.894 Acres Southeasterly with a curve to the left having a radius of 2060.00 feet, a central angle of 2319'48", and an arc TEXAS POWER & length of 838.80 feet, whose chord bears S 16°54'36" E, a distance of 833.02 feet to a 1/2 inch rebar set with LIGHT ESMT. VOL. 56, PG. 340 cap stamped "G&A CONSULTANTS"; Southeasterly with a curve to the right having a radius of 586.00 feet, a central angle of 07°34'10", and an arc length of 77.42 feet, whose chord bears S 24°47'26" E, a distance of 77.36 feet to a 1/2 inch rebar set with cap stamped "G&A CONSULTANTS"; Southeasterly with a curve to the left having a radius of 314.00 feet, a central angle of 09°39'36", and an arc ONCOR ELECTRIC
DELIVERY ESMT.
VOL. 3522, PG. 321 length of 52.94 feet, whose chord bears S 25°50'09" E, a distance of 52.88 feet to a 1/2 inch rebar set with cap stamped "G&A CONSULTANTS"; S 30°39'57" E, a distance of 32.25 feet to a 1/2 inch rebar set with cap stamped "G&A CONSULTANTS"; "DRAINAGE ESMT." S 28°49'11" W, a distance of 60.93 feet to the POINT OF BEGINNIGN and containing approximately 9.894 acres of CITY OF ROCKWALL, TEXAS ∆=7°34′10″ JOHN CULLINS AND WIFE, JANE CULLINS R=586.00' AND BURKS T. PAYNE, JR. L=77.42'~ CAUSE NO.1180-633 CD=S 24°47'26" E CALLED 3.989 ACRES INST. NO. 2009-00410863 CL=77.36'∆=9°39'36" R=314.00'30' NORTH TEXAS MUNICIPAL

WATER DISTRICT OF TEXAS ESMT.
VOL. 56, PG. 349 PRELIMINARY DOCUMENT: L=52.94'-THIS DOCUMENT SHALL NOT BE RECORDED FOR ANY PURPOSE AND SHALL S 59°20'03" W CD=S 25°50'09" E TEXAS POWER & NOT BE USED OR VIEWED OR RELIED UPON AS A FINAL SURVEY DOCUMENT. -LIGHT ESMT. VOL. 44, PG. 89 *X*, 21.30' CL=52.88' TEXAS POWER & S 30°39'57" E_ N 30'39'57" W. **₽**∕S 28'49'11" W W. THAD MURLEY III, RPLS 5802 1/26/18 32.25**'**-1/2" R 30' NORTH TEXAS MUNICIPAL
WATER DISTRICT OF TEXAS ESMT.
VOL. 56. PG/ 351. 60.93 _S 88°18'19" W 490.46'_ WOODEN ROW S 881819" W 234.09' **SURVEY PLAT** HEADWALL Vx x S 88'18'19" W 553.89' TXDOT MON. BEARS S 8818' W 0.7' U.S. HWY 66 FROM PROPERTY CORNER 37.905 Acres (Called 60' R.O.W.) in the M. B. JONES SURVEY, ABSTRACT NO. 122 NOTES: CITY OF ROCKWALL 1. Bearings based on Texas Coordinate System, North Central Zone (4202), NAD '83... ROCKWALL COUNTY, TEXAS This survey was prepared in connection with the real estate transaction related to LEGEND Republic Title, G.F. No, 1002-225611-RTT, and G.F. No. 1002-225512-RTT effective October 25, 2017. Any other use thereof is prohibited. SITE PLANNING CIVIL ENGINEERING PLATTING = REBAR FOUND = CAPPED REBAR SET CONSULTANTS, LLC 3. Surveyor has made no investigation or independent search for easement of record, = BUILDING LINE = UTILITY EASEMENT encumbrances, restrictive covenants, ownership title evidence, or any other facts that an = CAPPED REBAR FOUND accurate abstract of title may disclose. LAND SURVEYING LANDSCAPE ARCHITECTURE = POINT OF BEGINNING G&A = G&A CONSULTANTS, INC. 4. No flood zone area analysis has been performed on the subject property G&A = PLAT RECORDS, DENTON COUNTY, TEXAS 111 Hillside Drive • Lewisville, TX 75057 • P: 972.436.9712 • F: 972.436.9715 = REAL PROPERTY RECORDS DENTON COUNTY, TEXAS 144 Old Town Blvd. North, Ste 2 • Argyle, TX 76226 • P: 940.240.1012 • F: 940.240.1028 = MUTUAL ACCESS EASEMENT TBPE Firm No. 1798 TBPLS Firm No. 10047700 5. All property corners are 1/2" rebar set with cap stamped "G&A CONSULTANTS",

= SANITARY SEWER EASEMENT

= WATER LINE EASEMENT

unless otherwise noted.

6. All improvements are not shown.

DRAWN BY: TM DATE: 07/20/17 SCALE: 1"=100' JOB. No. 17191

Revisions:

01/26/18 - ADD ESMT

F. M. 1141 1/2" RF Δ=3*42'00" L=187.59' N 85*22'41" E

LC=N 87*13'41" E, 187.56' 122.78' 1/2 (Called 80' R.O.W.) N 89°04'41" E 513.19' BETTY BOGARD TRACT 2 CALLED 16.000 ACRES INST. NO. 2008-00396742 CITY OF ROCKWALL CALLED 10.942 ACRES INST. NO. 2007-00389123 N 89°54'11" E 842.07' "DRAINAGE ESMT." 100 200 300 Feet CITY OF ROCKWALL, TEXAS JOHN CULLINS AND WIFE, JANE CULLINS SCALE: 1"=100' AND BURKS T. PAYNE, JR. "DRAINAGE ESMT." LEGAL DESCRIPTION CAUSE NO. 180-633 CITY OF ROCKWALL, TEXAS CALLED 3.989 ACRES Tract 1 INST. NO. 2009-00410863 JOHN CULLINS AND WIFE, JANE CULLINS 28.011 acres AND BURKS T. PAYNE, JR. M. B. Jones Survey, Abstract No. 122 CAUSE NO. 180-633 CALLED 3.989 ACRES City of Rockwall INST. NO. 2009-00410863 Rockwall County, Texas N 89**°**26'01" N 89**°**26'01" 65.39 BEING all that certain lot, tract or parcel of land situated in the M. B. Jones Survey, Abstract No. 122, N 89°26'01" E City of Rockwall, Rockwall County, Texas, and being a portion of a called 41.921 acre tract of land S 89°26'01" W 200.01' described as Tract 3, in deed to John H. Cullins, recorded in Instrument No. 2008-00396743, Deed Records, Rockwall County, Texas, and being more particularly described as follows: BEGINNING at a 1/2 inch rebar found at the southeast corner of said 41.921 acre tract, and being the southwest corner of a called 73.2744 acre tract of land described in deed to Mike L. People, recorded · N 84°45'18" E 차 in Volume 850, Page 15, Deed Records, Rockwall County, Texas, and being in the north line of U. S. √¹20.00° Highway 66; THENCE S 88°18'19"W, with the north line of U. S. Highway 66, a distance of 490.46 feet to a 1/2 inch N 84°45'18" E rebar set with cap stamped "G&A CONSULTANTS", being the most southeasterly corner of a called 3.989 20.00' acre tract of land being titled as "Highway 205 Bypass R.O.W." in City of Rockwall vs. John Cullins and Burks T. Payne, Jr., Cause No. 180-633, recorded in Instrument No. 2009-00410863, Deed Records, Rockwall County, Texas, also known as John King Boulevard; THENCE Northwesterly with the east line of said 3.989 acre tract and John King Boulevard, the following seven (7) calls: N 30°39'57" W, a distance of 19.43 feet to a 1/2 inch rebar set with cap stamped "G&A CONSULTANTS"; S 59°20'03" W, a distance of 21.30 feet to a 1/2 inch rebar set with cap stamped "G&A CONSULTANTS"; TRACT 1 N 89°26'01" E 200.01 28.011 Acres N 30°39'57" W, a distance of 211.63 feet to a 1/2 inch rebar set with cap stamped "G&A CONSULTANTS"; Northwesterly with a curve to the right having a radius of 1940.00 feet, a central angle of 25°25'15", MIKE L. PEOPLE and an arc length of 860.73 feet, whose chord bears N 17°57'20" W, a distance of 853.69 feet to a CALLED 73.2744 ACRES "HIGHWAY 205 BYPASS R.O.W." 1/2 inch rebar set with cap stamped "G&A CONSULTANTS"; VOL. 850, PG 15 CITY OF ROCKWALL, TEXAS N 05°14'42" W, a distance of 158.73 feet to a 1/2 inch rebar set with cap stamped "G&A JOHN CULLINS AND WIFE, JANE CONSULTANTS"; CULLINS AND BURKS T. PAYNE, JR. CAUSE NO. 180-633 CALLED 3.989 ACRES N 84°45'18" E, a distance of 20.00 feet to a 1/2 inch rebar set with cap stamped "G&A INST. NO. 2009-00410863 N 05°14'42" W, a distance of 136.88 feet to a 1/2 inch rebar set with cap stamped "G&A CONSULTANTS" in the south line of a called 10.942 acre tract of land described in deed to City of Rockwall, recorded in Instrument No. 2007-00389123, Deed Records, Rockwall County, Texas; THENCE N 89°26'01" E, with the south line of said 10.942 acre tract, a distance of 15.52 feet to a 1/2 CONSULTANTS"; inch rebar set with cap stamped "G&A CONSULTANTS", being the southeast corner thereof; THENCE N $00^{\circ}10'47''$ W, with the east line of said 10.942 acre tract, a distance of 271.63 feet to a 1/2inch rebar set with cap stamped "G&A CONSULTANTS", being the southwest corner of a 16.000 acre TRACT 2 tract of land described as Tract 2 in deed to Betty Bogard, recorded in Instrument No. 9.894 Acres 2008-00396742, Deed Records, Rockwall County, Texas; THENCE N 89°54'11" E, with the south line of said 16.000 acres, a distance of 842.07 feet to a 1/2 inch rebar set with cap stamped "G&A CONSULTANTS", being the southeast corner thereof and being in the west line of said 73.2744 acre tract; THENCE S 01°28'09" W, with the west line of said 73.2744 acre tract of land, a distance of 1555.42 feet to the POINT OF BEGINNING and containing approximately 28.011 acres of land. "DRAINAGE ESMT." CITY OF ROCKWALL, TEXAS ∆=7°34′10″ CONSULTANTS": JOHN CULLINS AND WIFE, JANE CULLINS R=586.00' AND BURKS T. PAYNE, JR. L=77.42'~ CAUSE NO. 180-633 CD=S 24°47'26" E CALLED 3.989 ACRES acres of land. INST. NO. 2009-00410863 CL=77.36'△=9'39'36" R=314.00'L=52.94'-S 59°20'03" W CD=S 25°50'09" E `21.30' CL=52.88'N 30°39'57" W S 30°39'57" E _S 28**°**49'11" √ 19.43° 32.25 ·60.93' ⊻s 88°18'19" ₩ 490.46'_ S 88°18'∜9" W 234.09' √ _S 88°18'19" W 553.89'_ TXDOT MON. BEARS N 8818' E 1.0' FROM PROPERTY CORNER TXDOT MON. BEARS S 8818' W 0.7' U.S. HWY 66 (Called 60' R.O.W.) NOTES: 1. Bearings based on Texas Coordinate System, North Central Zone (4202), NAD '83... 2. This survey was performed without the benefit of a current title policy. LEGEND = REBAR FOUND 5. Surveyor has made no investigation or independent search for easement of record, = CAPPED REBAR SET encumbrances, restrictive covenants, ownership title evidence, or any other facts that an = BUILDING LINE accurate abstract of title may disclose. = UTILITY EASEMENT = CAPPED REBAR FOUND 4. No flood zone area analysis has been performed on the subject property G&A = POINT OF BEGINNING G&A = G&A CONSULTANTS, INC. = PLAT RECORDS, DENTON COUNTY, TEXAS = REAL PROPERTY RECORDS DENTON COUNTY, TEXAS 5. All property corners are 1/2" rebar set with cap stamped "G&A CONSULTANTS", = MUTUAL ACCESS EASEMENT unless otherwise noted. = SANITARY SEWER EASEMENT = WATER LINE EASEMENT 6. All improvements are not shown.

LEGAL DESCRIPTION Tract 2 9.894 acres M. B. Jones Survey, Abstract No. 122 City of Rockwall Rockwall County, Texas

BEING all that certain lot, tract or parcel of land situated in the M. B. Jones Survey, Abstract No. 122, City of Rockwall, Rockwall County, Texas, and being a portion of a called 41.921 acre tract of land described as Tract 3, in deed to John H. Cullins, recorded in Instrument No. 2008-00396743, Deed Records, Rockwall County, Texas, and being more particularly described as follows:

BEGINNING at a 1/2 inch rebar set with cap stamped "G&A CONSULTANTS", being in the north line of U S. Highway 66, from which a 1/2 inch rebar found at the southeast corner of said 41.921 acres bears N 88°18'19" E, a distance 724.55 feet;

THENCE S 88'18'19" W, with the north line of U. S. Highway 66, a distance of 553.89 feet to a wooden right-of-way monument found at the southwest corner of said 41.921 acre tract, and being in the east line of F. M. 1141;

THENCE N 02°39'30" W, with the east line of F. M. 1141, a distance of 601.94 to a 1/2 inch rebar

THENCE N 01°20'56" W, continuing with the east line of F. M. 1141, a distance of 314.19 feet to a 1/2 inch rebar set with cap stamped "G&A CONSULTANTS", being the southwest corner of a called 1.837 acre tract of land described as Tract 1 in deed to Betty Bogard, recorded in Instrument No. 2008-00396742, Deed Records, Denton County, Texas;

THENCE N 89°26'01" E, with the south line of said 1.837 acre tract, a distance of 200.01 feet to a 1/2 inch rebar set with cap stamped "G&A CONSULTANTS", being the southeast corner thereof, and being at an inner ell corner of said 41.921 acre tract;

THENCE N 01°20'56" W, with the east line of said 1.837 acre tract, a distance of 400.02 feet to a 1/2 inch rebar set with cap stamped "G&A CONSULTANTS", being in the south line of a 10.942 acre tract of land described in deed to City of Rockwall, recorded in Instrument No. 2007-00389123, Deed Records, Rockwall County, Texas;

THENCE N 89°26'01" E, with the south line of said 10.942 acre tract, a distance of 65.39 feet to a 1/2 inch rebar set with cap stamped "G&A CONSULTANTS", being the most northwesterly corner of a called 3.989 acre tract of land being titled as "Highway 205 Bypass R.O.W." in City of Rockwall vs. John Cullins and Burks T. Payne, Jr., Cause No. 180-633, recorded in Instrument No. 2009-00410863, Deed Records, Rockwall County, Texas, also known as John King Boulevard;

THENCE Southeasterly with the west line of said 3.989 acre tract and John King Boulevard, the following

S 05°14'42" E, a distance of 119.42 feet to a 1/2 inch rebar set with cap stamped "G&A

N 84°45'18" E, a distance of 20.00 feet to a 1/2 inch rebar set with cap stamped "G&A

S 05°14'42" E, a distance of 189.30 feet to a 1/2 inch rebar set with cap stamped "G&A

Southeasterly with a curve to the left having a radius of 2060.00 feet, a central angle of 2319'48", and an arc length of 838.80 feet, whose chord bears S 16°54'36" E, a distance of 833.02 feet to a 1/2 inch rebar set with cap stamped "G&A CONSULTANTS";

Southeasterly with a curve to the right having a radius of 586.00 feet, a central angle of 07°34'10", and an arc length of 77.42 feet, whose chord bears S 24°47'26" E, a distance of 77.36 feet to a 1/2 inch rebar set with cap stamped "G&A CONSULTANTS";

Southeasterly with a curve to the left having a radius of 314.00 feet, a central angle of 09°39'36", and an arc length of 52.94 feet, whose chord bears S 25°50'09" E, a distance of 52.88 feet to a 1/2 inch rebar set with cap stamped "G&A CONSULTANTS";

S 30°39'57" E, a distance of 32.25 feet to a 1/2 inch rebar set with cap stamped "G&A

S 28°49'11" W, a distance of 32.25 feet to the POINT OF BEGINNIGN and containing approximately 9.894

PRELIMINARY DOCUMENT: THIS DOCUMENT SHALL NOT BE RECORDED FOR ANY PURPOSE AND SHALL NOT BE USED OR VIEWED OR RELIED UPON AS A FINAL SURVEY DOCUMENT. W. THAD MURLEY III, RPLS 5802 8/15/17

SURVEY PLAT 37.905 Acres

in the M. B. JONES SURVEY, ABSTRACT NO. 122 CITY OF ROCKWALL ROCKWALL COUNTY, TEXAS



111 Hillside Drive • Lewisville, TX 75057 • P: 972.436.9712 • F: 972.436.9715 144 Old Town Blvd. North, Ste 2 • Argyle, TX 76226 • P: 940.240.1012 • F: 940.240.1028 TBPE Firm No. 1798 TBPLS Firm No. 10047700

DRAWN BY: TM DATE: 07/20/17 SCALE: 1"=100' JOB. No. 17191