PLANNING AND ZONING CASE CHECKLIST



☐ TREESCAPE PLAN

City of Rockwall Planning and Zoning Department 385 S. Goliad Street Rockwall, Texas 75087

| P&Z CASE # 20019-017 P&Z DATE 101 | 9 CC DATE 9 14 19 APPROVED/DENIED |
|--------------------------------------------------------------------------------------------------------------------------------------------------------------------------------------------------------------------------------------------------------|-----------------------------------------------------------------------------------------------------------------------------------------------------------------------------------------------------------------------------------------------------------------------------------------------------------------------------------|
| ARCHITECTURAL REVIEW BOARD DATE H | PAB DATE PARK BOARD DATE |
| ZONING APPLICATION SPECIFIC USE PERMIT ZONING CHANGE PD CONCEPT PLAN PD DEVELOPMENT PLAN SITE PLAN APPLICATION SITE PLAN LANDSCAPE PLAN TREESCAPE PLAN PHOTOMETRIC PLAN BUILDING ELEVATIONS MATERIAL SAMPLES COLOR RENDERING | ☐ COPY OF ORDINANCE (ORD.#) ☐ APPLICATIONS ☐ RECEIPT ☐ LOCATION MAP ☐ HOA MAP ☐ PON MAP ☐ PUBLIC NOTICE ☐ 500-FT. BUFFER PUBLIC NOTICE ☐ PROJECT REVIEW ☐ STAFF REPORT ☐ CORRESPONDENCE ☐ COPY-ALL PLANS REQUIRED ☐ COPY-MARK-UPS ☐ CITY COUNCIL MINUTES-LASERFICHE ☐ MINUTES-LASERFICHE ☐ PLAT FILED DATE ☐ CABINET # ☐ SLIDE # |
| PLATTING APPLICATION MASTER PLAT PRELIMINARY PLAT FINAL PLAT REPLAT ADMINISTRATIVE/MINOR PLAT VACATION PLAT | NOTES: |

DEVELOPMENT APPLICATION

City of Rockwall Planning and Zoning Department 385 S. Goliad Street Rockwall, Texas 75087 STAFF USE ON.

PLANNING & ZONING CASE NO.

<u>NOTE:</u> THE APPLICATION IS NOT CONSIDERED ACCEPTED BY THE CITY UNTIL THE PLANNING DIRECTOR AND CITY ENGINEER HAVE SIGNED BELOW.

DIRECTOR OF PLANNING:

CITY ENGINEER:

ER: PLANNING: Pray M. Welste, PE, CFM

| lease check the | appropriate box below to indicate the type of dev | velopment request | (Resolution No. 05-22) [SELECT ONLY ONE BOX]: | | | |
|-----------------------------------------------------------------------------------------------------------------------------------------------|----------------------------------------------------------------------------------------------------------------------------------------------------------------------------|-----------------------------------------------------------------------------------------------------------------------------------------------------|-----------------------------------------------------------------------------------------------------------------------------------------------------------------------------------------------------------------------------------------|--|--|--|
| Platting Applica [] Master Plat [] Preliminary [] Final Plat (\$300 [] Amending o [] Plat Reinstat Site Plan Applica [] Site Plan (\$2 | Ation Fees: (\$100.00 + \$15.00 Acre) 1 Plat (\$200.00 + \$15.00 Acre) 1 300.00 + \$20.00 Acre) 1 0.00 + \$20.00 Acre) 1 r Minor Plat (\$150.00) tement Request (\$100.00) | Zoning Appli [Zoning Cl [] Specific U [] PD Develo Other Applica [] Tree Rem Notes: 1: In determining the per acre as | Zoning Application Fees: [] Zoning Change (\$200.00 + \$15.00 Acre) 1 [] Specific Use Permit (\$200.00 + \$15.00 Acre) 1 [] PD Development Plans (\$200.00 + \$15.00 Acre) 1 Other Application Fees: [] Tree Removal (\$75.00) | | | |
| PROPERTY INF | ORMATION [PLEASE PRINT] | | | | | |
| Addres | 1451 Fm 1141 | Rockwall | Taxas 75087 | | | |
| Subdivision | | | Lot Block | | | |
| General Location | | | | | | |
| ZONING, SITE F | PLAN AND PLATTING INFORMATION [PLEA | SE PRINT] | | | | |
| Current Zoning | | Current Use | Residential | | | |
| Proposed Zoning | Residental (AG) | Proposed Use | Residential | | | |
| Acreage | | | Lots [Proposed] | | | |
| Required for F 212.009 of the | Plats: By checking the box at the left you agree to waive Local Government Code. | the statutory time l | | | | |
| | CANT/AGENT INFORMATION [PLEASE PRINT/O | CHECK THE PRIMARY C | ONTACT/ORIGINAL CICNATURES | | | |
| [Owner | MARC Development, LLC | [/ Applicant | | | | |
| Contact Person | LANCE TYLER | Contact Person | MARC Development, LLC LANCE TYLER | | | |
| Address | 8989 Garland Ro | Address | 8989 Galend Ro | | | |
| City, State & Zip | Dollas Texas 75218 | City, State & Zip | Dall . Terri a | | | |
| Phone | 214.991.7983 | Phone | Delles Texes 75218 214-991.7983 | | | |
| E-Mail | WLT 1969 or at look. com | E-Mail | WLT 1969 a art look, con | | | |
| Before me, the undersig | CATION [REQUIRED] ned authority, on this day personally appeared ication to be true and certified the following: | TYLER | [Owner/Applicant Name] the undersigned, who stated the | | | |
| I hereby certify that I a he application fee of \$ | m the owner, of duly authorized agent of the owner, for the | leen pala to the City of I | tion; all information submitted herein is true and correct; and Rockwall on this the day of August day of August ted to provide information contained within this application to d in conjunction with this application is | | | |
| iiven under my hand an | d seal of office on this the 15 day of Hugus | t, 20 19. | Commission # 130404338 My Commission Expires October 15, 2019 | | | |
| Owner's/Applicant's Signature | | | | | | |
| Notary Public in and for the State of Texas Cengela Obroon My Commission Expires 10-15-19 | | | | | | |
| DEVELOPME | NT APPLICATION • CITY OF ROCKWALL • 385 SOUTH GOLIAD | STREET . ROCKWALL, | TX 75087 • [P] (972) 771-7745 • [F] (972) 771-7727 | | | |



DEVELOPMENT REVIEW COMMITTEE (DRC) CITY OF ROCKWALL, PLANNING & ZONING DEPARTMENT

Phone: (972) 771-7745

Email: Planning@Rockwall.com

External Review: Wayne Carter, Charter Communications

Jim Friske, Charter Communications

Dinah Wood, Atmos Randy Voight, Oncor Phillip Dickerson, Oncor Brian Duncan, AT&T Javier Fernandez, RISD Brenda Callaway, TXDOT

Stephen Geiger, Farmer's Electric Frank Spataro, Farmer's Electric

Internal Review: Amy Williams, Engineering

John Shannon, Building Inspections

Ariana Hargrove, Fire Andy Hesser, Parks Andy Villarreal, Police

From: Planning & Zoning Department

Date: 8/19/2019

To assist the Planning Department in evaluating the attached request, we are sending it to you for your review and comments. Please return any comments and/or plan mark-ups to us within five (5) days. Internal staff will also be required to have all comments input into CRW no later than Friday, 08/23/2019. Planning staff will assemble all comments received in time for our regularly scheduled DRC meeting on 8/27/2019 at 2:00 p.m. The Planning and Zoning Commission work session will be held on 8/27/2019 at 6:00 p.m. You are welcome to attend both meetings. If you have any questions, please contact us at (972) 771-7745.

Project Number: Z2019-017

Project Name: 1451 FM 1141

Project Type: ZONING

Applicant Name: MARC DEVELOPMENT, LLC

Owner Name: TANNER, JAMES D

Project Description:



RECEIPT

Project Number: Z2019-017 Job Address: 1451 FM1141 ROCKWALL, TX 75087

Receipt Number: B86412 Printed: 8/21/2019 2:46 pm

Fee Description Account Number Fee Amount

ZONING

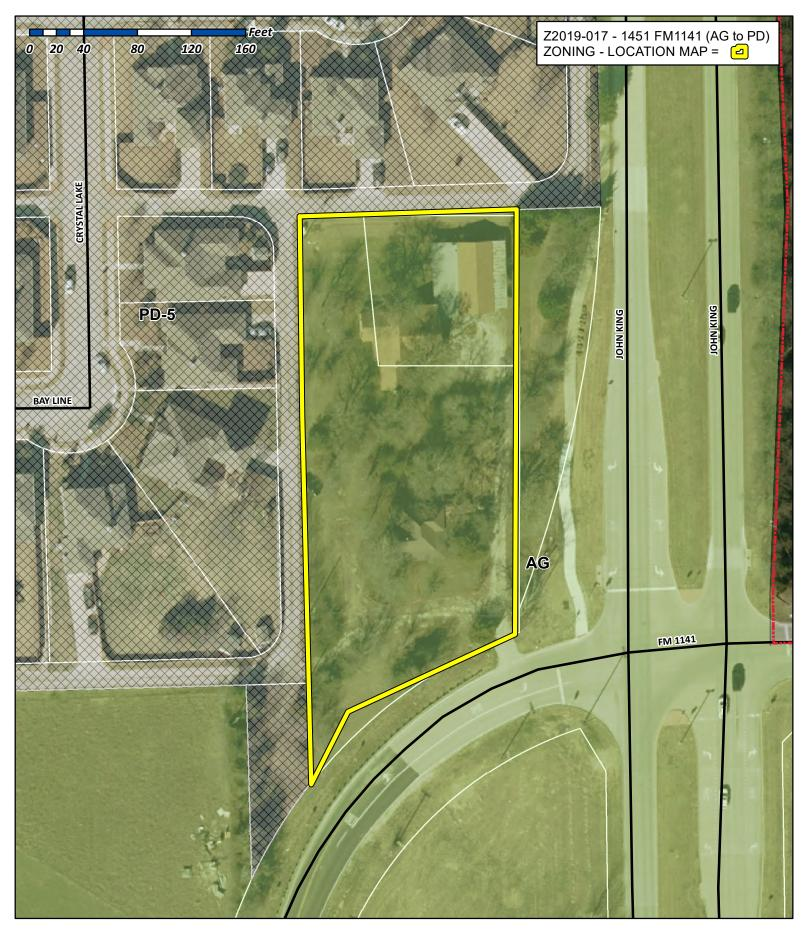
01-4280 \$ 215.00

Total Fees Paid:Date Paid: 8/21/2019 12:00:00AM

Paid By: MARC DEVELOPMENT, LLC

Pay Method: CHECK 1028

Received By: LM





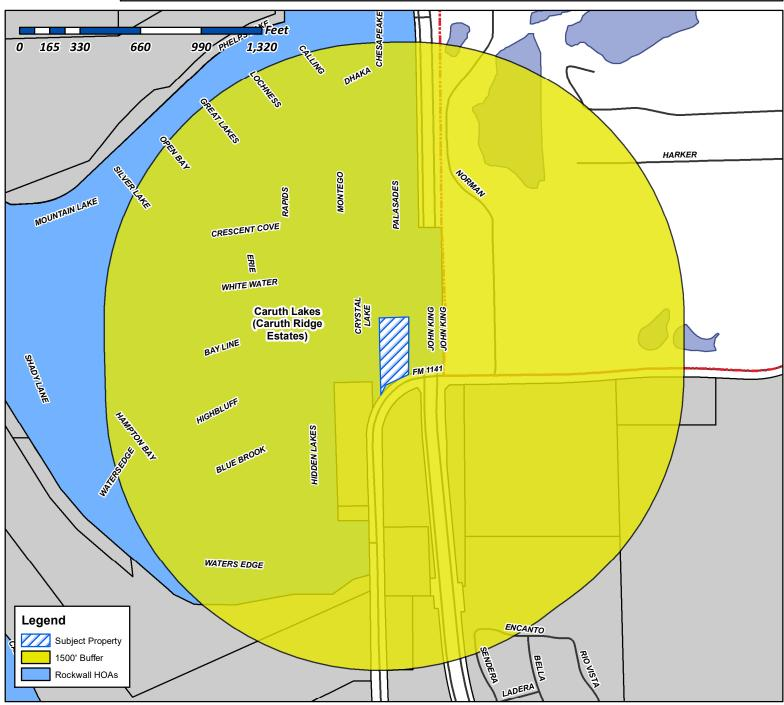
Planning & Zoning Department 385 S. Goliad Street Rockwall, Texas 75032 (P): (972) 771-7745 (W): www.rockwall.com The City of Rockwall GIS maps are continually under development and therefore subject to change without notice. While we endeavor to provide timely and accurate information, we make no guarantees. The City of Rockwall makes no warranty, express or implied, including warranties of merchantability and fitness for a particular purpose. Use of the information is the sole responsibility of the user.





Planning & Zoning Department 385 S. Goliad Street Rockwall, Texas 75087 (P): (972) 771-7745 (W): www.rockwall.com The City of Rockwall GIS maps are continually under development and therefore subject to change without notice. While we endeavor to provide timely and accurate information, we make no guarantees. The City of Rockwall makes no warranty, express or implied, including warranties of merchantability and fitness for a particular purpose. Use of the information is the sole responsibility of the user.





Case Number: Z2019-017

Case Name: Zoning Change (AG to PD)

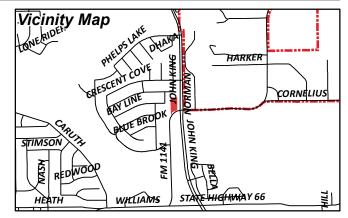
Case Type: Zoning

Zoning: Agricultural (AG) District

Case Address: 1451 FM-1141

Date Created: 8/20/2019

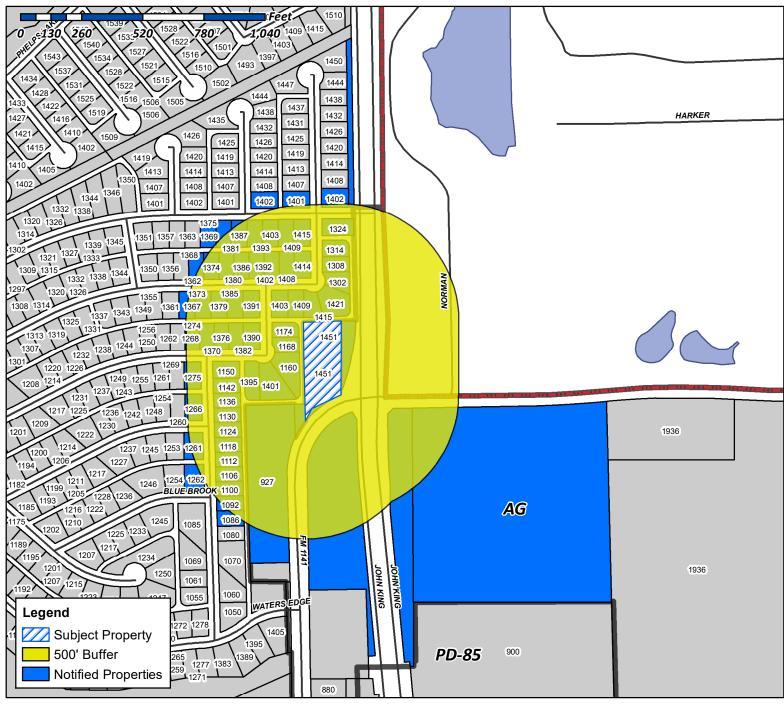
For Questions on this Case Call (972) 771-7745





Planning & Zoning Department 385 S. Goliad Street Rockwall, Texas 75087 (P): (972) 771-7745 (W): www.rockwall.com The City of Rockwall GIS maps are continually under development and therefore subject to change without notice. While we endeavor to provide timely and accurate information, we make no guarantees. The City of Rockwall makes no warranty, express or implied, including warranties of merchantability and fitness for a particular purpose. Use of the information is the sole responsibility of the user.





Case Number: Z2019-017

Case Name: Zoning Change (AG to PD)

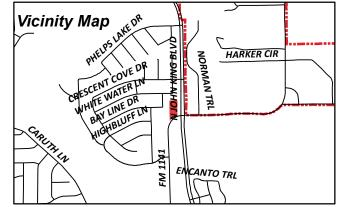
Case Type: Zoning

Zoning: Agricultural (AG) District

Case Address: 1451 FM-1141

Date Created: 8/20/2019

For Questions on this Case Call (972) 771-7745



TANNER BACIL H AND NELDA R 1004 NORTH HARRISON WEST, TX 76691 SHIPP DARLA JUNE & STANLEY JOE 1092 HIDDEN LAKES WAY ROCKWALL, TX 75087 SEE BETTY 110 WESTMINISTER ROCKWALL, TX 75032

GILPIN THOMAS K & ANGELA J 1100 HIDDEN LAKES WAY ROCKWALL, TX 75087 CURRENT RESIDENT 1106 HIDDEN LAKES WAY ROCKWALL, TX 75087 CONFIDENTIAL 1112 HIDDEN LAKES WAY ROCKWALL, TX 75087

ROWE LORI A 1118 HIDDEN LAKES WAY ROCKWALL, TX 75087 LARSEN RALPH & MARY ANN 1124 HIDDEN LAKES WAY ROCKWALL, TX 75087 WHISENHUNT KENNETH AND JUDY 1130 HIDDEN LAKES WAY ROCKWALL, TX 75087

RUTHERFORD JESSICA R AND 1136 HIDDEN LAKES WAY ROCKWALL, TX 75087 ROJAS CARLOS 1142 HIDDEN LAKES WAY ROCKWALL, TX 75087 MARTINEZ AUGUSTINE 1150 HIDDEN LAKES WAY ROCKWALL, TX 75087

CONFIDENTIAL 1160 CRYSTAL LAKE DRIVE ROCKWALL, TX 75087 BAUGH MELVA Y 1168 CRYSTAL LAKE DR ROCKWALL, TX 75087 LAHAIR JOHN & NEALY 1174 CRYSTAL LAKE DR ROCKWALL, TX 75087

DEWBRE JUSTIN JOEL AND CHERYL CHRISTINE 1261 HIGHBLUFF LN ROCKWALL, TX 75087 KIERNAN KEVIN & KIMBERLY 1262 BLUE BROOK DRIVE ROCKWALL, TX 75087 HARVEY DERICK AND 1266 HIGHBLUFF LN ROCKWALL, TX 75087

LOSS RYAN AND LINDSEY 1274 BAY LINE DR ROCKWALL, TX 75087 SAVAGE CHRISTINA B AND 1275 BAY LINE DRIVE ROCKWALL, TX 75087 WHITTINGTON RANDALL S & CHRISTINA L 1302 PALASADES COURT ROCKWALL, TX 75087

JUAREZ ANALISA MARIE 1308 PALASADES COURT ROCKWALL, TX 75087 AVENDANO JOSE GREGORIO AND NEREIDA E 1314 PALASADES CT ROCKWALL, TX 75087 SCHEUMANN DONALD E & TERESA A 1324 PALASADES COURT ROCKWALL, TX 75087

BRUNER KURT & OLIVIA 1362 PETALUMA DR ROCKWALL, TX 75087 BALTHROP PAUL JAY AND VALERIE ANN BAKER
BALTHROP
1367 WHITE WATER LANE
ROCKWALL, TX 75087

FONTENOT THOMAS J & PATRICIA ANN 1368 WHITE WATER LN ROCKWALL, TX 75087

IVY FONDA & BARRY 1370 BAY LINE DRIVE ROCKWALL, TX 75087 ROBINSON JACK K JR & MADONNA M 1373 WHITE WATER LANE ROCKWALL, TX 75087 HILL JASON C & NICOLE L 1374 WHITE WATER LANE ROCKWALL, TX 75087 SHARRETT BRIAN AND MARGO 1375 CRESCENT COVE DR ROCKWALL, TX 75087 STIVER BRANDON LEE AND KIMBERLY MAY 1376 BAY LINE DR ROCKWALL, TX 75087 STEINBERG CORY 1379 WHITE WATER LANE ROCKWALL, TX 75087

MORRIS BRADY LEE AND MARCELLA 1380 WHITE WATER LN ROCKWALL, TX 75087 ALLEN FAMILY TRUST, ALBERT FREDERICK &
1381 CRESCENT COVE DR
ROCKWALL, TX 75087

LAMPTEY REBECCA A AND NII LANTE 1382 BAY LINE DRIVE ROCKWALL, TX 75087

JAGER STEPHEN & GENEVIEVE OBSON 1385 WHITE WATER LN ROCKWALL, TX 75087 CURRENT RESIDENT 1386 WHITE WATER LN ROCKWALL, TX 75087

BEATS DIANNA L 1387 CRESCENT COVE DR ROCKWALL, TX 75087

2017 R GAUNA & M CRUZ REVOCABLE TRUST 1390 BAY LINE DRIVE ROCKWALL, TX 75087 COLLINGS STEPHEN AND DENEA 1391 WHITE WATER LN ROCKWALL, TX 75087 TANTON CATHY 1392 WHITE WATER LANE ROCKWALL, TX 75087

SUDDUTH DEBBIE 1393 CRESCENT COVE DRIVE ROCKWALL, TX 75087 GARD JOSHUA AND SAMANTHA 1395 BAY LINE DR ROCKWALL, TX 75087 LOTT LAWRENCE L AND JEAN A 1401 BAY LINE DR ROCKWALL, TX 75087

ROGERS GENE FRANKLIN 1401 PALASADES COURT ROCKWALL, TX 75087 STALLCUP CHRISTOPHER AND ASHLEY 1402 MONTEGO COURT ROCKWALL, TX 75087 GARRETSON MICHAEL S & MELISSA A 1402 PALASADES COURT ROCKWALL, TX 75087

BENTLEY STEPHEN RAY & CLARISSE RENEE 1402 WHITE WATER LN ROCKWALL, TX 75087 HUDSON GAYLE AND CALVIN L JR 1403 CRESCENT COVE DR ROCKWALL, TX 75087 FAKE MARK C & KATHRYN K 1403 WHITE WATER LN ROCKWALL, TX 75087

HELIE ROBERT A AND MADELEINE B 1408 WHITE WATER LANE ROCKWALL, TX 75087 SAMFORD CHARLES T JR AND JESSICA D 1409 CRESCENT COVE DR ROCKWALL, TX 75087 MULLOWNEY PATRICK 1409 WHITE WATER LN ROCKWALL, TX 75087

MATHAI JOYCE 1414 WHITE WATER LN ROCKWALL, TX 75087 SHINDOLL LINDA J 1415 CRESCENT COVE DR ROCKWALL, TX 75087 DENNY READE EDWARD 1415 WHITE WATER LN ROCKWALL, TX 75087

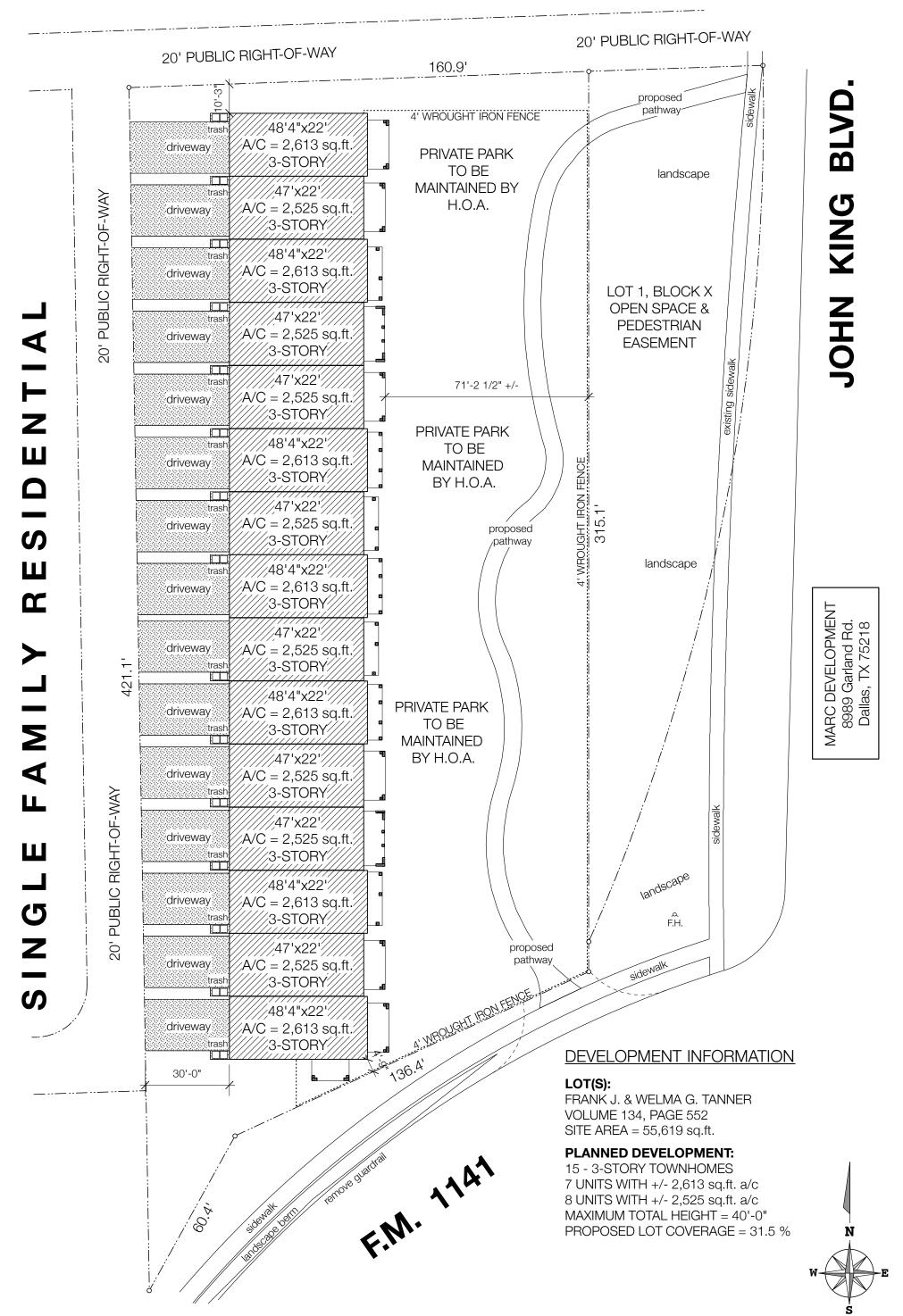
GAUVIN COLLEEN 1421 WHITE WATER LANE ROCKWALL, TX 75087 CURRENT RESIDENT 1451 FM1141 ROCKWALL, TX 75087 TANNER WILMA GRACE 1451 FM 1141 ROCKWALL, TX 75087 CARUTH RIDGE ESTATES HOMEOWNERS
ASSOCIATION INC
5757 ALPHA RD STE 680
DALLAS, TX 75240

CARUTH RIDGE ESTATES HOMEOWNERS
ASSOCIATION INC
5757 ALPHA RD STE 680
DALLAS, TX 75240

HOFFMAN STEVEN AND DANA 576 LUNE CT LELAND, NC 28451

CURRENT RESIDENT 927 FM1141 ROCKWALL, TX 75087 AMERICAN RESIDENTIAL LEASING COMPANY LLC
ATTN: PROPERTY TAX DEPARTMENT
AGOURA HILLS, CA 91301

SINGLE FAMILY RESIDENTIAL

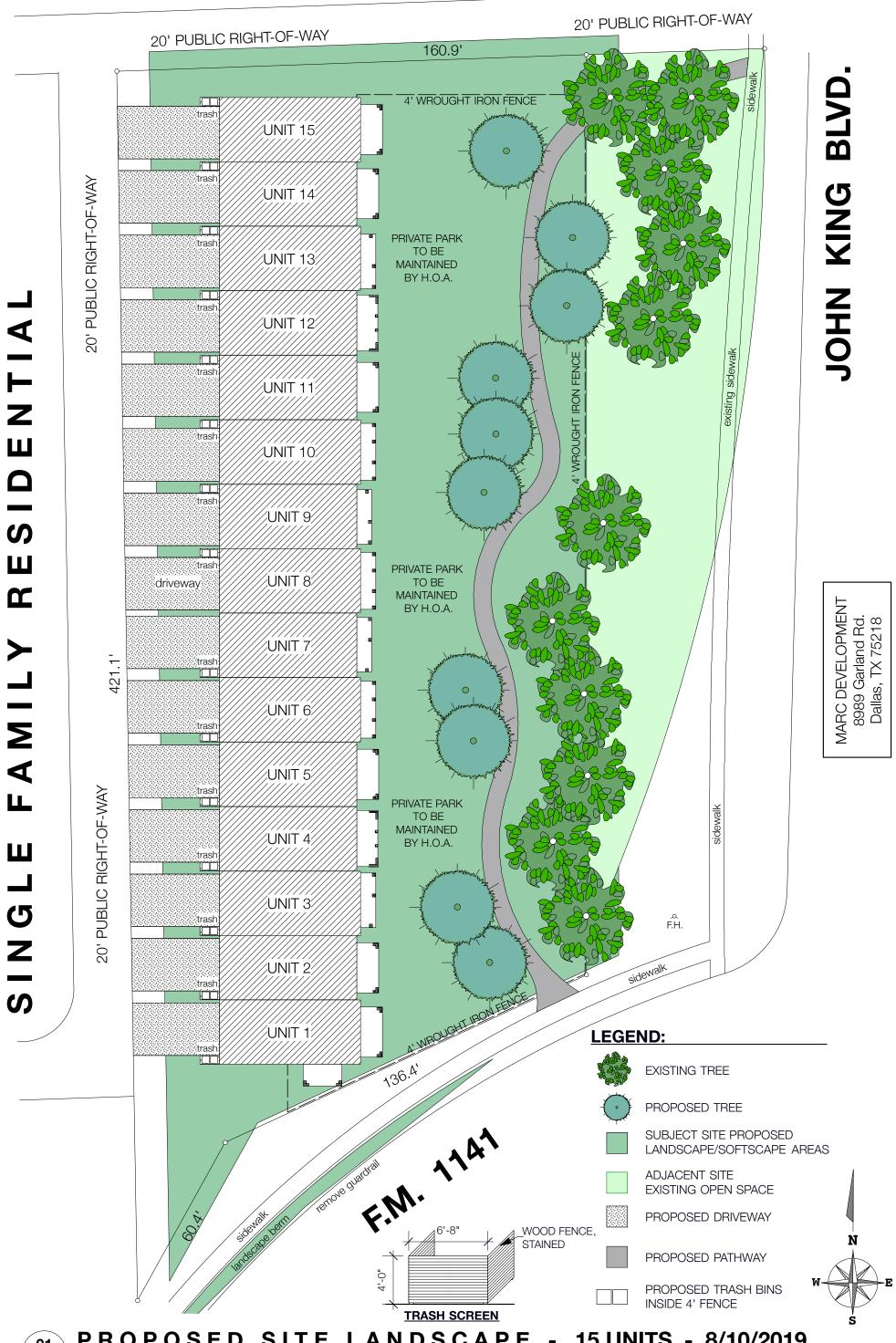


SITE PLAN - PROPOSED - 15 UNITS - 8/10/2019

1.00 Sca

Scale: 1" = 30'-0"

SINGLE FAMILY RESIDENTIAL



PROPOSED SITE LANDSCAPE - 15 UNITS - 8/10/2019 01

Scale: 1" = 30'-0" 1.00/

























SURVEY PLAT



BRIAN S. RHODES Registered Professional Land Surveyor (972) 475-8940

This is to certify that I have, this date, made a careful and accurate survey on the ground of property 1451 F.M. 1141 , in the city of ROCKWALL, ROCKWALL COUNTY Texas.

STATE OF TEXAS COUNTY OF ROCKWALL

BEING a 0.724 of an acre parcel of land situated in the Samuel S. McCurry Survey, Abstract No. 146, 1 1/2 miles northeast from the town of Rockwall, Texas, being a parcel of land conveyed to Bacil H. Tanner and Nelda R. Tanner, as recorded in Instrument No. 20150000016186 of the Official Public Records of Rockwall County, Texas, as shown on survey, and being more particularly described by metes and bounds as follows:

BEGINNING at a found 1/2-inch iron rod for corner on the northwesterly right-of-way line of Farm to Market (F.M.) 1141, being the southeast corner of a called Green Space in Caruth Lakes, Phase 6, an addition to the City of Rockwall, according to the plat thereof, recorded in Volume F. Page 259, of the Plat Records of Rockwall County, Texas, and being the southwest corner of said Tanner parcel;

THENCE North 01 degrees 22 minutes 19 seconds West, leaving said right-of-way, a distance of 272.25 feet to a found 3/8-inch iron rod for corner, being the southwest corner of a parcel of land conveyed to Frank J. Tanner and Wilma G. Tanner, as recorded in Volume 134, Page 552, of the Deed Records of Rockwall County, Texas;

THENCE North 88 degrees 07 minutes 18 seconds East, along the south line of said Tanner/134-552 parcel, a distance of 158.42 feet to a set 1/2-inch yellow-capped iron rod for corner, being on the west line of Lot 1, Block X, of said addition, being on the west right-of-way line of John King Boulevard:

THENCE South 00 degrees 13 minutes 40 seconds West, along said right-of-way, a distance of 166.19 feet to a found "X" cut in concrete for corner, being on the northwesterly right-of-way line of said F.M. 1141;

THENCE South 65 degrees 08 minutes 37 seconds West, along said right-of-way, a distance of 136.40 feet to a found 1/2-inch iron rod for corner;

THENCE continuing along said right-of-way. South 26 degrees 57 minutes 27 seconds West, a distance of 60.41 feet to a PLACE OF BEGINNING and containing 31,540 square feet or 0.724 of an acre of land.





THIS CERTIFICATION DOES NOT TAKE INTO CONSIDERATION ADDITIONAL FACTS THAT AN ACCURATE TITLE SEARCH AND OR EXAMINATION MIGHT DISCLOSE.

1529 E. I-30, STE. 106, GARLAND, TX 75043 - FRM REGISTRATION NO. 10194052 The plot hereon is true, correct, and accurate representation of the property as determined by survey, the lines and dimensions of said property being as indicated by the plat:

TITLE AND ABSTRACTING WORK FURNISHED BY JAMES TANNER

THERE ARE NO ENCROACHMENTS, CONFLICTS, OR PROTRUSIONS, EXCEPT AS SHOWN.

1" = 60" Scale: 1/22/2019 Date:

G. F. No.:

OR OTHER PARTIES SHALL BE AT THEIR RISK AND UNDERSIGNED IS NOT RESPONSIBLE TO OTHER FOR ANY LOSS RESULTING THEREFROM. THIS SURVEY WAS PERFORMED EXCLUSIVELY FOR JAMES TANNER

USE OF THIS SURVEY FOR ANY OTHER PURPOSE

103080 Job no.: Drawn by:

LEGEND CLLOS-CATED MON 800 SC UNLESS OTHERWISE NOTED





7/12/2019 LM

Project Plan Review History

Project Number Z2019-017

Project Name 1451 FM 1141 Type ZONING

Subtype REZONE Status Staff Review Owner TANNER, JAMES D

Applicant MARC DEVELOPMENT, LLC

Approved
Closed
Expired

Applied

Status

Site Address

City, State Zip

1451 FM1141 ROCKWALL, TX 75087

KWALL, TX 75087 Zoning

Subdivision Tract Block Lot No Parcel No General Plan

CARUTH LAKE PH 6 29 29 0146-0000-0029-00-0R

| Type of Review / Notes | Contact | Sent | Due | Received | Elapsed Status | Remarks | |
|------------------------|------------------|-----------|-----------|-----------|----------------|--------------|--|
| BUILDING | Russell McDowell | 7/12/2019 | 7/19/2019 | 8/20/2019 | 39 APPROVED | | |
| ENGINEERING | JEREMY WHITE | 7/12/2019 | 7/19/2019 | 8/21/2019 | 40 COMMENTS | See comments | |
| (8/21/2019 2·24 PM | 4 INANA) | | | | | | |

- Infrastructure Study required for Water and Wastewater systems for increase in density. Off site improvements may be required based on results of study.

- ** The following items are for your information for the site plan and engineering review.
- 4% Engineering Fees.
- Impact fees.
- Detention is required in Squabble Creek Watershed. (No Utilities allowed in detention easement)
- Must show all existing and proposed utilities.
- -8-inch dia. Water Line required along entire length of FM 1141. (Min 20' easement)
- Loop 8" Dia waterline in front of buildings from FM 1141 to John King.
- Individual water services and meters for each residents (No bull head services allowed)

Sanitary Sewer to be placed out in front of residents not in alley under pavement.

- Retaining walls 3' and over must be designed by an engineer. All retaining walls to be rock or stone face. No smooth concrete walls.
- Min easement is 20'. Water, sewer, and storm lines must have 10' of easement on both sides of the line.
- No Trees within 5' of Utilities
- Must meet all City Standards of Design and Construction.

FIRE Kevin Clark 7/12/2019 7/19/2019 8/22/2019 41 APPROVED See comments

| (8/22/2019 8:3 1. Fire sprinkler only. | • | all 1 & 2-family ho | mes exceed | ing 5,000ft2, a | and all tov | nhomes. Note tha | at this is provided to the applicant as information |
|--------------------------------------------------------------------------------------------------------------------------------------------------------------------------------------------------------------------------------------------------------------------------------------------------------------------------------------------------------------------------------------------------------------------------------------------------------------------------------------------------------------------------|--------------|---------------------|------------|-----------------|-------------|------------------|-----------------------------------------------------|
| 2. Approved, unobstructed fire department access (fire lanes) shall be provided such that all portions of the exterior of the building shall be within 150-feet (as the hose lays) of a fire lane and/or other approved fire apparatus access roadway. (Exception: The fire code official is authorized to increase the dimension of 150 feet (45 720 mm) where the building is equipped throughout with an approved automatic sprinkler system; or where there are not more than two Group R-3 or Group U occupancies.) | | | | | | | |
| PLANNING | Korey Brooks | 7/12/2019 | 7/19/2019 | 8/22/2019 | 41 | COMMENTS | Comments |

Received

Elapsed Status

Remarks

Type of Review / Notes Contact

Sent

Due

Project Reviews.rpt Page 2 of 3

Z2019-017; Zoning Change from AG to PD

Please address the following comments (M= Mandatory Comments; I = Informational Comments)

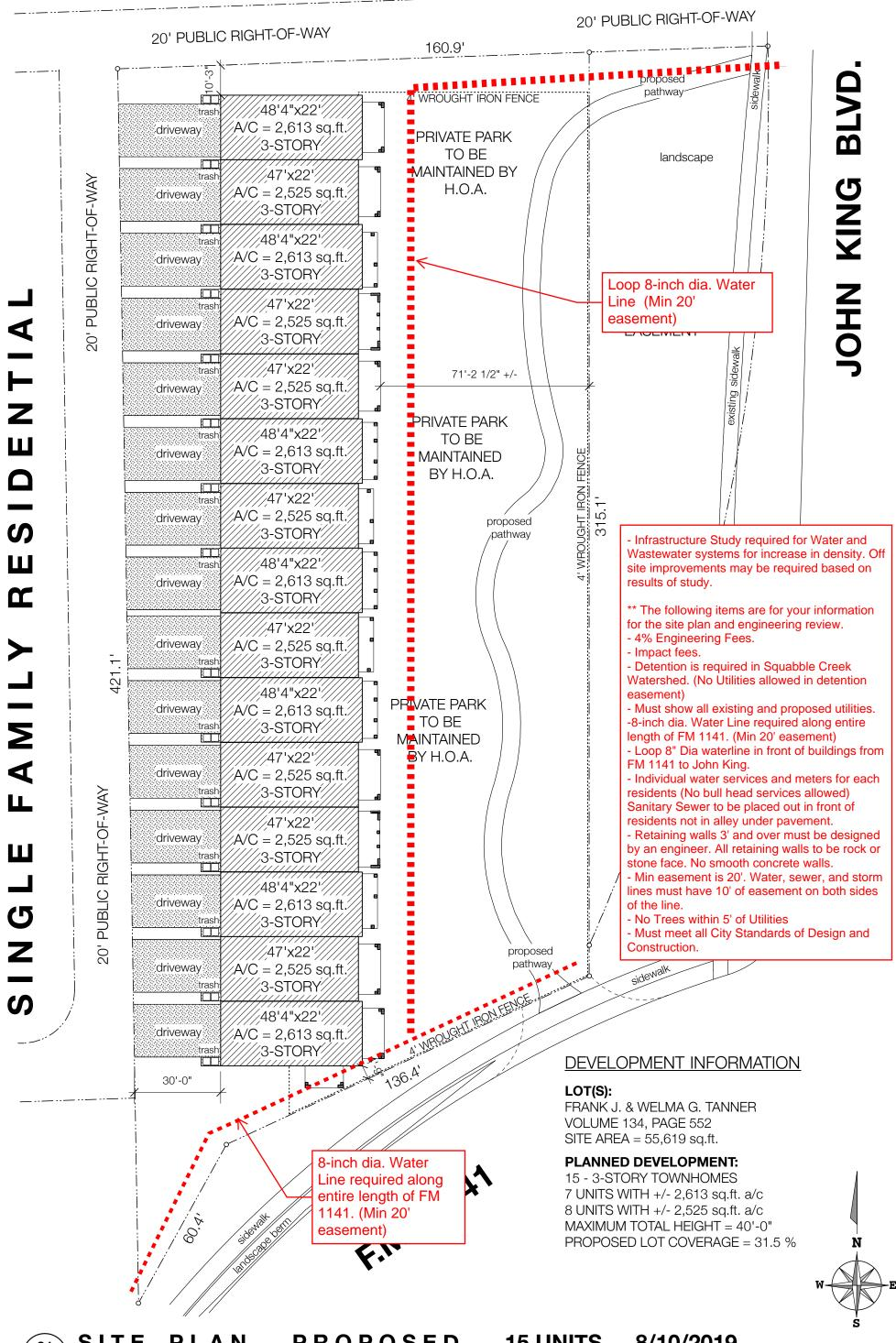
- I.1 This is a request by Lance Tyler of Marc Development, LLC for the approval of a zoning change from an Agricultural (AG) District to a Planned Development District for Two-Family (2F) District land uses to allow townhomes on a 1.27-acre tract of land identified as Tract 29 & 29-1 of the S. S. McCurry Survey, Abstract No. 146, City of Rockwall, Rockwall County, Texas, zoned Agricultural (AG) District, situated within the SH-205 By-Pass Overlay (SH-205 BY-OV) District, addressed as 1451 FM-1141.
- I.2 For questions or comments concerning this case please contact Korey Brooks in the Planning Department at (972) 772-6434 or email kbrooks@rockwall.com. M.3 For reference, include the case number (Z2019-017) in the lower right-hand corner of all pages on future submittals.
- I.4 This project is subject to all requirements stipulated by the Unified Development Code (UDC).
- M.5 In order to constitute a complete submittal all applications are required to provide the following elements: [1] concept plan, and [2] survey and legal description. This submittal is complete

M.6 Zoning Change.

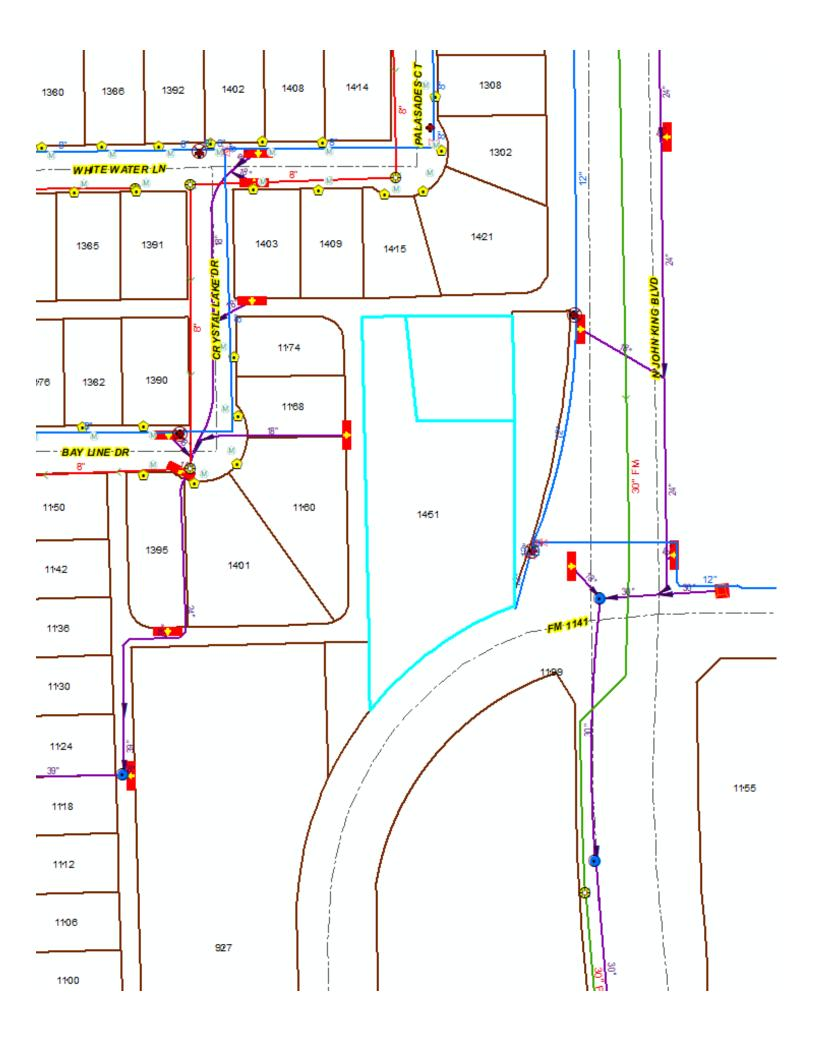
- 1) Please review the draft ordinance and provide comments to staff prior to the Planning and Zoning Meeting on September 10, 2019.
- Please specify if this will be on one (1) lot or individual lots.
- I.7 The OURHometown Vision 2040 Comprehensive Plan stipulates various goals for residential developments. The following aspects of the applicant's proposal do not conform to the stated goals of the City's plan, and could be revised -- per staff's recommendations -- to bring the project closer to conformance with the plan:
- (1) CH. 8; Section 2.04; Goal #1 | Policy #3 (Page 8-4). If approved to be used as an infill product adjacent to existing single-family homes, a townhome should incorporate similar development standards and materials as the adjacent housing. This is intended to create a product that is complementary and blends with the existing single-family homes.
- (2) CH. 8; Section 2.04; Goal #1 | Policy #4 (Page 8-4). Niche parking should be provided adjacent to the street in the front of any townhome developments to provide sufficient visitor parking.
- (3) CH. 8; Section 2.04; Goal #1 | Policy #4 (Page 8-4). When more than ten (10) units are proposed, townhome developments should be highly amenitized and incorporate a mix of lifestyle amenities that can justify the density of the development, and provide these residents with similar level of amenities that are enjoyed in a master planned communities.
- I.8 Please note that failure to address all comments provided by staff by 5:00 PM on September 4, 2019 will result in the automatic denial of the case on the grounds of an incomplete submittal. No refund will be given for cases that are denied due to an incomplete submittal, and a new application and fee will be required to resubmit the case.
- 1.9 Staff has identified the aforementioned items necessary to continue the submittal process. Please make these revisions and corrections, and provide any additional information that is requested. Revisions for this case will be due on September 4, 2019; The Planning and Zoning Worksession is August 27, 2019 and the Planning & Zoning Meeting is September 10, 2019.

Project Reviews.rpt Page 3 of 3


SINGLE FAMILY RESIDENTIAL



PLAN - PROPOSED - 15 UNITS - 8/10/2019 Scale: 1" = 30'-0"



SINGLE FAMILY RESIDENTIAL



PROPOSED SITE LANDSCAPE - 15 UNITS - 8/10/2019 01

Scale: 1" = 30'-0" 1.00/



SURVEY PLAT



BRIAN S. RHODES Registered Professional Land Surveyor (972) 475-8940

This is to certify that I have, this date, made a careful and accurate survey on the ground of property 1451 F.M. 1141 , in the city of ROCKWALL, ROCKWALL COUNTY Texas.

STATE OF TEXAS COUNTY OF ROCKWALL

BEING a 0.724 of an acre parcel of land situated in the Samuel S. McCurry Survey, Abstract No. 146, 1 1/2 miles northeast from the town of Rockwall, Texas, being a parcel of land conveyed to Bacil H. Tanner and Nelda R. Tanner, as recorded in Instrument No. 20150000016186 of the Official Public Records of Rockwall County, Texas, as shown on survey, and being more particularly described by metes and bounds as follows:

BEGINNING at a found 1/2-inch iron rod for corner on the northwesterly right-of-way line of Farm to Market (F.M.) 1141, being the southeast corner of a called Green Space in Caruth Lakes, Phase 6, an addition to the City of Rockwall, according to the plat thereof, recorded in Volume F. Page 259, of the Plat Records of Rockwall County, Texas, and being the southwest corner of said Tanner parcel;

THENCE North 01 degrees 22 minutes 19 seconds West, leaving said right-of-way, a distance of 272.25 feet to a found 3/8-inch iron rod for corner, being the southwest corner of a parcel of land conveyed to Frank J. Tanner and Wilma G. Tanner, as recorded in Volume 134, Page 552, of the Deed Records of Rockwall County, Texas;

THENCE North 88 degrees 07 minutes 18 seconds East, along the south line of said Tanner/134-552 parcel, a distance of 158.42 feet to a set 1/2-inch yellow-capped iron rod for corner, being on the west line of Lot 1, Block X, of said addition, being on the west right-of-way line of John King Boulevard:

THENCE South 00 degrees 13 minutes 40 seconds West, along said right-of-way, a distance of 166.19 feet to a found "X" cut in concrete for corner, being on the northwesterly right-of-way line of said F.M. 1141;

THENCE South 65 degrees 08 minutes 37 seconds West, along said right-of-way, a distance of 136.40 feet to a found 1/2-inch iron rod for corner;

THENCE continuing along said right-of-way. South 26 degrees 57 minutes 27 seconds West, a distance of 60.41 feet to a PLACE OF BEGINNING and containing 31,540 square feet or 0.724 of an acre of land.





THIS CERTIFICATION DOES NOT TAKE INTO CONSIDERATION ADDITIONAL FACTS THAT AN ACCURATE TITLE SEARCH AND OR EXAMINATION MIGHT DISCLOSE.

1529 E. I-30, STE. 106, GARLAND, TX 75043 - FRM REGISTRATION NO. 10194052 The plot hereon is true, correct, and accurate representation of the property as determined by survey, the lines and dimensions of said property being as indicated by the plat:

TITLE AND ABSTRACTING WORK FURNISHED BY JAMES TANNER

THERE ARE NO ENCROACHMENTS, CONFLICTS, OR PROTRUSIONS, EXCEPT AS SHOWN.

1" = 60" Scale: 1/22/2019 Date:

G. F. No.:


OR OTHER PARTIES SHALL BE AT THEIR RISK AND UNDERSIGNED IS NOT RESPONSIBLE TO OTHER FOR ANY LOSS RESULTING THEREFROM. THIS SURVEY WAS PERFORMED EXCLUSIVELY FOR JAMES TANNER

USE OF THIS SURVEY FOR ANY OTHER PURPOSE

103080 Job no.: Drawn by:

LEGEND CLLOS-CATED MON 800 SC UNLESS OTHERWISE NOTED








Planning & Zoning Department 385 S. Goliad Street Rockwall, Texas 75032 (P): (972) 771-7745 (W): www.rockwall.com The City of Rockwall GIS maps are continually under development and therefore subject to change without notice. While we endeavor to provide timely and accurate information, we make no guarantees. The City of Rockwall makes no warranty, express or implied, including warranties of merchantability and fitness for a particular purpose. Use of the information is the sole responsibility of the user.





Planning & Zoning Department 385 S. Goliad Street Rockwall, Texas 75087 (P): (972) 771-7745 (W): www.rockwall.com The City of Rockwall GIS maps are continually under development and therefore subject to change without notice. While we endeavor to provide timely and accurate information, we make no guarantees. The City of Rockwall makes no warranty, express or implied, including warranties of merchantability and fitness for a particular purpose. Use of the information is the sole responsibility of the user.





Case Number: Z2019-017

Case Name: Zoning Change (AG to PD)


Case Type: Zoning

Zoning: Agricultural (AG) District

Case Address: 1451 FM-1141

Date Created: 8/20/2019


For Questions on this Case Call (972) 771-7745





Planning & Zoning Department 385 S. Goliad Street Rockwall, Texas 75087 (P): (972) 771-7745 (W): www.rockwall.com The City of Rockwall GIS maps are continually under development and therefore subject to change without notice. While we endeavor to provide timely and accurate information, we make no guarantees. The City of Rockwall makes no warranty, express or implied, including warranties of merchantability and fitness for a particular purpose. Use of the information is the sole responsibility of the user.





Case Number: Z2019-017

Case Name: Zoning Change (AG to PD)


Case Type: Zoning

Zoning: Agricultural (AG) District

Case Address: 1451 FM-1141

Date Created: 8/20/2019

For Questions on this Case Call (972) 771-7745



TANNER BACIL H AND NELDA R 1004 NORTH HARRISON WEST, TX 76691 SHIPP DARLA JUNE & STANLEY JOE 1092 HIDDEN LAKES WAY ROCKWALL, TX 75087 SEE BETTY 110 WESTMINISTER ROCKWALL, TX 75032

GILPIN THOMAS K & ANGELA J 1100 HIDDEN LAKES WAY ROCKWALL, TX 75087 CURRENT RESIDENT 1106 HIDDEN LAKES WAY ROCKWALL, TX 75087 CONFIDENTIAL 1112 HIDDEN LAKES WAY ROCKWALL, TX 75087

ROWE LORI A 1118 HIDDEN LAKES WAY ROCKWALL, TX 75087 LARSEN RALPH & MARY ANN 1124 HIDDEN LAKES WAY ROCKWALL, TX 75087 WHISENHUNT KENNETH AND JUDY 1130 HIDDEN LAKES WAY ROCKWALL, TX 75087

RUTHERFORD JESSICA R AND 1136 HIDDEN LAKES WAY ROCKWALL, TX 75087 ROJAS CARLOS 1142 HIDDEN LAKES WAY ROCKWALL, TX 75087 MARTINEZ AUGUSTINE 1150 HIDDEN LAKES WAY ROCKWALL, TX 75087

CONFIDENTIAL 1160 CRYSTAL LAKE DRIVE ROCKWALL, TX 75087 BAUGH MELVA Y 1168 CRYSTAL LAKE DR ROCKWALL, TX 75087 LAHAIR JOHN & NEALY 1174 CRYSTAL LAKE DR ROCKWALL, TX 75087

DEWBRE JUSTIN JOEL AND CHERYL CHRISTINE 1261 HIGHBLUFF LN ROCKWALL, TX 75087 KIERNAN KEVIN & KIMBERLY 1262 BLUE BROOK DRIVE ROCKWALL, TX 75087 HARVEY DERICK AND 1266 HIGHBLUFF LN ROCKWALL, TX 75087

LOSS RYAN AND LINDSEY 1274 BAY LINE DR ROCKWALL, TX 75087 SAVAGE CHRISTINA B AND 1275 BAY LINE DRIVE ROCKWALL, TX 75087 WHITTINGTON RANDALL S & CHRISTINA L 1302 PALASADES COURT ROCKWALL, TX 75087

JUAREZ ANALISA MARIE 1308 PALASADES COURT ROCKWALL, TX 75087 AVENDANO JOSE GREGORIO AND NEREIDA E 1314 PALASADES CT ROCKWALL, TX 75087 SCHEUMANN DONALD E & TERESA A 1324 PALASADES COURT ROCKWALL, TX 75087

BRUNER KURT & OLIVIA 1362 PETALUMA DR ROCKWALL, TX 75087 BALTHROP PAUL JAY AND VALERIE ANN BAKER
BALTHROP
1367 WHITE WATER LANE
ROCKWALL, TX 75087

FONTENOT THOMAS J & PATRICIA ANN 1368 WHITE WATER LN ROCKWALL, TX 75087

IVY FONDA & BARRY 1370 BAY LINE DRIVE ROCKWALL, TX 75087 ROBINSON JACK K JR & MADONNA M 1373 WHITE WATER LANE ROCKWALL, TX 75087 HILL JASON C & NICOLE L 1374 WHITE WATER LANE ROCKWALL, TX 75087 SHARRETT BRIAN AND MARGO 1375 CRESCENT COVE DR ROCKWALL, TX 75087 STIVER BRANDON LEE AND KIMBERLY MAY 1376 BAY LINE DR ROCKWALL, TX 75087 STEINBERG CORY 1379 WHITE WATER LANE ROCKWALL, TX 75087

MORRIS BRADY LEE AND MARCELLA 1380 WHITE WATER LN ROCKWALL, TX 75087 ALLEN FAMILY TRUST, ALBERT FREDERICK &
1381 CRESCENT COVE DR
ROCKWALL, TX 75087

LAMPTEY REBECCA A AND NII LANTE 1382 BAY LINE DRIVE ROCKWALL, TX 75087

JAGER STEPHEN & GENEVIEVE OBSON 1385 WHITE WATER LN ROCKWALL, TX 75087 CURRENT RESIDENT 1386 WHITE WATER LN ROCKWALL, TX 75087

BEATS DIANNA L 1387 CRESCENT COVE DR ROCKWALL, TX 75087

2017 R GAUNA & M CRUZ REVOCABLE TRUST 1390 BAY LINE DRIVE ROCKWALL, TX 75087 COLLINGS STEPHEN AND DENEA 1391 WHITE WATER LN ROCKWALL, TX 75087 TANTON CATHY 1392 WHITE WATER LANE ROCKWALL, TX 75087

SUDDUTH DEBBIE 1393 CRESCENT COVE DRIVE ROCKWALL, TX 75087 GARD JOSHUA AND SAMANTHA 1395 BAY LINE DR ROCKWALL, TX 75087 LOTT LAWRENCE L AND JEAN A 1401 BAY LINE DR ROCKWALL, TX 75087

ROGERS GENE FRANKLIN 1401 PALASADES COURT ROCKWALL, TX 75087 STALLCUP CHRISTOPHER AND ASHLEY 1402 MONTEGO COURT ROCKWALL, TX 75087 GARRETSON MICHAEL S & MELISSA A 1402 PALASADES COURT ROCKWALL, TX 75087

BENTLEY STEPHEN RAY & CLARISSE RENEE 1402 WHITE WATER LN ROCKWALL, TX 75087 HUDSON GAYLE AND CALVIN L JR 1403 CRESCENT COVE DR ROCKWALL, TX 75087 FAKE MARK C & KATHRYN K 1403 WHITE WATER LN ROCKWALL, TX 75087

HELIE ROBERT A AND MADELEINE B 1408 WHITE WATER LANE ROCKWALL, TX 75087 SAMFORD CHARLES T JR AND JESSICA D 1409 CRESCENT COVE DR ROCKWALL, TX 75087 MULLOWNEY PATRICK 1409 WHITE WATER LN ROCKWALL, TX 75087

MATHAI JOYCE 1414 WHITE WATER LN ROCKWALL, TX 75087 SHINDOLL LINDA J 1415 CRESCENT COVE DR ROCKWALL, TX 75087 DENNY READE EDWARD 1415 WHITE WATER LN ROCKWALL, TX 75087


GAUVIN COLLEEN 1421 WHITE WATER LANE ROCKWALL, TX 75087 CURRENT RESIDENT 1451 FM1141 ROCKWALL, TX 75087 TANNER WILMA GRACE 1451 FM 1141 ROCKWALL, TX 75087 CARUTH RIDGE ESTATES HOMEOWNERS
ASSOCIATION INC
5757 ALPHA RD STE 680
DALLAS, TX 75240

CARUTH RIDGE ESTATES HOMEOWNERS
ASSOCIATION INC
5757 ALPHA RD STE 680
DALLAS, TX 75240

HOFFMAN STEVEN AND DANA 576 LUNE CT LELAND, NC 28451

CURRENT RESIDENT 927 FM1141 ROCKWALL, TX 75087 AMERICAN RESIDENTIAL LEASING COMPANY LLC
ATTN: PROPERTY TAX DEPARTMENT
AGOURA HILLS, CA 91301

SINGLE FAMILY RESIDENTIAL




SITE PLAN - PROPOSED - 15 UNITS - 8/10/2019

1.00 Sca

Scale: 1" = 30'-0"

SINGLE FAMILY RESIDENTIAL



PROPOSED SITE LANDSCAPE - 15 UNITS - 8/10/2019 01

Scale: 1" = 30'-0" 1.00/

























SURVEY PLAT



BRIAN S. RHODES Registered Professional Land Surveyor (972) 475-8940

This is to certify that I have, this date, made a careful and accurate survey on the ground of property 1451 F.M. 1141 , in the city of ROCKWALL, ROCKWALL COUNTY Texas.

STATE OF TEXAS COUNTY OF ROCKWALL

BEING a 0.724 of an acre parcel of land situated in the Samuel S. McCurry Survey, Abstract No. 146, 1 1/2 miles northeast from the town of Rockwall, Texas, being a parcel of land conveyed to Bacil H. Tanner and Nelda R. Tanner, as recorded in Instrument No. 20150000016186 of the Official Public Records of Rockwall County, Texas, as shown on survey, and being more particularly described by metes and bounds as follows:

BEGINNING at a found 1/2-inch iron rod for corner on the northwesterly right-of-way line of Farm to Market (F.M.) 1141, being the southeast corner of a called Green Space in Caruth Lakes, Phase 6, an addition to the City of Rockwall, according to the plat thereof, recorded in Volume F. Page 259, of the Plat Records of Rockwall County, Texas, and being the southwest corner of said Tanner parcel;

THENCE North 01 degrees 22 minutes 19 seconds West, leaving said right-of-way, a distance of 272.25 feet to a found 3/8-inch iron rod for corner, being the southwest corner of a parcel of land conveyed to Frank J. Tanner and Wilma G. Tanner, as recorded in Volume 134, Page 552, of the Deed Records of Rockwall County, Texas;

THENCE North 88 degrees 07 minutes 18 seconds East, along the south line of said Tanner/134-552 parcel, a distance of 158.42 feet to a set 1/2-inch yellow-capped iron rod for corner, being on the west line of Lot 1, Block X, of said addition, being on the west right-of-way line of John King Boulevard:

THENCE South 00 degrees 13 minutes 40 seconds West, along said right-of-way, a distance of 166.19 feet to a found "X" cut in concrete for corner, being on the northwesterly right-of-way line of said F.M. 1141;

THENCE South 65 degrees 08 minutes 37 seconds West, along said right-of-way, a distance of 136.40 feet to a found 1/2-inch iron rod for corner,

THENCE continuing along said right-of-way. South 26 degrees 57 minutes 27 seconds West, a distance of 60.41 feet to a PLACE OF BEGINNING and containing 31,540 square feet or 0.724 of an acre of land.





THIS CERTIFICATION DOES NOT TAKE INTO CONSIDERATION ADDITIONAL FACTS THAT AN ACCURATE TITLE SEARCH AND OR EXAMINATION MIGHT DISCLOSE.

1529 E. I-30, STE. 106, GARLAND, TX 75043 - FRM REGISTRATION NO. 10194052 The plot hereon is true, correct, and accurate representation of the property as determined by survey, the lines and dimensions of said property being as indicated by the plat:

TITLE AND ABSTRACTING WORK FURNISHED BY JAMES TANNER

THERE ARE NO ENCROACHMENTS, CONFLICTS, OR PROTRUSIONS, EXCEPT AS SHOWN.

1" = 60" Scale: 1/22/2019 Date:

G. F. No.:

OR OTHER PARTIES SHALL BE AT THEIR RISK AND UNDERSIGNED IS NOT RESPONSIBLE TO OTHER FOR ANY LOSS RESULTING THEREFROM. THIS SURVEY WAS PERFORMED EXCLUSIVELY FOR JAMES TANNER

USE OF THIS SURVEY FOR ANY OTHER PURPOSE

103080 Job no.: Drawn by:

LEGEND CLLOS-CATED MON 800 SC UNLESS OTHERWISE NOTED





PHONE: (972) 771-7745 • EMAIL: PLANNING@ROCKWALL.COM

TO: Planning and Zoning Commission

DATE: September 10, 2019

APPLICANT: Lance Tyler; Marc Development, LLC

CASE NUMBER: Z2019-017; Zoning Change (AG to PD)

SUMMARY

Hold a public hearing to discuss and consider a request by Lance Tyler of Marc Development, LLC for the approval of a zoning change from an Agricultural (AG) District to a Planned Development District for Residential-Office (RO) District land uses to allow townhomes on a 1.27-acre tract of land identified as Tract 29 & 29-1 of the S. S. McCurry Survey, Abstract No. 146, City of Rockwall, Rockwall County, Texas, zoned Agricultural (AG) District, situated within the SH-205 By-Pass Overlay (SH-205 BY-OV) District, addressed as 1451 FM-1141, and take any action necessary.

BACKGROUND

The subject property was annexed on February 6, 1961 by *Ordinance No. 60-01*. At the time of annexation, the subject property was zoned Agricultural (AG) District. Currently situated on the subject property is a 2,176 SF single-family home, which -- according to the Rockwall Central Appraisal District -- was constructed in 1971.

PURPOSE

The applicant -- Lance Tyler with Marc Development, LLC -- is requesting to change the zoning of the subject property from an Agricultural (AG) District to a Planned Development (PD) District for Residential-Office (RO) District land uses for the purpose of constructing 12 townhomes.

ADJACENT LAND USES AND ACCESS

The subject property is addressed as 1451 FM-1141. The land uses adjacent to the subject property are as follows:

North: Directly north of the subject property is Phase 6 of the Caruth Lakes Subdivision, which consists of 158 single-family residential homes. Beyond this are Phases 7A & 7B of the Caruth Lakes Subdivision, which consists of 86 single-family residential homes. These areas are zoned Planned Development District 5 (PD-5) for single-family residential land uses.

South: Directly south of the subject property is FM-1141, which is identified as a Minor Collector on the City's Master Thoroughfare Plan. South of this thoroughfare is a 6.702-acre tract of land (i.e. Tract 9 & 9-01 of the M. B. Jones Survey, Abstract No. 122) and a 1.837-acre tract of land zoned Agricultural (AG) District.

<u>East</u>: Directly east of the subject property is a 0.272-acre parcel of land (*i.e.* Lot 1, Block X, Caruth Lake, Phase 6) that is owned by the Caruth Ridge Estates Homeowners Association and zoned Planned Development District 5 (PD-5). Beyond this is John King Boulevard, which is identified as a P6D (*Principle Arterial*, six [6] lane, divided roadway) on the City's Master

Thoroughfare Plan. This roadway delineates the city limits of the City of Rockwall in this area.

<u>West</u>.

Directly west of the subject property is Phase 6 of the Caruth Lakes Subdivision, which consists of 158 single-family residential homes. This area is zoned Planned Development District 5 (PD-5) for single-family residential land uses. Beyond this is a 106.866-acre tract of land (*i.e. Tract 14-1 of the S. S. McCurry Survey, Abstract No. 146*). This tract of land is zoned Planned Development District 5 (PD-5) and is part of the Lakes of Squabble Creek Park.

CHARACTERISTICS OF THE REQUEST

The proposed development will consist of 12 townhomes (*laid out as two (2) groups of six (6) homes*) and a private park/open space. The development will incorporate approximately 64% open space, and will have a density of <u>9.45</u> units per gross acre. The proposed townhomes will be constructed utilizing a *Neo-Traditional* architecture style and utilize a combination of brick and cementitious lap siding (*e.g. Hardy Board*). The homes will incorporate front porches, rear facing garages, and utilize extended driveways (*i.e. a minimum of 40-feet in length*) to accommodate guest parking. The applicant has stated that the purposed 40-foot long driveway can accommodate up to four (4) vehicles and that with the garage parking each unit will have a total of six (6) parking spaces for vehicles. The garages will be accessible via an existing 20-foot public right-of-way that is accessible through Phase 6 of the Caruth Lakes Subdivision, and that serves as an alleyway for seven (7) single-family homes. According to the applicant, each home will be a maximum of two (2) stories in height and be a minimum of 2,000 SF in size. The front and rear building elevations will not repeat without at least two (2) intervening homes of differing appearance (*i.e. front encroachment layout, primary materials, roof type and layout, or articulation of the front façade*).

According to the concept plan submitted by the applicant the private park will include amenities such as benches, bike racks, and a trail that will meander through the development and connect to the existing sidewalk adjacent to John King Boulevard. The private park will be maintained by the Homeowner's Association (HOA), will be located in the front of the homes, and will include a pedestrian rest area that connects to FM-1141. This area will include a wrought iron fence that will be four (4) feet in height. A emergency access lane will be accessible from FM-1141 and will utilize bollards to prohibit motorvehicle access. This area will incorporate upgraded pavement and decorative brick pavers. In addition, the private park area will be directly adjacent to a property owned by the Caruth Ridge Estates Homeowner's Association (HOA) and which is undevelopable. This means that the townhomes will be setback a minimum of ~120-feet from John King Boulevard. The proposed Planned Development District (PD) will be subject to the land uses and requirements stipulated for the Residential-Office (RO) District unless specifically called out in the Planned Development District (PD) ordinance. A summary of the proposed development is as follows:

Density and Dimensional Requirements

| Minimum Lot Width (1) | 24' |
|---------------------------------------------------------|----------|
| Minimum Lot Depth | 75' |
| Minimum Lot Area | 1,800 SF |
| Minimum Front Yard Setback ^{(2) & (5)} | 5' |
| Minimum Side Yard Setback (2) | 0'/10' |
| Minimum Length of Driveway Pavement | 40' |
| Maximum Height ⁽³⁾ | 36' |
| Minimum Rear Yard Setback (2) & (4) | 20' |
| Minimum Area/Dwelling Unit (SF) [Air Conditioned Space] | 2,000 SF |
| Maximum Lot Coverage | 75% |
| Permitted Encroachment in Required Setbacks (5) | Yes |

General Notes:

- 1: The minimum lot width shall be measured at the Front Yard Building Setback.
- ²: No townhome shall be constructed closer than 30-feet from FM-1141 or the northern property line.
- 3: The Maximum Height shall be measured to the eave or top plate (whichever is greater) of the single-family home.
- 4: As measured from the rear yard property line.
- ⁵: Sunrooms, porches, stoops, bay windows, balconies, masonry clad chimney, eaves, and similar architectural features may encroach beyond the *Front Yard Building Setback* by up to ten (10) feet for a property; however, the encroachment shall not exceed five (5) feet on side yard setbacks (adjacent to a street) and shall not encroach into public right-of-way. A sunroom is an enclosed room no more than 15-feet in width that has glass on at least 50% of each of the encroaching faces.
- 6: A minimum of a ten (10) foot separation between detached buildings shall be required.

INFRASTRUCTURE

In order to develop the subject property as shown on the concept plan, the applicant will be required to provide drainage and detention on the property to prevent increasing the stormwater run-off in the Squabble Creek Watershed. Additionally, an eight (8) inch water line will be required to be installed along the entire length of the property line adjacent to FM-1141 and each home will be required to have an individual water meter. With regard to sanitary sewer, the applicant will need to perform an Infrastructure Study and decide if the sanitary sewer will connect [1] to the existing subdivision through the alleyway, or [2] down FM-1141 to Waters Edge Drive. Regardless, the sanitary sewer line will need to be a minimum of an eight (8) inch pipe and meet all applicable City standards.

CONFORMANCE WITH THE CITY'S CODES

According to Subsection 4.2, Residential Office (R-O) District, of Section 5, Commercial Districts, of Article V, District Development Standards, of the Unified Development Code (UDC), the Residential Office (R-O) District is "...a zoning district intended to recognize the existence of older residential areas of the city where larger houses have been or can be converted from single-family uses to low-intensity office uses in order to extend the economic life of these structures...". The UDC goes on the states that a Residential Office (R-O) District should have principle access to major or secondary thoroughfares and serves as a transition between high intensity, non-residential areas to lower intensity residential areas. In this case, the applicant is proposing a new townhome development, which according to the Unified Development Code (UDC) is a land use that is only permitted in the Residential-Office (RO), Multi-Family 14 (MF-14) and Downtown (DT) Districts. Based on this limitation staff tied the Planned Development District ordinance to the Residential-Office (RO) District as this district is the most restrictive and most appropriate district considering the subject property's adjacencies. Additionally, this development does seem to serve as a transition from the proposed higher intensity general retail land uses to the south and east of the subject property to the lower intensity single-family residential land uses to the north and west of the subject property.

CONFORMANCE WITH OURHOMETOWN VISION 2040 COMPREHENSIVE PLAN

According to the OURHometown Vision 2040 Comprehensive Plan, the subject property is designated for *Medium Density Residential* land uses and is situated within the *Northwest Residential District*. The plan designates *Medium Density Residential* as a land use category that consists of residential subdivisions that are greater than 2½ units per gross acre, but not higher than three (3) units per gross acre. In this case, the applicant's proposed density of <u>9.45</u> units per gross acre is more characteristic of the *High Density Residential* land use designation, which is defined as any development exceed 3½ units per gross acre. This means that if the Planning and Zoning Commission and City Council approve this Planned Development (PD) District, the Future Land Use Plan will need to be amended to reflect a *High Density Residential* designation for the subject property. This has been added as a conditional of approval for this case.

Looking at the <u>Northwest Residential District</u>, the district is largely developed with medium-density residential subdivisions; however, it also contains a combination of commercial/retail, parks and open space, public, and quasi-public land uses. In this case, the applicant is proposing to develop the site

with 12 townhomes and incorporate open space, a pedestrian trail, and other park amenities such as benches and bike racks. According to the *District Strategies* associated with the *Northwest Residential District* a ten (10) foot hike/bike trail should be incorporated along John King Boulevard with rest stops and signage. In this case, the subject property does not have direct frontage on John King Boulevard; however, the proposed the open space, trail, and park amenities appear to complement the existing trail system along John King Boulevard.

With regard to the residential policies outlined in the OURHometown Vision 2040 Comprehensive Plan, townhomes developments that are proposed as infill development adjacent to existing single-family homes should incorporate similar development standards and materials as the adjacent housing in order to create a product that is complementary and blends with the existing single-family homes. Niche parking should be provided adjacent to the street in the front of any townhome developments to provide sufficient visitor parking. When more than ten (10) units are proposed, townhome developments should be highly amenitized and incorporate a mix of lifestyle amenities that can justify the density of the development, and provide these residents with similar levels of amenities that are enjoyed in a typical master planned community. In this case, the applicant's intent is to blend the development with the adjacent neighborhood by utilizing similar exterior materials and articulation. The applicant is not proposing to incorporate niche parking; however, the applicant's intent is to provide a minimum of a 40foot driveway to accommodate guest parking. With regard to amenities, the submitted concept plan is proposing to incorporate a park that includes amenities such as a bike racks, bench seating, landscape pavers, and a bike path. The park will include berms and increased landscaping, and a wrought iron fence. In this case, the Planning and Zoning Commission and City Council will need to establish if the development [1] blends with the adjacent single-family development, and [2] if the proposed amenity package is sufficiently scaled to provide similar amenities as larger master planned communities.


NOTIFICATIONS

On August 31, 2019, staff sent 75 notices to property owners and occupants within 500-feet of the subject property. Staff also notified the Caruth Lakes Homeowner's Association (HOA), which is the only HOA/Neighborhood Association within 1,500-feet of the subject property and participating in the Neighborhood Notification Program. At the time this report was written, staff had received 15 emails and two (2) notices6 in opposition of this request.

CONDITIONS OF APPROVAL

If the Planning and Zoning Commission chooses to recommend approval of the applicant's request then staff would propose the following conditions of approval:

- 1) By approving this zoning change, the City Council will effectively be approving changes to the Comprehensive Plan and Future Land Use Map. Specifically, this will change the designation of the subject property from a <u>Medium Density Residential</u> designation to a <u>High Density Residential</u> designation; and,
- 2) Any construction resulting from the approval of this zoning change shall conform to the requirements set forth by the Unified Development Code (UDC), the International Building Code (IBC), the Rockwall Municipal Code of Ordinances, city adopted engineering and fire codes and with all other applicable regulatory requirements administered and/or enforced by the state and federal government.





City of Rockwall

Planning & Zoning Department 385 S. Goliad Street Rockwall, Texas 75032 (P): (972) 771-7745 (W): www.rockwall.com The City of Rockwall GIS maps are continually under development and therefore subject to change without notice. While we endeavor to provide timely and accurate information, we make no guarantees. The City of Rockwall makes no warranty, express or implied, including warranties of merchantability and fitness for a particular purpose. Use of the information is the sole responsibility of the user.

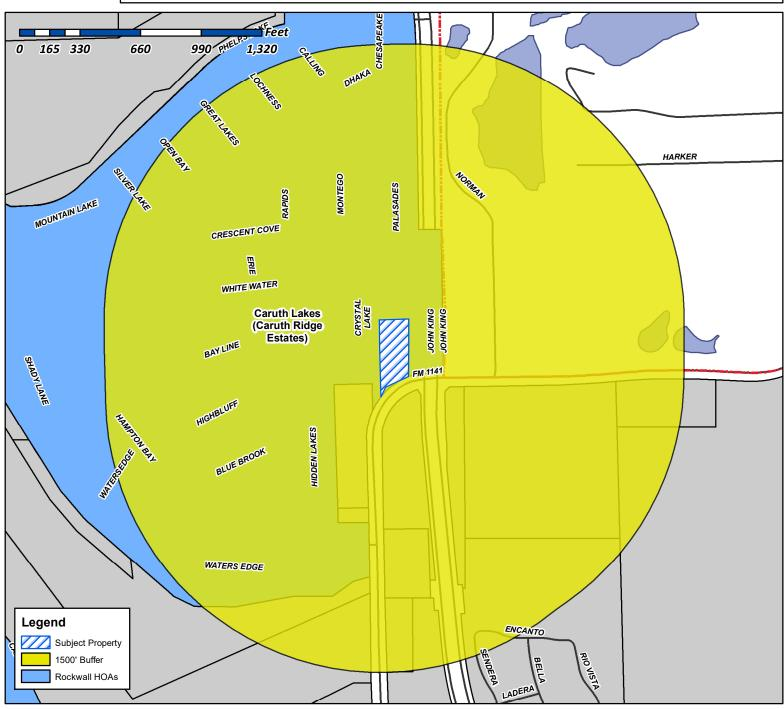




City of Rockwall

Planning & Zoning Department 385 S. Goliad Street Rockwall, Texas 75087 (P): (972) 771-7745 (W): www.rockwall.com The City of Rockwall GIS maps are continually under development and therefore subject to change without notice. While we endeavor to provide timely and accurate information, we make no guarantees. The City of Rockwall makes no warranty, express or implied, including warranties of merchantability and fitness for a particular purpose. Use of the information is the sole responsibility of the user.





Case Number: Z2019-017

Case Name: Zoning Change (AG to PD)

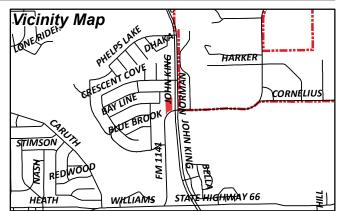
Case Type: Zoning

Zoning: Agricultural (AG) District

Case Address: 1451 FM-1141

Date Created: 8/20/2019

For Questions on this Case Call (972) 771-7745



From: Morales, Laura

To: Cc:

Miller, Ryan; Gonzales, David; Brooks, Korey

Subject: Neighborhood Notification Program: Notice of zoning request

Date: Friday, August 30, 2019 11:37:39 AM

Attachments: Z2019-017 PON Map.pdf

PUBLIC NOTICE.pdf

To whom it may concern:

Per your participation in the Neighborhood Notification Program, you are receiving this notification to inform your organization and residents of a request for a zoning change that lies within 1,500 feet of the boundaries of your neighborhood or subdivision. As the primary contact for the organization, you are encouraged to share this information with the residents of your subdivision. Please find attach ed a map detailing the location of the subject property requesting the zoning change in relation to your subdivision boundaries. Additionally, below is a summary of the zoning request that was published in the Rockwall Herald Banner *August 16, 2019*. The Planning and Zoning Commission will hold a public hearing on *Tuesday 9/10/2019 at 6:00 p.m.*, and the City Council will hold a public hearing on *Monday 9/16/2019 at 6:00 p.m.*. These hearings will be held in the City Council Chambers at City Hall, 385 S. Goliad Street. These hearings will be held in the City Council Chambers at City Hall, 385 S. Goliad Street. If you have any questions or comments regarding this request, the contact information for the Planning Department is listed below. Additional information can also be found at

https://sites.google.com/site/rockwallplanning/development/development-cases

Z2019-017- Hold a public hearing to discuss and consider a request by Lance Tyler of Marc Development, LLC for the approval of a zoning change from an Agricultural (AG) District to a Planned Development District for Two-Family (2F) District land uses to allow townhomes on a 1.27-acre tract of land identified as Tract 29 & 29-1 of the S. S. McCurry Survey, Abstract No. 146, City of Rockwall, Rockwall County, Texas, zoned Agricultural (AG) District, situated within the SH-205 By-Pass Overlay (SH-205 BY-OV) District, addressed as 1451 FM-1141, and take any action necessary.

If this email is reaching you in error, please forward it to your HOA or neighborhood group representative and update the contact information at http://www.rockwall.com/planning/hoa.asp.

Sincerely,

Laura Morales


Planning & Zoning Coordinator
City of Rockwall Planning & Zoning Department
972-771-7745 | 972-772-6438
Lmorales@rockwall.com | http://www.rockwall.com/planning/



City of Rockwall

Planning & Zoning Department 385 S. Goliad Street Rockwall, Texas 75087 (P): (972) 771-7745 (W): www.rockwall.com The City of Rockwall GIS maps are continually under development and therefore subject to change without notice. While we endeavor to provide timely and accurate information, we make no guarantees. The City of Rockwall makes no warranty, express or implied, including warranties of merchantability and fitness for a particular purpose. Use of the information is the sole responsibility of the user.





Case Number: Z2019-017

Case Name: Zoning Change (AG to PD)


Case Type: Zoning

Zoning: Agricultural (AG) District

Case Address: 1451 FM-1141

Date Created: 8/20/2019

For Questions on this Case Call (972) 771-7745



TANNER BACIL H AND NELDA R 1004 NORTH HARRISON WEST, TX 76691 SHIPP DARLA JUNE & STANLEY JOE 1092 HIDDEN LAKES WAY ROCKWALL, TX 75087 SEE BETTY 110 WESTMINISTER ROCKWALL, TX 75032

GILPIN THOMAS K & ANGELA J 1100 HIDDEN LAKES WAY ROCKWALL, TX 75087 CURRENT RESIDENT 1106 HIDDEN LAKES WAY ROCKWALL, TX 75087 CONFIDENTIAL 1112 HIDDEN LAKES WAY ROCKWALL, TX 75087

ROWE LORI A 1118 HIDDEN LAKES WAY ROCKWALL, TX 75087 LARSEN RALPH & MARY ANN 1124 HIDDEN LAKES WAY ROCKWALL, TX 75087 WHISENHUNT KENNETH AND JUDY 1130 HIDDEN LAKES WAY ROCKWALL, TX 75087

RUTHERFORD JESSICA R AND 1136 HIDDEN LAKES WAY ROCKWALL, TX 75087 ROJAS CARLOS 1142 HIDDEN LAKES WAY ROCKWALL, TX 75087 MARTINEZ AUGUSTINE 1150 HIDDEN LAKES WAY ROCKWALL, TX 75087

CONFIDENTIAL 1160 CRYSTAL LAKE DRIVE ROCKWALL, TX 75087 BAUGH MELVA Y 1168 CRYSTAL LAKE DR ROCKWALL, TX 75087 LAHAIR JOHN & NEALY 1174 CRYSTAL LAKE DR ROCKWALL, TX 75087

DEWBRE JUSTIN JOEL AND CHERYL CHRISTINE 1261 HIGHBLUFF LN ROCKWALL, TX 75087 KIERNAN KEVIN & KIMBERLY 1262 BLUE BROOK DRIVE ROCKWALL, TX 75087 HARVEY DERICK AND 1266 HIGHBLUFF LN ROCKWALL, TX 75087

LOSS RYAN AND LINDSEY 1274 BAY LINE DR ROCKWALL, TX 75087 SAVAGE CHRISTINA B AND 1275 BAY LINE DRIVE ROCKWALL, TX 75087 WHITTINGTON RANDALL S & CHRISTINA L 1302 PALASADES COURT ROCKWALL, TX 75087

JUAREZ ANALISA MARIE 1308 PALASADES COURT ROCKWALL, TX 75087 AVENDANO JOSE GREGORIO AND NEREIDA E 1314 PALASADES CT ROCKWALL, TX 75087 SCHEUMANN DONALD E & TERESA A 1324 PALASADES COURT ROCKWALL, TX 75087

BRUNER KURT & OLIVIA 1362 PETALUMA DR ROCKWALL, TX 75087 BALTHROP PAUL JAY AND VALERIE ANN BAKER
BALTHROP
1367 WHITE WATER LANE
ROCKWALL, TX 75087

FONTENOT THOMAS J & PATRICIA ANN 1368 WHITE WATER LN ROCKWALL, TX 75087

IVY FONDA & BARRY 1370 BAY LINE DRIVE ROCKWALL, TX 75087 ROBINSON JACK K JR & MADONNA M 1373 WHITE WATER LANE ROCKWALL, TX 75087 HILL JASON C & NICOLE L 1374 WHITE WATER LANE ROCKWALL, TX 75087 SHARRETT BRIAN AND MARGO 1375 CRESCENT COVE DR ROCKWALL, TX 75087 STIVER BRANDON LEE AND KIMBERLY MAY 1376 BAY LINE DR ROCKWALL, TX 75087 STEINBERG CORY 1379 WHITE WATER LANE ROCKWALL, TX 75087

MORRIS BRADY LEE AND MARCELLA 1380 WHITE WATER LN ROCKWALL, TX 75087 ALLEN FAMILY TRUST, ALBERT FREDERICK &
1381 CRESCENT COVE DR
ROCKWALL, TX 75087

LAMPTEY REBECCA A AND NII LANTE 1382 BAY LINE DRIVE ROCKWALL, TX 75087

JAGER STEPHEN & GENEVIEVE OBSON 1385 WHITE WATER LN ROCKWALL, TX 75087 CURRENT RESIDENT 1386 WHITE WATER LN ROCKWALL, TX 75087

BEATS DIANNA L 1387 CRESCENT COVE DR ROCKWALL, TX 75087

2017 R GAUNA & M CRUZ REVOCABLE TRUST 1390 BAY LINE DRIVE ROCKWALL, TX 75087 COLLINGS STEPHEN AND DENEA 1391 WHITE WATER LN ROCKWALL, TX 75087 TANTON CATHY 1392 WHITE WATER LANE ROCKWALL, TX 75087

SUDDUTH DEBBIE 1393 CRESCENT COVE DRIVE ROCKWALL, TX 75087 GARD JOSHUA AND SAMANTHA 1395 BAY LINE DR ROCKWALL, TX 75087 LOTT LAWRENCE L AND JEAN A 1401 BAY LINE DR ROCKWALL, TX 75087

ROGERS GENE FRANKLIN 1401 PALASADES COURT ROCKWALL, TX 75087 STALLCUP CHRISTOPHER AND ASHLEY 1402 MONTEGO COURT ROCKWALL, TX 75087 GARRETSON MICHAEL S & MELISSA A 1402 PALASADES COURT ROCKWALL, TX 75087

BENTLEY STEPHEN RAY & CLARISSE RENEE 1402 WHITE WATER LN ROCKWALL, TX 75087 HUDSON GAYLE AND CALVIN L JR 1403 CRESCENT COVE DR ROCKWALL, TX 75087 FAKE MARK C & KATHRYN K 1403 WHITE WATER LN ROCKWALL, TX 75087

HELIE ROBERT A AND MADELEINE B 1408 WHITE WATER LANE ROCKWALL, TX 75087 SAMFORD CHARLES T JR AND JESSICA D 1409 CRESCENT COVE DR ROCKWALL, TX 75087 MULLOWNEY PATRICK 1409 WHITE WATER LN ROCKWALL, TX 75087

MATHAI JOYCE 1414 WHITE WATER LN ROCKWALL, TX 75087 SHINDOLL LINDA J 1415 CRESCENT COVE DR ROCKWALL, TX 75087 DENNY READE EDWARD 1415 WHITE WATER LN ROCKWALL, TX 75087

GAUVIN COLLEEN 1421 WHITE WATER LANE ROCKWALL, TX 75087 CURRENT RESIDENT 1451 FM1141 ROCKWALL, TX 75087 TANNER WILMA GRACE 1451 FM 1141 ROCKWALL, TX 75087 CARUTH RIDGE ESTATES HOMEOWNERS
ASSOCIATION INC
5757 ALPHA RD STE 680
DALLAS, TX 75240

CARUTH RIDGE ESTATES HOMEOWNERS
ASSOCIATION INC
5757 ALPHA RD STE 680
DALLAS, TX 75240

HOFFMAN STEVEN AND DANA 576 LUNE CT LELAND, NC 28451


CURRENT RESIDENT 927 FM1141 ROCKWALL, TX 75087 AMERICAN RESIDENTIAL LEASING COMPANY LLC
ATTN: PROPERTY TAX DEPARTMENT
AGOURA HILLS, CA 91301



City of Rockwall

Planning & Zoning Department 385 S. Goliad Street Rockwall, Texas 75087 (P): (972) 771-7745 (W): www.rockwall.com The City of Rockwall GIS maps are continually under development and therefore subject to change without notice. While we endeavor to provide timely and accurate information, we make no guarantees. The City of Rockwall makes no warranty, express or implied, including warranties of merchantability and fitness for a particular purpose. Use of the information is the sole responsibility of the user.





Case Number: Z2019-017

Case Name: Zoning Change (AG to PD)


Case Type: Zoning

Zoning: Agricultural (AG) District

Case Address: 1451 FM-1141

Date Created: 8/20/2019

For Questions on this Case Call (972) 771-7745



To Whom It May Concern:

You are hereby notified that the City of Rockwall Planning and Zoning Commission and City Council will consider the following application:

Case No. Z2019-017: 1451 FM 1141

Hold a public hearing to discuss and consider a request by Lance Tyler of Marc Development, LLC for the approval of a zoning change from an Agricultural (AG) District to a Planned Development District for Two-Family (2F) District land uses to allow townhomes on a 1.27-acre tract of land identified as Tract 29 & 29-1 of the S. S. McCurry Survey, Abstract No. 146, City of Rockwall, Rockwall County, Texas, zoned Agricultural (AG) District, situated within the SH-205 By-Pass Overlay (SH-205 BY-OV) District, addressed as 1451 FM-1141, and take any action necessary.

For the purpose of considering the effects of such a request, the Planning and Zoning Commission will hold a public hearing on **Tuesday**, **9/10/2019** at **6:00 p.m.**, and the City Council will hold a public hearing on **Monday**, **9/16/2019** at **6:00 p.m.** These hearings will be held in the City Council Chambers at City Hall, 385 S. Goliad Street.

As an interested property owner, you are invited to attend these meetings. If you prefer to express your thoughts in writing please return the form to:

Korey Brooks
Rockwall Planning and Zoning Dept.
385 S. Goliad Street
Rockwall, TX 75087

You may also email your comments to the Planning Department at planning@rockwall.com. If you choose to email the Planning Department please include your name and address for identification purposes.

Your comments must be received by 9/16/2019 to ensure they are included in the information provided to the City Council.

Sincerely,

Ryan Miller, AICPDirector of Planning & Zoning





MORE INFORMATION ON THIS CASE CAN BE FOUND ON THE CITY'S WEBSITE: HTTPS://SITES.GOOGLE.COM/SITE/ROCKWALLPLANNING/DEVELOPMENT-CASES

| PLEASE RETURN THE BELOW FORM |
|----------------------------------------------------------------------|
| Case No. Z2019-017: 1451 FM 1141 |
| Please place a check mark on the appropriate line below: |
| \square I am in favor of the request for the reasons listed below. |
| I am opposed to the request for the reasons listed below. |
| |
| |
| |
| |
| Name: |
| Address: |

Tex. Loc. Gov. Code, Sec. 211.006 (d) If a proposed change to a regulation or boundary is protested in accordance with this subsection, the proposed change must receive, in order to take effect, the affirmative vote of at least three-fourths of all members of the governing body. The protest must be written and signed by the owners of at least 20 percent of either: (1) the area of the lots or land covered by the proposed change; or (2) the area of the lots or land immediately adjoining the area covered by the proposed change and extending 200 feet from that area.

PLEASE SEE LOCATION MAP OF SUBJECT PROPERTY ON THE BACK OF THIS NOTICE

From: <u>Carri Noggle</u>
To: <u>Brooks, Korey</u>

Subject: John King/66 Townhomes

Date: Monday, August 26, 2019 4:57:08 PM

Attachments: image1.png

I have just heard of a plan to put townhomes right outside the entrance of our neighborhood. I would like it to be stated that I am against the building of these townhomes. We are losing green space at a ridiculously fast rate all around us. This area is becoming increasingly busy and congested, to turn left out of our neighborhood can be very risky at certain times of the day because of the traffic and speed at which people are driving on John King. Also, according to this comprehensive plan put out by the City of Rockwall, townhomes do not conform, as the lots would be in no way similar to the lots in the stone creek subdivision. Not to mention the flooding and drainage issue that this area is already experiencing, and will worsen with every new construction.

Concerned Citizen, Carri Noggle

?

From:

To: Brooks, Korey

Subject: Development going in at FM1141 and JK (Project Number Z2019-017).

Date: Tuesday, August 27, 2019 12:37:48 PM

Hi Korey,

Re: Z2019-017

I hope you are doing well. I am writing about this proposed development at FM1141 and JK. My husband and I oppose it as initiated now. It does not conform to the Comprehensive Plan for our district, SF Medium Density. Additionally, the three story homes don't fit in with any of the surrounding ones. We are a 1-2 story development. These units will loom over neighbors' yards.

It needs more of a barrier between the homes and JK than a four foot wrought iron fence. JK might transition to a state highway and homes along JK have further setbacks to help alleviate the road noise. There is also no access to this development except through the already crowded alley. I don't see room for visitor parking either.

Lastly, a neighbor noticed the survey plat (Page 20) mentions Caruth Lakes Phase 6. What does that mean? We have already finished building Phase 6. Who will manage these townhomes and their private park?

Thank you!

Donna Dorman

From: <u>Miller, Ryan</u>
To: <u>Brooks, Korey</u>

Subject: FW: Z2019-017:1451 Fm 1141

Date: Tuesday, September 03, 2019 8:28:08 AM

RYAN C. MILLER, AICP
DIRECTOR OF PLANNING & ZONING • PLANNING & ZONING DIVISION • CITY OF ROCKWALL
972.772.6441 OFFICE
RMILLER@ROCKWALL.COM
385 S. GOLIAD STREET • ROCKWALL, TX 75087

HELPFUL LINKS | CITY OF ROCKWALL WEBSITE | PLANNING & ZONING DIVISION WEBSITE | MUNICIPAL CODE WEBSITE | GIS DIVISION WEBSITE | CITY OF ROCKWALL INTERACTIVE MAPS | UNIFIED DEVELOPMENT CODE

NOTES

1: APPOINTED AND ELECTED OFFICIALS: BY REPLYING ALL TO THIS EMAIL YOU MAY BE IN VIOLATION OF THE TEXAS OPEN MEETINGS ACT. PLEASE REPLY ONLY TO THE SENDER.
2: PLEASE NOTE THAT ANY CORRESPONDENCE SENT TO CITY STAFF MAY BECOME PUBLIC RECORD

----Original Message-----

From: Planning

Sent: Tuesday, September 3, 2019 8:23 AM To: Miller, Ryan <RMiller@rockwall.com> Subject: FW: Z2019-017:1451 Fm 1141

----Original Message-----

From: Mark Fake

Sent: Monday, September 2, 2019 3:18 PM
To: Planning <planning@rockwall.com>
Cc: kimdeatonfake84@gmail.com
Subject: Z2019-017:1451 Fm 1141

To: Ryan Miller

Director of Planning and Zoning

From: Mark and Kim Fake 1403 White Water Ln. Rockwall, Tx 75087 ph.: 214-394-0827

Mr. Miller and City Council Members,

Concerning Case #Z2019-017:1451 Fm 1141, I am opposed for the following reasons:

1. All homes in the vicinity are single family homes that share a common alleyway with the property. The alley will

be congested.

- 2. The city council has in the past consistently monitored lot sizes of developments along John King, and has been vigilant in NOT approving changes to lot sizes asked for by developers that would help over saturate the areas roads and utilities. Planning and Zoning should NOT approve this change as well.
- 3. The information that I have seen jams as many as 15 "townhomes" into a space that the adjoining neighborhood would have only built three or four homes. This proposal would jam 15 families into a space, just to maximize profit for a developer, instead of thinking about the surrounding neighborhood.
- 4. This plan would likely add fifteen or more cars to the roadways, and 15 more trash pick-ups which will certainly cause problems in the alleyway with litter, traffic, and noise. If this proposal was to build a few single family homes, then I would be all for it.
- 5. The homeowners I have spoken to about this are worried that the "townhomes" will likely become rental properties in relatively short order.
- 6. There would be no servicing these properties from the John King side, so all deliveries and services (UPS/Fedex/USPS-Mail/Pizzas/Phone/Internet/Furniture/Moving vans etc.) would have to be conducted in the alley where there is only room for a single vehicle. This would make it a mess for those of us that live on or near this alley.
- 7. The proposed plans are for too many homes jammed too tightly together. The appearance would be row houses, or more simply put, a concrete jungle, and an eyesore. The plan looks like it calls for carports, and not garages, so it would invite theft of vehicles left out overnight. Our neighborhood has already been susceptible to car break ins.

Thank you for your consideration,

Mark Fake

From: <u>Harry Green</u>
To: <u>Brooks, Korey</u>

Subject: Housing Plan 1141 and John King
Date: Monday, August 26, 2019 10:30:40 PM

Please be aware we are opposed to subject plan. We have not had official notice of this planned housing.

Harry & Elvina Green 1235 Waters Edge Drive

Sent from my iPhone

From: Planning
To: Brooks, Korey

Subject: FW: Property under consideration Z2019-017

Date: Thursday, September 05, 2019 10:10:21 AM

From: Robbie LeMore [mailto:robbie.lemore@gmail.com]

Sent: Thursday, September 5, 2019 10:03 AM **To:** Planning cplanning@rockwall.com>

Subject: Property under consideration Z2019-017

Attn:

Planning & Zoning Commission Members

Jonathan Lyons - Chair Annie Fishman Eric Chodun –Vice Chair Mark Moeller Jerry Welch Tracey Logan John Womble

I want to voice my reasons for opposing this for your consideration.

- 1. Too small an area for that many properties.
- 2. Appears to be very high density for 1.2 acres
- 2. Three-story size...They will be looking directly into the back yards of the people across the alley
- 3. Only rear entry to homes. What an odd concept? Why do this?
- 4. Where will guests park when they visit? Perhaps blocking the existing alley?

Thank you.

Robbie LeMore

1225 Bay Line Drive

Rockwall, TX 75087

From: Planning
To: Brooks, Korey

Subject: FW: No to the townhomes!!

Date: Wednesday, August 28, 2019 8:20:19 AM

From: Taylor Pointer [mailto:taylorpointer@gmail.com]

Sent: Tuesday, August 27, 2019 4:45 PM **To:** Planning cplanning@rockwall.com>

Subject: No to the townhomes!!

Please vote NO to the townhomes on 1114 and John king being proposed tomorrow night. These will be run down in no time and can compromise all of our home values.

Sincerely,
Taylor Pointer
602 Williams st
Rockwall, TX 75087

Sent from my iPhone

From: Stacie Bray
To: Brooks, Korey

Subject: Concern about high density development Date: Wednesday, August 28, 2019 7:55:55 AM

Hi!

I am a current resident of Caruth Lakes, off John King Blvd. I am writing to express my concern about the possible development coming.

My concern is that it is a high density complex (3 stories) that would not fit in with our single unit medium density housing and the sharing of a small alley for access.

This complex won't have a street in front for visitor parking and will most definitely cause traffic and parking issues.

It seems Rockwall is eager to develop every inch of land even if it not in the best interest of its current residents. I also also have a valid concern of a decrease in my property value because of this housing coming in right by my house.

Thank you for considering my concerns, Stacie Bray

Sent from my iPhone

 From:
 Rebecca Gray

 To:
 Brooks, Korey

Subject: Proposed zoning change

Date: Tuesday, August 27, 2019 5:43:49 PM

Hi there, I am a resident of Caruth Lakes and strongly oppose the zoning change of the NW corner of 1141 and John King. I moved to this neighborhood 8 years ago from a south side neighborhood because of the open space, less traffic and scenic charm. I loved living here. But our city is doing everything possible to destroy everything I and many others appreciated. We see more and more trees being destroyed, more land being cleared for development, every day. The residents don't want these changes but nobody seems to care. That particular piece of land is way too small for multi-family homes. There is no common sense to this proposal. Please, for the love of all things good, please abort this proposal and leave just a tiny bit of what your residents enjoy - green space, homes for wild critters, a little scenery. Stop destroying our town and trying to turn it into Plano. If we wanted to live in Plano, we would.

Respectfully, Rebecca Gray

Sent from my iPhone

From: Melanie Ryder
To: Brooks, Korey
Subject: Zoning change

Date: Monday, August 26, 2019 6:35:25 PM

Attachments: <u>image1.jpeg</u>

To whom it may concern,

I am a Caruth Lakes resident, located at 1383 Waters Edge Dr and I oppose the proposed zoning change at the corner of 1141 and John King. My residence would be directly affected by this zoning change and I strongly disagree against it. I have seen the proposed development (to put 15 town homes on a 1.25 acre lot) and I disapprove. In my opinion, it will decrease the value of our neighborhood. It will also make the traffic through the proposed shared alley very difficult. In Rockwall's comprehensive plan it says that corner is zoned for medium density and what is planned and this proposed development does not conform to the planning. I am attaching the rediculous proposal and hope that you see this is not in Rockwall's best interest.

Melanie Ryder

From: <u>Miller, Ryan</u>
To: <u>Brooks, Korey</u>

Subject: FW: 1141 and John king

Date: Wednesday, August 28, 2019 7:58:38 AM

Attachments: <u>image001.jpg</u>

image003.png image004.png image005.jpg

FYI ...

RYAN C. MILLER, AICP

DIRECTOR OF PLANNING & ZONING • PLANNING & ZONING DIVISION • CITY OF ROCKWALL 972.772.6441 OFFICE

RMILLER@ROCKWALL.COM

385 S. GOLIAD STREET • ROCKWALL, TX 75087

HELPFUL LINKS | <u>CITY OF ROCKWALL WEBSITE</u> | <u>PLANNING & ZONING DIVISION WEBSITE</u> | <u>MUNICIPAL CODE WEBSITE</u> GIS DIVISION WEBSITE | <u>CITY OF ROCKWALL INTERACTIVE MAPS</u> | <u>UNIFIED DEVELOPMENT CODE</u>

NOTES

From: MARTHA GRIFFEY <griffey4@sbcglobal.net>

Sent: Tuesday, August 27, 2019 7:02 PM **To:** Miller, Ryan <RMiller@rockwall.com>

Subject: 1141 and John king

I am wanting to express concern about the small parcel of land and the proposed plan for the townhomes at the intersection of 1141 and John King. It is concerning to have 3 story townhomes on such a small amount of land. I watched the live broadcast of the meeting when Mr. Tyler said the homes would fit in with style of homes in Caruth. I cannot see that his drawing shows they would. Maybe if they were being built close to Park Place homes off Washington.

This area along John King is becoming overcrowded already with all the development.

Martha Griffey

Sent from Yahoo Mail on Android

^{1: &}lt;u>APPOINTED AND ELECTED OFFICIALS</u>: BY REPLYING ALL TO THIS EMAIL YOU MAY BE IN VIOLATION OF THE TEXAS OPEN MEETINGS ACT. PLEASE REPLY ONLY TO THE SENDER.

²: PLEASE NOTE THAT ANY CORRESPONDENCE SENT TO CITY STAFF MAY BECOME PUBLIC RECORD

From: Linda Shindoll
To: Brooks, Korey

Subject: Planned Development 1141 & John King Date: Monday, August 26, 2019 4:49:15 PM

Hello. I just found out about a planned townhouse development at 1141 & John King. I did not receive a letter or notification concerning this change. Your email address was given to me so that I can respond.

I am opposed to this planned development.

Linda J. Shindoll 1415 Crescent Cove Dr. 214 403 6098

Sent from Yahoo Mail on Android

From: KIMBERLEY Brooks
To: Brooks, Korey

Subject: Zoning for Caruth Lakes Area

Date: Monday, August 26, 2019 4:35:00 PM

Dear planning and zoning personnel,

I would like to voice my displeasure for the new zoning Plans in the Caruth Lakes division area. From what I understand there are plans for 3 story townhomes in this development? Does this comply with the planned medium density development? I am worried about the impact on traffic, utilities and neighborhoods.

Thank you Kim Brooks Caruth Lakes resident

Sent from my iPhone

Please place a check mark on the appropriate line below:

| I am in favor of the request for the reasons listed below.

| I am opposed to the request for the reasons listed below.

| Don't want town house in a residential neighborhood:

| Name: Kenneth Whisenheut Address: 1130 Midden Laker Way

<u>Tex. Loc. Gov. Code, Sec. 211.006 (d)</u> If a proposed change to a regulation or boundary is protested in accordance with this subsection, the proposed change must receive, in order to take effect, the affirmative vote of at least three-fourths of all members of the governing body. The protest must be written and signed by the owners of at least 20 percent of either: (1) the area of the lots or land covered by the proposed change; or (2) the area of the lots or land immediately adjoining the area covered by the proposed change and extending 200 feet from that area.

PLEASE SEE LOCATION MAP OF SUBJECT PROPERTY ON THE BACK OF THIS NOTICE

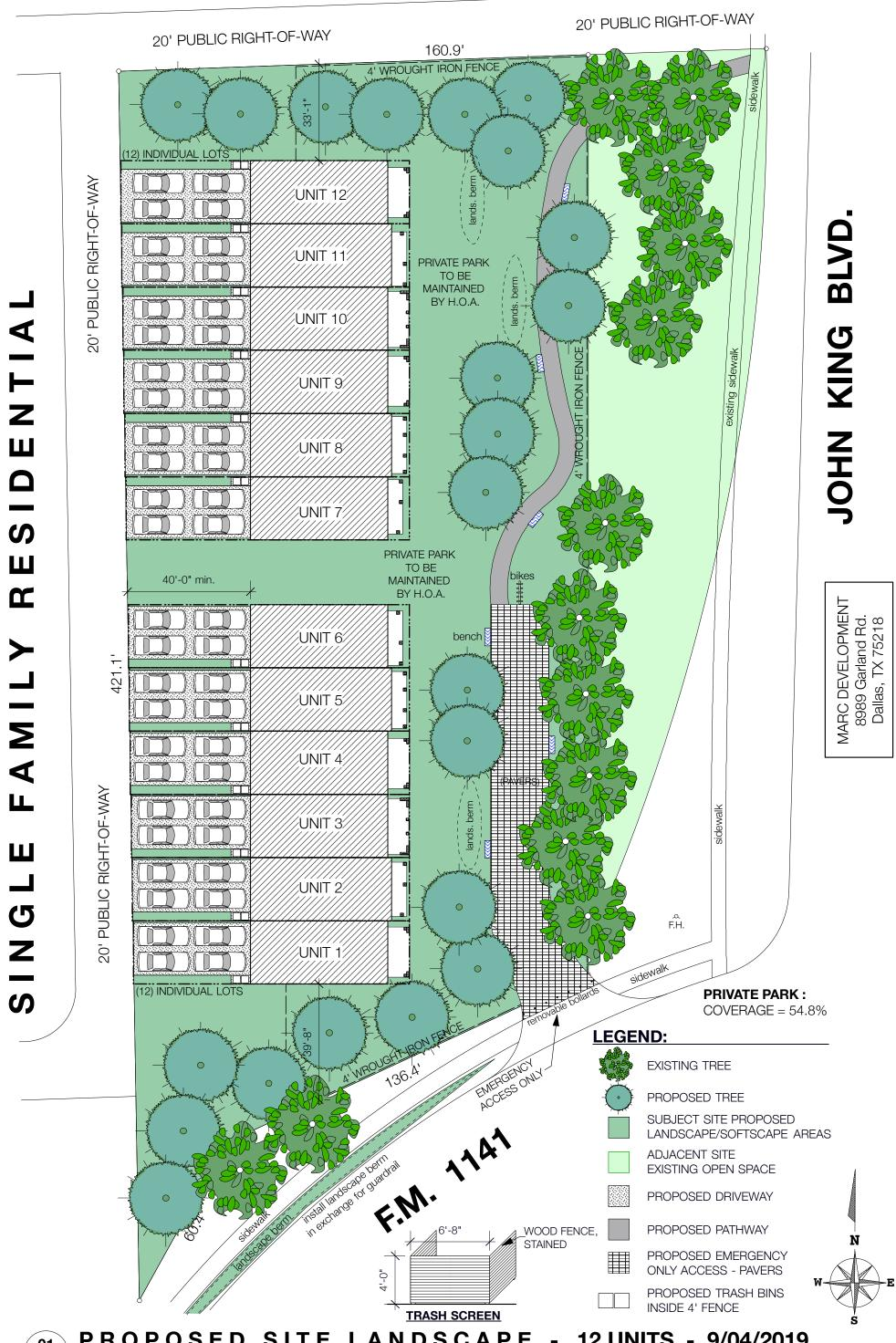
| Case No. Z2019-017: 1451 FM 1141 |
|----------------------------------------------------------------------------------------------------------------------------------------------------|
| Please place a check mark on the appropriate line below: |
| ☐ I am in favor of the request for the reasons listed below. |
| I am opposed to the request for the reasons listed below. |
| > Inadequate parking (no street access parking other than Caruth lakes reighborhood. > Population density - cramming 15 units on less than 2 |
| > Population density - cramming 15 units on less than 2 |
| acres. > roperty value diminishment - At least 3 will tower |
| Name: Michael Aaron McGrew over our back force |
| Address: 1160 Crystal Lake Dr. giving full, unobstructed |
| View |

I LEADE INCIDENT THE PERUND I JAM.

Tex. Loc. Gov. Code, Sec. 211.006 (d) If a proposed change to a regulation or boundary is protested in accordance with this subsection, the proposed change must receive, in order to take effect, the affirmative vote of at least three-fourths of all members of the governing body. The protest must be written and signed by the owners of at least 20 percent of either: (1) the area of the lots or land covered by the proposed change; or (2) the area of the lots or land immediately adjoining the area covered by the proposed change and extending 200 feet from that area.

PLEASE SEE LOCATION MAP OF SUBJECT PROPERTY ON THE BACK OF THIS NOTICE

SINGLE FAMILY RESIDENTIAL



PROPOSED SITE LANDSCAPE - 12 UNITS - 9/04/2019 01

Scale: 1" = 30'-0" **1.00**/







SURVEY PLAT



BRIAN S. RHODES Registered Professional Land Surveyor (972) 475-8940

This is to certify that I have, this date, made a careful and accurate survey on the ground of property 1451 F.M. 1141 , in the city of ROCKWALL, ROCKWALL COUNTY Texas.

STATE OF TEXAS COUNTY OF ROCKWALL

BEING a 0.724 of an acre parcel of land situated in the Samuel S. McCurry Survey, Abstract No. 146, 1 1/2 miles northeast from the town of Rockwall, Texas, being a parcel of land conveyed to Bacil H. Tanner and Nelda R. Tanner, as recorded in Instrument No. 20150000016186 of the Official Public Records of Rockwall County, Texas, as shown on survey, and being more particularly described by metes and bounds as follows:

BEGINNING at a found 1/2-inch iron rod for corner on the northwesterly right-of-way line of Farm to Market (F.M.) 1141, being the southeast corner of a called Green Space in Caruth Lakes, Phase 6, an addition to the City of Rockwall, according to the plat thereof, recorded in Volume F. Page 259, of the Plat Records of Rockwall County, Texas, and being the southwest corner of said Tanner parcel;

THENCE North 01 degrees 22 minutes 19 seconds West, leaving said right-of-way, a distance of 272.25 feet to a found 3/8-inch iron rod for corner, being the southwest corner of a parcel of land conveyed to Frank J. Tanner and Wilma G. Tanner, as recorded in Volume 134, Page 552, of the Deed Records of Rockwall County, Texas;

THENCE North 88 degrees 07 minutes 18 seconds East, along the south line of said Tanner/134-552 parcel, a distance of 158.42 feet to a set 1/2-inch yellow-capped iron rod for corner, being on the west line of Lot 1, Block X, of said addition, being on the west right-of-way line of John King Boulevard:

THENCE South 00 degrees 13 minutes 40 seconds West, along said right-of-way, a distance of 166.19 feet to a found "X" cut in concrete for corner, being on the northwesterly right-of-way line of said F.M. 1141;

THENCE South 65 degrees 08 minutes 37 seconds West, along said right-of-way, a distance of 136.40 feet to a found 1/2-inch iron rod for corner;

THENCE continuing along said right-of-way. South 26 degrees 57 minutes 27 seconds West, a distance of 60.41 feet to a PLACE OF BEGINNING and containing 31,540 square feet or 0.724 of an acre of land.





THIS CERTIFICATION DOES NOT TAKE INTO CONSIDERATION ADDITIONAL FACTS THAT AN ACCURATE TITLE SEARCH AND OR EXAMINATION MIGHT DISCLOSE.

1529 E. I-30, STE. 106, GARLAND, TX 75043 - FRM REGISTRATION NO. 10194052 The plot hereon is true, correct, and accurate representation of the property as determined by survey, the lines and dimensions of said property being as indicated by the plat:

TITLE AND ABSTRACTING WORK FURNISHED BY JAMES TANNER

THERE ARE NO ENCROACHMENTS, CONFLICTS, OR PROTRUSIONS, EXCEPT AS SHOWN.

1" = 60" Scale: 1/22/2019 Date:

G. F. No.:

OR OTHER PARTIES SHALL BE AT THEIR RISK AND UNDERSIGNED IS NOT RESPONSIBLE TO OTHER FOR ANY LOSS RESULTING THEREFROM. THIS SURVEY WAS PERFORMED EXCLUSIVELY FOR JAMES TANNER

USE OF THIS SURVEY FOR ANY OTHER PURPOSE

103080 Job no.: Drawn by:

LEGEND CLLOS-CATED MON 800 SC UNLESS OTHERWISE NOTED



CITY OF ROCKWALL

ORDINANCE NO. 19-XX

AN ORDINANCE OF THE CITY COUNCIL OF THE CITY OF ROCKWALL, TEXAS, AMENDING THE UNIFIED DEVELOPMENT CODE [ORDINANCE NO. 04-38] OF THE CITY OF ROCKWALL, AS HERETOFORE AMENDED, SO AS TO CHANGE THE ZONING FROM AN AGRICULTURAL (AG) DISTRICT TO PLANNED DEVELOPMENT DISTRICT XX (PD-XX) FOR RESIDENTIAL-OFFICE (RO) DISTRICT LAND USES ON THE SUBJECT PROPERTY, BEING A 1.27-ACRE TRACT OF LAND IDENTIFIED AS TRACTS 29 & 29-1 OF THE S. S. McCURRY SURVEY, ABSTRACT NO. 146, CITY OF ROCKWALL, ROCKWALL COUNTY, TEXAS AND MORE FULLY DESCRIBED HEREIN BY EXHIBIT 'A' AND DEPICTED BY EXHIBIT 'B': PROVIDING FOR SPECIAL CONDITIONS; PROVIDING FOR A PENALTY OF FINE NOT TO EXCEED THE SUM OF TWO THOUSAND DOLLARS (\$2,000.00) FOR EACH PROVIDING FOR A SEVERABILITY CLAUSE: PROVIDING FOR A REPEALER CLAUSE; PROVIDING FOR AN EFFECTIVE DATE.

WHEREAS, the City of Rockwall has received a request from Lance Tyler of Marc Development, LLC for the approval of a zoning change from an Agricultural (AG) District to a Planned Development District for Residential-Office (RO) District land uses, on a 1.27-acre tract of land identified as Tracts 29 & 29-1 of the S. S. McCurry Survey, Abstract No. 146, City of Rockwall, Rockwall County, Texas and more fully described in *Exhibit 'A'* and depicted in *Exhibit 'B'* of this ordinance, which hereinafter shall be referred to as the *Subject Property* and incorporated by reference herein; and

WHEREAS, the Planning and Zoning Commission of the City of Rockwall and the governing body of the City of Rockwall in compliance with the laws of the State of Texas and the ordinances of the City of Rockwall have given the requisite notices by publication and otherwise, and have held public hearings and afforded a full and fair hearing to all property owners generally and to all persons interested in and situated in the affected area, and in the vicinity thereof, and the governing body in the exercise of its legislative discretion, has concluded that the Unified Development Code [*Ordinance No. 04-38*] should be amended as follows:

NOW, THEREFORE, BE IT ORDAINED BY THE CITY COUNCIL OF THE CITY OF ROCKWALL, TEXAS:

SECTION 1. That the *Subject Property* shall be used only in the manner and for the purposes authorized by this Planned Development District Ordinance and the Unified Development Code [*Ordinance No. 04-38*] of the City of Rockwall as heretofore amended, as amended herein by granting this zoning change, and as maybe amended in the future;

SECTION 2. That the development of the *Subject Property* shall generally be in accordance with the *Concept Plan*, depicted in *Exhibit 'C'* of this ordinance, attached hereto and incorporated herein by reference as *Exhibit 'C'*, which is deemed hereby to be a condition of approval of the amended zoning classification for the *Subject Property*;

SECTION 3. That the development of the *Subject Property* shall generally be in accordance with the *Master Parks and Open Space Concept Plan*, depicted in *Exhibit 'C'* of this ordinance, attached hereto and incorporated herein by reference as *Exhibit 'C'*, which is deemed hereby to

be a condition of approval of the amended zoning classification for the Subject Property;

SECTION 4. That the development of the *Subject Property* shall generally be in accordance with the *Concept Building Elevations*, depicted in *Exhibit 'D'* of this ordinance, attached hereto and incorporated herein by reference as *Exhibit 'D'*, which is deemed hereby to be a condition of approval of the amended zoning classification for the *Subject Property*;

SECTION 5. That the development of the *Subject Property* shall generally be in accordance with the *Density and Development Standards*, outlined in *Exhibit 'E'* of this ordinance, attached hereto and incorporated herein by reference as *Exhibit 'E'*, which is deemed hereby to be a condition of approval of the amended zoning classification for the *Subject Property*;

SECTION 6. That the development of the *Subject Property* shall be in conformance with the schedule listed below (*except as set forth below with regard to simultaneous processing and approvals*).

- (a) The procedures set forth in the City's subdivision regulations on the date this ordinance is approved by the City, as amended by this ordinance (*including Subsections 5(b) through 5(e) below*), shall be the exclusive procedures applicable to the subdivision and platting of the *Subject Property*.
- (b) The following plans and plats shall be required in the order listed below (except as set forth below with regard to simultaneous processing and approvals). The City Council shall act on an application for a Master Parks and Open Space Plan in accordance with the time period specified in Section 212.009 of the Texas Local Government Code.
 - (1) Master Parks and Open Space Plan
 - (2) PD Site Plan
 - (3) Final Plat
- (c) Master Parks and Open Space Plan. A Master Parks and Open Space Plan for the Subject Property, prepared in accordance with Exhibit 'C' of this ordinance, shall be considered for approval by the Planning and Zoning Commission and City Council (if necessary) following a recommendation of the Parks and Recreation Board.
- (d) PD Site Plan. A PD Site Plan for the development shall be submitted and shall identify all site/landscape/hardscape plan(s) for all open space, neighborhood parks, trail systems, street buffers and entry features.
- (e) Final Plat. Prior to the issuance of any building permits, a Final Plat shall be submitted for approval.

SECTION 6. That any person, firm, or corporation violating any of the provisions of this ordinance shall be deemed guilty of a misdemeanor and upon conviction shall be punished by a penalty of fine not to exceed the sum of *Two Thousand Dollars* (\$2,000.00) for each offense and each and every day such offense shall continue shall be deemed to constitute a separate offense:

SECTION 7. That if any section, paragraph, or provision of this ordinance or the application of that section, paragraph, or provision to any person, firm, corporation or situation is for any reason judged invalid, the adjudication shall not affect any other section, paragraph, or provision of this ordinance or the application of any other section, paragraph or provision to any other

Ordinance No. 19-XX; PD-XX

Z2019-017: John King/FM-1141 (AG to PD)

person, firm, corporation or situation, nor shall adjudication affect any other section, paragraph, or provision of the Unified Development Code, and the City Council declares that it would have adopted the valid portions and applications of the ordinance without the invalid parts and to this end the provisions for this ordinance are declared to be severable;

SECTION 8. The standards in this ordinance shall control in the event of a conflict between this ordinance and any provision of the Unified Development Code or any provision of the City Code, ordinance, resolution, rule, regulation, or procedure that provides a specific standard that is different from and inconsistent with this ordinance. References to zoning district regulations or other standards in the Unified Development Code (including references to the *Unified Development Code*), and references to overlay districts, in this ordinance or any of the Exhibits hereto are those in effect on the date this ordinance was passed and approved by the City Council of the City of Rockwall, Texas;

SECTION 9. That this ordinance shall take effect immediately from and after its passage;

PASSED AND APPROVED BY THE CITY COUNCIL OF THE CITY OF ROCKWALL, TEXAS, THIS THE 7TH DAY OF OCTOBER, 2019.

| ATTEST: | Jim Pruitt, Mayor |
|------------------------------------------|-------------------|
| Kristy Cole, City Secretary | |
| APPROVED AS TO FORM: | |
| Frank J. Garza, City Attorney | |
| 1st Reading: <u>September 16, 2019</u> | |
| 2 nd Reading: October 7, 2019 | |

Exhibit 'A':

Legal Description

BEING a 0.774-acre parcel of land situated in the Samuel S. McCurry Survey, Abstract No. 146, 1½ miles northeast from the town of Rockwall, Texas, being a parcel of land conveyed to Bacil H. Tanner and Nelda R. Tanner, are recorded in Instrument No. 20180000016386 of the Public Records of Rockwall County, Texas as shown on the survey, and being more particularly described by metes and bounds as follows:

BEGINNING at a found ½-inch iron rod found corner on the northwesterly right-of-way of Farm-to-Market (F.M.) 1141, being the southeast corner of a greenspace in Caruth Lakes, Phase 6, an addition to the City of Rockwall, according to the plat thereof, recorded in Volume F. Page 259, of the Plat Records of Rockwall County, Texas, and being the southwest corner of said Tanner parcel;

THENCE North 01 degrees 22 minutes 19 seconds West, leaving the said right-of-way, a distance of 272.25 feet to a 3/8-inch iron rod for corner, being the southeast corner of a parcel of land conveyed to Frank J. Tanner and Wilma G. Tanner, as recorded in volume 137, Page 552, of the Deed Records of Rockwall County, Texas;

THENCE North 88 degrees 07 minutes 18 seconds East, along the south line of said Tanner/134-552 parcel, a distance of 158.42-feet to a set ½-inch yellow-capped iron rod for corner being on the west line of Lot 1, Block X, of said addition, being on the west right-of-way line of John King Boulevard;

Thence South 00 degrees 13 minutes 40 seconds West, along said right-of-way, a distance of 166.19-feet to a found "X" cut in the concrete for corner, being on the northwesterly right-of-way line of said F.M. 1141;

Thence South 65 degrees, 08 minutes 37 seconds West, along said right-of-way, a distance of 136.40-feet to a found ½-inch iron rod for corner;

THENCE continuing along said right-of-way, South 26 degrees 57 minutes 27 seconds West, a distance of 60.41-feet to a PLACE OF BEGINNING and containing 31.540 square feet or 0.724 of an acre of land.

Exhibit 'B': Survey



Exhibit 'C':Site, Master Parks, and Open Space Concept Plan

SINGLE FAMILY RESIDENTIAL



Exhibit 'D':Concept Building Elevations



Exhibit 'E':

Density and Development Standards

Density and Development Standards.

- Permitted Uses. Unless specifically provided by this Planned Development District ordinance, only those uses permitted within the Residential-Office (RO) District, as stipulated by the Permissible Use Charts contained in Article IV, Permissible Uses, of the Unified Development Code (UDC), are allowed on the Subject Property.
- 2. Density and Dimensional Requirements. Unless specifically provided by this Planned Development District ordinance, the development standards stipulated by the Residential-Office (RO) District, as specified by Article V, District Development Standards, of the Unified Development Code (UDC) are applicable to all development on the Subject Property. The maximum permissible density for the Subject Property shall not exceed 12 dwelling units per gross acre of land; however, in no case should the proposed development exceed 15 units. All lots shall conform to the standards depicted in Table 1, which are as follows:

Table 1: Lot Dimensional Requirements

| Minimum Lot Width ⁽¹⁾ | 24' |
|------------------------------------------------------------|----------|
| Minimum Lot Depth | 75' |
| Minimum Lot Area | 1,800 SF |
| Minimum Front Yard Setback (2) & (5) | 5' |
| Minimum Side Yard Setback | 0' |
| Minimum Length of Driveway Pavement | 30' |
| Maximum Height ⁽³⁾ | 36' |
| Minimum Rear Yard Setback (4) | 20' |
| Minimum Area/Dwelling Unit (SF) [Air Conditioned Space] | 2,000 SF |
| Maximum Lot Coverage | 45% |
| Permitted Encroachment in Required Setbacks ⁽⁵⁾ | Allowed |

General Notes:

- 1: The minimum lot width shall be measured at the Front Yard Building Setback.
- 2: The location of the Front Yard Building Setback as measured from the front property line.
- 3: The Maximum Height shall be measured to the eave or top plate (whichever is greater) of the single-family home
- 4: As measured from the rear yard property line.
- 5: Sunrooms, porches, stoops, bay windows, balconies, masonry clad chimney, eaves, and similar architectural features may encroach beyond the *Front Yard Building Setback* by up to ten (10) feet for a property; however, the encroachment shall not exceed five (5) feet on side yard setbacks (adjacent to a street) and shall not encroach into public right-of-way. A sunroom is an enclosed room no more than 15-feet in width that has glass on at least 50% of each of the encroaching faces.
- 3. Building Standards. All development shall adhere to the following building standards:
 - (a) Masonry Requirement. The minimum masonry requirement for the exterior façades of all buildings shall be 90%. For the purposes of this ordinance, the masonry requirement shall be limited to full width brick, natural stone, and cast stone. Cementitious fiberboard horizontal lap-siding (e.g. HardiBoard or Hardy Plank) and stucco (i.e. three [3] part stucco or a comparable -- to be determined by staff) may be used for up to 90% of the masonry requirement.
 - (b) Roof Pitch. All buildings shall be designed such that no roof mounted mechanical equipment (i.e. HVAC, satellite, vents, etc.) shall be visible from any direction. Note: Screening of mechanical equipment is necessary for all equipment regardless of

Exhibit 'E':

Density and Development Standards

location (i.e. roof mounted, ground mounted, or otherwise attached to the building and/or located on the site).

- (c) Garage Orientation. All garages are required to be rear entry and shall generally conform to the Concept Plan depicted in Exhibit 'C' of this ordinance.
- 4. Anti-Monotony Restrictions. The building elevations shall generally conform to Exhibit 'D'; however, they shall also adhere to the Anti-Monotony Requirements.
 - (1) Identical brick blends, paint colors, and cementaceous products (*i.e. Hardy Plank lap siding, etc.*) may not occur on adjacent (*side-by-side*) properties within the development without at least two (2) intervening townhomes of differing materials on the same side of the adjacent townhome beginning with the adjacent property.
 - (2) Front building elevations shall not repeat along any block face without at least two (2) intervening townhomes of differing appearance on the same block face within the development. The rear elevation of the townhomes backing to existing subdivision shall not repeat without at least two (2) intervening townhomes of differing appearance. Townhomes are considered to have a differing appearance if any of the following two (2) items deviate:
 - (a) Front Encroachment (i.e. porch and/or sunroom) Type and Layout
 - (b) Differing Primary Exterior Materials
 - (c) Roof Type and Layout
 - (d) Articulation of the Front Façade
 - (3) The development shall allow for a maximum of one (1) compatible roof color, and all roof shingles shall be an architectural or dimensional shingle (3-Tab Roofing Shingles are prohibited).
- 5. Fencing Standards. All fences shall be required to be wrought iron or tubular steel fence. Wrought iron/tubular steel fences shall be a minimum of four (4) feet in height; however, may not exceed a maximum of six (6) feet.
- 6. Landscape and Hardscape Standards.
 - (1) Landscape. Landscaping shall be reviewed and approved with the PD Site Plan. All Canopy/Shade Trees planted within this development shall be a minimum of four (4) caliper inches in size and all Accent/Ornamental/Under-Story Trees shall be a minimum of four (4) feet in total height.
 - (2) Landscape Buffers. All landscape buffers and plantings located within the buffers shall be maintained by the Homeowner's Association (HOA).
 - (a) Landscape Buffer and Sidewalks. A minimum of a ten (10) foot landscape buffer shall be provided along FM-1141 and shall incorporate ground cover, a built-up berm and shrubbery or a combination thereof along the entire length of the frontage. Berms and shrubbery shall have a minimum height of 30-inches and a maximum height of 48-inches. In addition, three (3) canopy trees and four (4) accent trees shall be planted per 100-feet of linear frontage. The developer shall

Exhibit 'E':

Density and Development Standards

also be responsible for the construction of a five (5) foot sidewalk situated within the landscape buffer adjacent to FM-1141.

- (3) *Irrigation Requirements*. Irrigation shall be installed for all required landscaping located within common areas, landscape buffers and/or open space. Irrigation installed in these areas shall be designed by a Texas licensed irrigator or landscape architect and shall be maintained by the Homeowner's Association (HOA).
- (4) *Hardscape*. Hardscape plans indicating the location of all sidewalks and trails shall be reviewed and approved with the *PD Site Plan*.
- 7. Lighting. Light poles shall not exceed 20-feet in total height (i.e. base and lighting standard). All fixtures shall be directed downward and be positioned to contain all light within the development area.
- 8. Trash Dumpster Enclosures. Trash dumpster enclosures shall be constructed and located in accordance with the detail and locations contained in Exhibit 'C' of this ordinance.
- 9. Buried Utilities. New distribution power-lines required to serve the Subject Property shall be placed underground, whether such lines are located internally or along the perimeter of the Subject Property, unless otherwise authorized by the City Council. Temporary power-lines constructed across undeveloped portions of the Subject Property to facilitate development phasing and looping may be allowed above ground, but shall not be considered existing lines at the time the area is developed, and if they are to become permanent facilities, such lines shall be placed underground pursuant to this paragraph. Franchise utilities shall be placed within a ten (10) foot public utility easement behind the sidewalk, between the home and the property line.
- 10. Homeowner's Association (HOA). A Homeowner's Association shall be created to enforce the restrictions established in accordance with the requirements of Section 38-15 of the Subdivision Regulations contained within the Municipal Code of Ordinances of the City of Rockwall. The HOA shall also maintain all private neighborhood parks, trails, open space and common areas (including drainage facilities), irrigation, landscaping, screening fences and neighborhood signage associated with this development.
- 11. Variances. The variance procedures and standards for approval that are set forth in the Unified Development Code shall apply to any application for variances to this ordinance.

13 NORTHWEST RESIDENTIAL DISTRICT

(2) large master planned communities that make up the ↑ NORTHERN ESTATES majority of the acreage in this district. These developments DISTRICT (PAGE 1-24) are the Caruth Lakes and Stone Creek Subdivisions. The remainder of this district is expected to develop with similar medium density residential housing product. DISTRICT STRATEGIES The Northwest Residential District is expected to continue to 2 Shops at Stone Creek provide master planned suburban neighborhoods in the BORDEAUX future and has no areas that are thought to be transitioning. B Based on these assumptions the strategies for this district EATHERSTONE DR are as follows: Suburban Residential. Many of the remaining tracts of NORTH LAKESHORE DISTRICT (PAGE 1-22) land in this area have been entitled with planned development districts that are targeted at bringing similar Suburban Residential products as those that Current Suburban Residential currently exist in the Caruth Lakes and Stone Creek Subdivisions. Any new residential development in NORTHEAST RESIDENTIAL DISTRICT (PAGE 1-23) these areas should be highly amenitized and include a mixture of lots similar to the lot mixture in the Stone Creek Subdivision. Neighborhood/Convenience Centers. The commercial in this district is intended to support the existing residential subdivisions and should be compatible in scale with the adjacent residential structures. These areas should provide pedestrian access between the E QUAIL RUN RD Neighborhood/Convenience Centers and the Suburban Residential developments. John King Boulevard Trail Plan. A ten (10) foot hike/bike trail should be incorporated along John King Boulevard with rest stops and signage as indicated in Appendix 'B' of this Comprehensive Plan. POINTS OF REFERENCE A. J. W. Williams Middle School B. The Park at Stone Creek C. Stone Creek Subdivision **D.** Fire Station #3 E. The Parks at Squabble Creek CARUTHIA F. Caruth Lakes Subdivision LAND USE PALETTES Current Land Use John King Boulevard ■ Future Land Use Trail Plan Rest Stop/Trailblazer Pylon DOWNTOWN DISTRICT (PAGE 1-14) ◆ CENTRAL DISTRICT (PAGE 1-13) 2 Kroger Shopping Center 00.96% 2 Future Neighborhood/Convenience Center 03.79% 05.99% 31.38% TXDOT 4D COMMERCIAL 9.38% MINOR COLLECTOR 2,347 RESIDENTIAL 90.62% M4U MIXED USE M4D 0.00% Current Suburban Residential COMMERCIAL/RETAIL (CR) 60.20-ACRES 09.38% 1,782 MEDIUM DENSITY RESIDENTIAL (MDR) 581.3-ACRES 90.62% 1.38% PARKS AND OPEN SPACE (OS) 315.22-ACRES PUBLIC (P) 38.11-ACRES 57.88% 8.95% 5,328 QUASI-PUBLIC (QP) 9.66-ACRES

DISTRICT DESCRIPTION

The Northwest Residential District is characterized by the two

FISCAL IMPACT ANALYSIS TOOL

ASSUMPTIONS: (1) All values are based on the Appraised Value and not the Market Value; (2) All Agricultural (AG) District land is assumed to be residential under Current Zoning and zoned in accordance to the Future Land Use Map under Current Zoning at Build Out. DISCLAIMER: The information provided below is not a reasonable basis for the approval or denial of any zoning case. This is a general tool that is meant to assist elected and appointed officials in the understanding the potential fiscal impacts of a zoning request, and to track conformance to the Comprehensive Plan's targeted land use ratios of 80% residential to 20% commercial land use, which is intended to yield a 67% residential value to 33% commercial value. SUMMARY OF METHODOLOGY: The methods used in this study are based on a rough fiscal impact analysis, and involve reducing the City's land values down to a per square footage cost to estimate potential impact on existing property value. The cost of service model is constructed

CASE NO.: Z2019-017

CASE NAME:

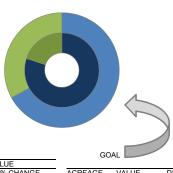
Zoning Change (AG to PD) for Townhomes



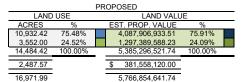




around the City's current fiscal year costs versus the percentage of land area that is currently residential and non-residential. A per capita multiplier and average cost method were used to estimate sales tax.



| | PRESENT | | | | | | | |
|-----------------|-----------|---------|----|------------------|---------|--|--|--|
| • | LAN | D USE | | LAND VA | LUE | | | |
| | ACRES | % | Е | ST. PROP. VALUE | % | | | |
| RESIDENTIAL | 10,932.42 | 75.48% | \$ | 4,084,912,315.77 | 75.90% | | | |
| NON-RESIDENTIAL | 3,552.00 | 24.52% | \$ | 1,297,389,588.23 | 24.10% | | | |
| • | 14,484.42 | 100.00% | \$ | 5,382,301,904.00 | 100.00% | | | |
| OPEN SPACE | 2,487.57 | | \$ | 380,531,381.26 | | | | |
| TOTAL | 16,971.99 | | \$ | 5,762,833,285.26 | | | | |



11.

| LAND USE | | | LAND VA | | | | |
|----------|----------|--|-----------------|----------|---------|-------|------------|
| CRES | % CHANGE | | CHANGE IN VALUE | % CHANGE | ACREAGE | VALUE | DIFFERENCE |
| - | 0.00% | | 2,994,617.74 | 0.06% | 80% | 67% | -8.91% |
| - | 0.00% | | - | 0.00% | 20% | 33% | -8.91% |
| | | | 2,994,617.74 | 0.06% | 100% | 100% | |

| RESIDENTIAL NON-RESIDENTIAL | ACRES 19,687.93 | 80.37% 19.63% 100.00% | USE |
|-------------------------------------------------------|---------------------------------------------|--------------------------------|--------|
| OPEN SPACE | 6,114.49 | | |
| TOTAL | 30,611.56 | | |
| RESIDENTIAL NON-RESIDENTIAL OPEN SPACE TOTAL | ACRES 19,687.93 4,809.14 24,497.07 | POSED % 80.37% 19.63% | RE LAN |
| RESIDENTIAL NON-RESIDENTIAL | CHAN ACRES - - | % 0.00% 0.00% | UTU |

ESTIMATED COST/REVENUES

CHANGE

| | [A] | | [B] | | [C] | | [B] - [C] | | |
|-----------------------------------------------|----------------|------------|------------------------------------------|--------------|-----|----------------------|-----------|---------------------------------------|--|
| BENCHMARKS | Current Zoning | | ent Zoning Current Zoning Potential @ BO | | Pr | Proposed Zoning @ BO | | Difference of Proposed vs. Current | |
| Residential Value | \$ | 146,520.00 | \$ | 1,317,220.23 | \$ | 2,994,617.74 | \$ | 1,677,397.51 | |
| Non-Residential Value | \$ | - | \$ | - | \$ | - | \$ | - | |
| Residential Acreage | | 1.27 | | 1.27 | \$ | 1.27 | \$ | 1.27 | |
| Non-Residential Acreage | | - | | - | \$ | - | \$ | - | |
| ANNUAL REVENUES | | | | | | | | | |
| Residential Revenues | \$ | 589.16 | \$ | 5.300.18 | \$ | 12.041.36 | \$ | 6.741.17 | |
| Non-Residential Revenues | \$ | _ | \$ | - | \$ | | \$ | - | |
| Direct Sales Tax Increase | \$ | - | \$ | - | \$ | | \$ | - | |
| Indirect Sales Tax Increase | \$ | 1,138.10 | \$ | 2,193.77 | \$ | 13,657.24 | \$ | 11,463.47 | |
| Total Revenues | \$ | 1,138.10 | \$ | 7,493.96 | \$ | 25,698.60 | \$ | 18,204.64 | |
| ANNUAL EXPENDITURES | | | | | | | | | |
| Cost of Community Service for Residential | \$ | (2,024.99) | \$ | (13,162.46) | \$ | (25,312.42) | \$ | (12,149.96) | |
| Cost of Community Service for Non-Residential | \$ | - | \$ | - | \$ | - | \$ | - | |
| Total Estimated Expenditures | \$ | (2,024.99) | \$ | (13,162.46) | \$ | (25,312.42) | \$ | (12,149.96) | |
| | | | | | | | | | |
| EST. ANN. COST/REVENUES | \$ | (886.89) | \$ | (5,668.50) | \$ | 386.18 | \$ | 6,054.68 | |

OTHER BENCHMARKS Additional Citizens Added to Population Estimated Non-Resident Consumers in City

385 S. GOLIAD STREET • ROCKWALL, TX 75087 PHONE: (972) 771-7745 • EMAIL: PLANNING@ROCKWALL.COM

TO: Mayor and City Council

DATE: September 16, 2019

APPLICANT: Lance Tyler; Marc Development, LLC

CASE NUMBER: Z2019-017; Zoning Change (AG to PD)

SUMMARY

Hold a public hearing to discuss and consider a request by Lance Tyler of Marc Development, LLC for the approval of a zoning change from an Agricultural (AG) District to a Planned Development District for Residential-Office (RO) District land uses to allow townhomes on a 1.27-acre tract of land identified as Tract 29 & 29-1 of the S. S. McCurry Survey, Abstract No. 146, City of Rockwall, Rockwall County, Texas, zoned Agricultural (AG) District, situated within the SH-205 By-Pass Overlay (SH-205 BY-OV) District, addressed as 1451 FM-1141, and take any action necessary.

BACKGROUND

The subject property was annexed on February 6, 1961 by *Ordinance No. 60-01*. At the time of annexation, the subject property was zoned Agricultural (AG) District. Currently situated on the subject property is a 2,176 SF single-family home, which -- according to the Rockwall Central Appraisal District -- was constructed in 1971.

PURPOSE

The applicant -- Lance Tyler with Marc Development, LLC -- is requesting to change the zoning of the subject property from an Agricultural (AG) District to a Planned Development (PD) District for Residential-Office (RO) District land uses for the purpose of constructing 12 townhomes.

ADJACENT LAND USES AND ACCESS

The subject property is addressed as 1451 FM-1141. The land uses adjacent to the subject property are as follows:

North: Directly north of the subject property is Phase 6 of the Caruth Lakes Subdivision, which consists of 158 single-family residential homes. Beyond this are Phases 7A & 7B of the Caruth Lakes Subdivision, which consists of 86 single-family residential homes. These areas are zoned Planned Development District 5 (PD-5) for single-family residential land uses.

<u>South</u>: Directly south of the subject property is FM-1141, which is identified as a *Minor Collector* on the City's Master Thoroughfare Plan. South of this thoroughfare is a 6.702-acre tract of land (i.e. Tract 9 & 9-01 of the M. B. Jones Survey, Abstract No. 122) and a 1.837-acre tract of land zoned Agricultural (AG) District.

East: Directly east of the subject property is a 0.272-acre parcel of land (i.e. Lot 1, Block X, Caruth Lake, Phase 6) that is owned by the Caruth Ridge Estates Homeowners Association and zoned Planned Development District 5 (PD-5). Beyond this is John King Boulevard, which is identified as a P6D (Principle Arterial, six [6] lane, divided roadway) on the City's Master

Thoroughfare Plan. This roadway delineates the city limits of the City of Rockwall in this area.

<u>West</u>:

Directly west of the subject property is Phase 6 of the Caruth Lakes Subdivision, which consists of 158 single-family residential homes. This area is zoned Planned Development District 5 (PD-5) for single-family residential land uses. Beyond this is a 106.866-acre tract of land (*i.e. Tract 14-1 of the S. S. McCurry Survey, Abstract No. 146*). This tract of land is zoned Planned Development District 5 (PD-5) and is part of the Lakes of Squabble Creek Park.

CHARACTERISTICS OF THE REQUEST

The proposed development will consist of 12 townhomes (*laid out as two (2) groups of six (6) homes*) and a private park/open space. The development will incorporate approximately 64% open space, and will have a density of <u>9.45</u> units per gross acre. The proposed townhomes will be constructed utilizing a *Neo-Traditional* architecture style and utilize a combination of brick and cementitious lap siding (*e.g. Hardy Board*). The homes will incorporate front porches, rear facing garages, and utilize extended driveways (*i.e. a minimum of 40-feet in length*) to accommodate guest parking. The applicant has stated that the purposed 40-foot long driveway can accommodate up to four (4) vehicles and that with the garage parking each unit will have a total of six (6) parking spaces for vehicles. The garages will be accessible via an existing 20-foot public right-of-way that is accessible through Phase 6 of the Caruth Lakes Subdivision, and that serves as an alleyway for seven (7) single-family homes. According to the applicant, each home will be a maximum of two (2) stories in height and be a minimum of 2,000 SF in size. The front and rear building elevations will not repeat without at least two (2) intervening homes of differing appearance (*i.e. front encroachment layout, primary materials, roof type and layout, or articulation of the front facade*).

According to the concept plan submitted by the applicant the private park will include amenities such as benches, bike racks, and a trail that will meander through the development and connect to the existing sidewalk adjacent to John King Boulevard. The private park will be maintained by the Homeowner's Association (HOA), will be located in the front of the homes, and will include a pedestrian rest area that connects to FM-1141. This area will include a wrought iron fence that will be four (4) feet in height. A emergency access lane will be accessible from FM-1141 and will utilize bollards to prohibit motorvehicle access. This area will incorporate upgraded pavement and decorative brick pavers. In addition, the private park area will be directly adjacent to a property owned by the Caruth Ridge Estates Homeowner's Association (HOA) and which is undevelopable. This means that the townhomes will be setback a minimum of ~120-feet from John King Boulevard. The proposed Planned Development District (PD) will be subject to the land uses and requirements stipulated for the Residential-Office (RO) District unless specifically called out in the Planned Development District (PD) ordinance. A summary of the proposed development is as follows:

Density and Dimensional Requirements

| Minimum Lot Width (1) | 24' |
|---------------------------------------------------------|----------|
| Minimum Lot Depth | 75' |
| Minimum Lot Area | 1,800 SF |
| Minimum Front Yard Setback ^{(2) & (5)} | 5' |
| Minimum Side Yard Setback (2) | 0'/10' |
| Minimum Length of Driveway Pavement | 40' |
| Maximum Height ⁽³⁾ | 36' |
| Minimum Rear Yard Setback (2) & (4) | 20' |
| Minimum Area/Dwelling Unit (SF) [Air Conditioned Space] | 2,000 SF |
| Maximum Lot Coverage | 75% |
| Permitted Encroachment in Required Setbacks (5) | Yes |

General Notes:

- 1: The minimum lot width shall be measured at the Front Yard Building Setback.
- ²: No townhome shall be constructed closer than 30-feet from FM-1141 or the northern property line.
- 3: The Maximum Height shall be measured to the eave or top plate (whichever is greater) of the single-family home.
- 4: As measured from the rear yard property line.
- ⁵: Sunrooms, porches, stoops, bay windows, balconies, masonry clad chimney, eaves, and similar architectural features may encroach beyond the *Front Yard Building Setback* by up to ten (10) feet for a property; however, the encroachment shall not exceed five (5) feet on side yard setbacks (adjacent to a street) and shall not encroach into public right-of-way. A sunroom is an enclosed room no more than 15-feet in width that has glass on at least 50% of each of the encroaching faces.
- 6: A minimum of a ten (10) foot separation between detached buildings shall be required.

INFRASTRUCTURE

In order to develop the subject property as shown on the concept plan, the applicant will be required to provide drainage and detention on the property to prevent increasing the stormwater run-off in the Squabble Creek Watershed. Additionally, an eight (8) inch water line will be required to be installed along the entire length of the property line adjacent to FM-1141 and each home will be required to have an individual water meter. With regard to sanitary sewer, the applicant will need to perform an Infrastructure Study and decide if the sanitary sewer will connect [1] to the existing subdivision through the alleyway, or [2] down FM-1141 to Waters Edge Drive. Regardless, the sanitary sewer line will need to be a minimum of an eight (8) inch pipe and meet all applicable City standards.

CONFORMANCE WITH THE CITY'S CODES

According to Subsection 4.2, Residential Office (R-O) District, of Section 5, Commercial Districts, of Article V, District Development Standards, of the Unified Development Code (UDC), the Residential Office (R-O) District is "...a zoning district intended to recognize the existence of older residential areas of the city where larger houses have been or can be converted from single-family uses to low-intensity office uses in order to extend the economic life of these structures...". The UDC goes on the states that a Residential Office (R-O) District should have principle access to major or secondary thoroughfares and serves as a transition between high intensity, non-residential areas to lower intensity residential areas. In this case, the applicant is proposing a new townhome development, which according to the Unified Development Code (UDC) is a land use that is only permitted in the Residential-Office (RO), Multi-Family 14 (MF-14) and Downtown (DT) Districts. Based on this limitation staff tied the Planned Development District ordinance to the Residential-Office (RO) District as this district is the most restrictive and most appropriate district considering the subject property's adjacencies. Additionally, this development does seem to serve as a transition from the proposed higher intensity general retail land uses to the south and east of the subject property.

CONFORMANCE WITH OURHOMETOWN VISION 2040 COMPREHENSIVE PLAN

According to the OURHometown Vision 2040 Comprehensive Plan, the subject property is designated for <u>Medium Density Residential</u> land uses and is situated within the <u>Northwest Residential District</u>. The plan designates <u>Medium Density Residential</u> as a land use category that consists of residential subdivisions that are greater than 2½ units per gross acre, but not higher than three (3) units per gross acre. In this case, the applicant's proposed density of <u>9.45</u> units per gross acre is more characteristic of the <u>High Density Residential</u> land use designation, which is defined as any development exceed 3½ units per gross acre. This means that if the Planning and Zoning Commission and City Council approve this Planned Development (PD) District, the Future Land Use Plan will need to be amended to reflect a <u>High Density Residential</u> designation for the subject property. This has been added as a conditional of approval for this case.

Looking at the <u>Northwest Residential District</u>, the district is largely developed with medium-density residential subdivisions; however, it also contains a combination of commercial/retail, parks and open space, public, and quasi-public land uses. In this case, the applicant is proposing to develop the site with 12 townhomes and incorporate open space, a pedestrian trail, and other park amenities such as benches and bike racks. According to the *District Strategies* associated with the *Northwest Residential District* a ten (10) foot hike/bike trail should be incorporated along John King Boulevard with rest stops and signage. In this case, the subject property does not have direct frontage on John King Boulevard; however, the proposed the open space, trail, and park amenities appear to complement the existing trail system along John King Boulevard.

With regard to the residential policies outlined in the OURHometown Vision 2040 Comprehensive Plan, townhomes developments that are proposed as infill development adjacent to existing single-family homes should incorporate similar development standards and materials as the adjacent housing in order to create a product that is complementary and blends with the existing single-family homes. Niche parking should be provided adjacent to the street in the front of any townhome developments to provide sufficient visitor parking. When more than ten (10) units are proposed, townhome developments should be highly amenitized and incorporate a mix of lifestyle amenities that can justify the density of the development, and provide these residents with similar levels of amenities that are enjoyed in a typical master planned community. In this case, the applicant's intent is to blend the development with the adjacent neighborhood by utilizing similar exterior materials and articulation. The applicant is not proposing to incorporate niche parking; however, the applicant's intent is to provide a minimum of a 40foot driveway to accommodate guest parking. With regard to amenities, the submitted concept plan is proposing to incorporate a park that includes amenities such as a bike racks, bench seating, landscape pavers, and a bike path. The park will include berms and increased landscaping, and a wrought iron fence. In this case, the Planning and Zoning Commission and City Council will need to establish if the development [1] blends with the adjacent single-family development, and [2] if the proposed amenity package is sufficiently scaled to provide similar amenities as larger master planned communities.

NOTIFICATIONS

On August 31, 2019, staff sent 75 notices to property owners and occupants within 500-feet of the subject property. Staff also notified the Caruth Lakes Homeowner's Association (HOA), which is the only HOA/Neighborhood Association within 1,500-feet of the subject property and participating in the Neighborhood Notification Program. At the time this report was written, staff had received 15 emails, eight (8) notices, and one (1) online form in opposition and one (1) email and one (1) online form in favor of the request.

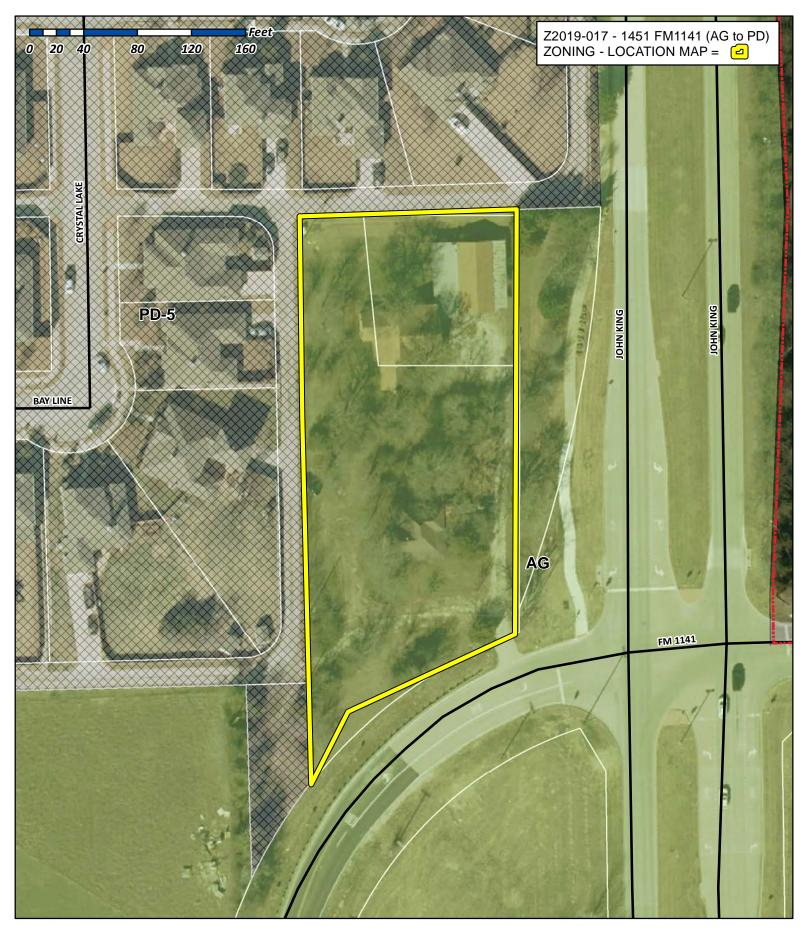
CONDITIONS OF APPROVAL

If the City Council chooses to approve the applicant's request, then staff would propose the following conditions of approval:

- (1) By approving this zoning change, the City Council will effectively be approving changes to the Comprehensive Plan and Future Land Use Map. Specifically, this will change the designation of the subject property from a <u>Medium Density Residential</u> designation to a <u>High Density Residential</u> designation; and,
- (2) Any construction resulting from the approval of this zoning change shall conform to the requirements set forth by the Unified Development Code (UDC), the International Building Code (IBC), the Rockwall Municipal Code of Ordinances, city adopted engineering and fire codes and with all other applicable regulatory requirements administered and/or enforced by the state and federal government.

PLANNING AND ZONING COMMISSION

| On September 10, 2019, the Planning and Zoning Commission's motion to recommend denial of the change in zoning passed by a vote of 6-0 with Commissioner Moeller absent. Approval of this request will require a super-majority vote with a minimum of four (4) votes in the affirmative. |
|-------------------------------------------------------------------------------------------------------------------------------------------------------------------------------------------------------------------------------------------------------------------------------------------|
| |
| |
| |
| |
| |
| |
| |
| |
| |
| |
| |





City of Rockwall

Planning & Zoning Department 385 S. Goliad Street Rockwall, Texas 75032 (P): (972) 771-7745 (W): www.rockwall.com The City of Rockwall GIS maps are continually under development and therefore subject to change without notice. While we endeavor to provide timely and accurate information, we make no guarantees. The City of Rockwall makes no warranty, express or implied, including warranties of merchantability and fitness for a particular purpose. Use of the information is the sole responsibility of the user.

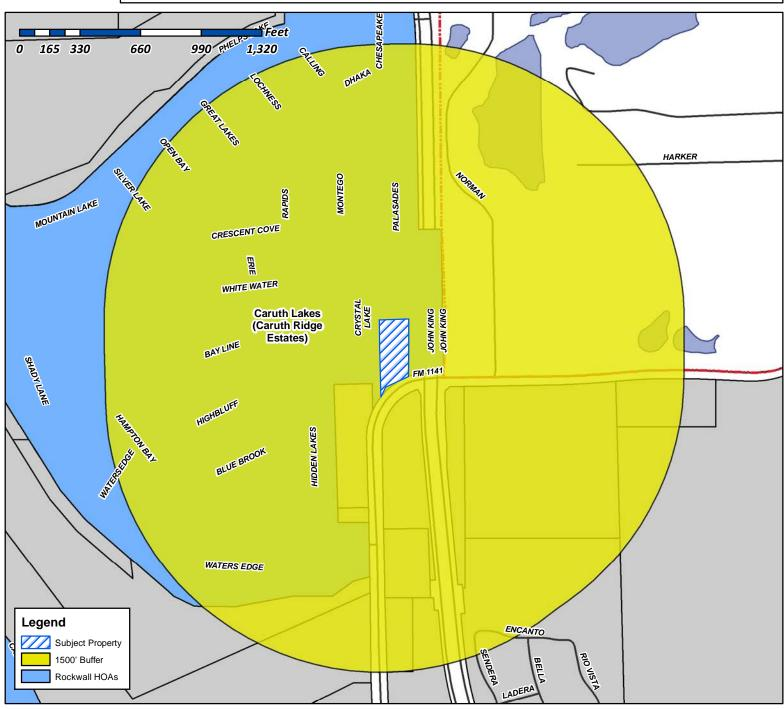




City of Rockwall

Planning & Zoning Department 385 S. Goliad Street Rockwall, Texas 75087 (P): (972) 771-7745 (W): www.rockwall.com The City of Rockwall GIS maps are continually under development and therefore subject to change without notice. While we endeavor to provide timely and accurate information, we make no guarantees. The City of Rockwall makes no warranty, express or implied, including warranties of merchantability and fitness for a particular purpose. Use of the information is the sole responsibility of the user.





Case Number: Z2019-017

Case Name: Zoning Change (AG to PD)

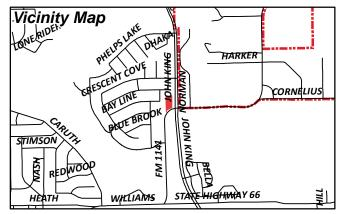
Case Type: Zoning

Zoning: Agricultural (AG) District

Case Address: 1451 FM-1141

Date Created: 8/20/2019

For Questions on this Case Call (972) 771-7745



From: Morales, Laura

To: Cc:

Miller, Ryan; Gonzales, David; Brooks, Korey

Subject: Neighborhood Notification Program: Notice of zoning request

Date: Friday, August 30, 2019 11:37:39 AM

Attachments: Z2019-017 PON Map.pdf

PUBLIC NOTICE.pdf

To whom it may concern:

Per your participation in the Neighborhood Notification Program, you are receiving this notification to inform your organization and residents of a request for a zoning change that lies within 1,500 feet of the boundaries of your neighborhood or subdivision. As the primary contact for the organization, you are encouraged to share this information with the residents of your subdivision. Please find attach ed a map detailing the location of the subject property requesting the zoning change in relation to your subdivision boundaries. Additionally, below is a summary of the zoning request that was published in the Rockwall Herald Banner *August 16, 2019*. The Planning and Zoning Commission will hold a public hearing on *Tuesday 9/10/2019 at 6:00 p.m.*, and the City Council will hold a public hearing on *Monday 9/16/2019 at 6:00 p.m.*. These hearings will be held in the City Council Chambers at City Hall, 385 S. Goliad Street. These hearings will be held in the City Council Chambers at City Hall, 385 S. Goliad Street. If you have any questions or comments regarding this request, the contact information for the Planning Department is listed below. Additional information can also be found at

https://sites.google.com/site/rockwallplanning/development/development-cases

Z2019-017- Hold a public hearing to discuss and consider a request by Lance Tyler of Marc Development, LLC for the approval of a zoning change from an Agricultural (AG) District to a Planned Development District for Two-Family (2F) District land uses to allow townhomes on a 1.27-acre tract of land identified as Tract 29 & 29-1 of the S. S. McCurry Survey, Abstract No. 146, City of Rockwall, Rockwall County, Texas, zoned Agricultural (AG) District, situated within the SH-205 By-Pass Overlay (SH-205 BY-OV) District, addressed as 1451 FM-1141, and take any action necessary.

If this email is reaching you in error, please forward it to your HOA or neighborhood group representative and update the contact information at http://www.rockwall.com/planning/hoa.asp.

Sincerely,

Laura Morales

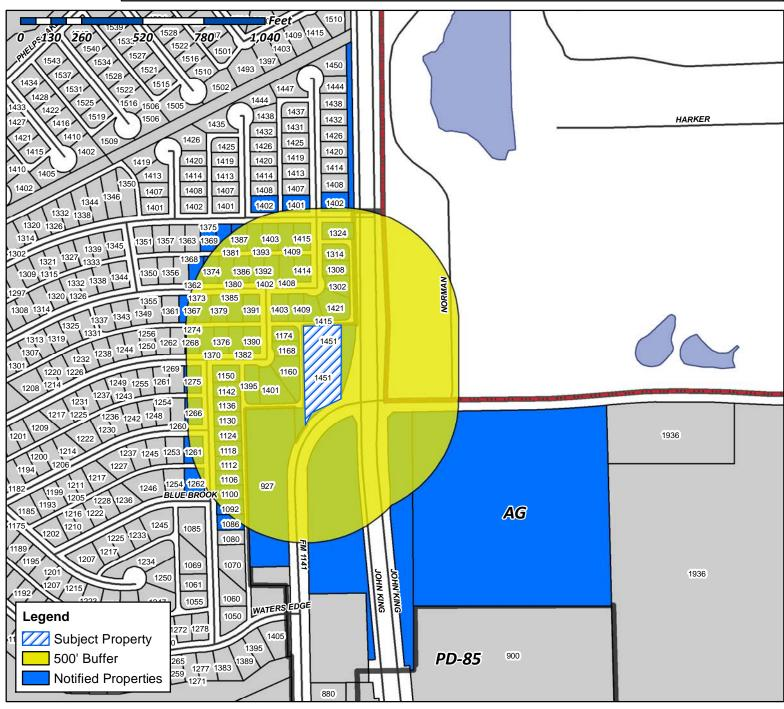
Planning & Zoning Coordinator
City of Rockwall Planning & Zoning Department
972-771-7745 | 972-772-6438
Lmorales@rockwall.com | http://www.rockwall.com/planning/



City of Rockwall

Planning & Zoning Department 385 S. Goliad Street Rockwall, Texas 75087 (P): (972) 771-7745 (W): www.rockwall.com The City of Rockwall GIS maps are continually under development and therefore subject to change without notice. While we endeavor to provide timely and accurate information, we make no guarantees. The City of Rockwall makes no warranty, express or implied, including warranties of merchantability and fitness for a particular purpose. Use of the information is the sole responsibility of the user.





Case Number: Z2019-017

Case Name: Zoning Change (AG to PD)

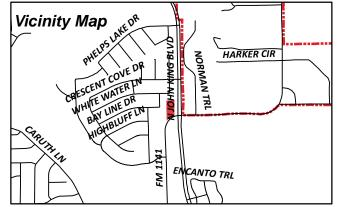
Case Type: Zoning

Zoning: Agricultural (AG) District

Case Address: 1451 FM-1141

Date Created: 8/20/2019

For Questions on this Case Call (972) 771-7745



TANNER BACIL H AND NELDA R 1004 NORTH HARRISON WEST, TX 76691 SHIPP DARLA JUNE & STANLEY JOE 1092 HIDDEN LAKES WAY ROCKWALL, TX 75087 SEE BETTY 110 WESTMINISTER ROCKWALL, TX 75032

GILPIN THOMAS K & ANGELA J 1100 HIDDEN LAKES WAY ROCKWALL, TX 75087 CURRENT RESIDENT 1106 HIDDEN LAKES WAY ROCKWALL, TX 75087 CONFIDENTIAL 1112 HIDDEN LAKES WAY ROCKWALL, TX 75087

ROWE LORI A 1118 HIDDEN LAKES WAY ROCKWALL, TX 75087 LARSEN RALPH & MARY ANN 1124 HIDDEN LAKES WAY ROCKWALL, TX 75087 WHISENHUNT KENNETH AND JUDY 1130 HIDDEN LAKES WAY ROCKWALL, TX 75087

RUTHERFORD JESSICA R AND 1136 HIDDEN LAKES WAY ROCKWALL, TX 75087 ROJAS CARLOS 1142 HIDDEN LAKES WAY ROCKWALL, TX 75087 MARTINEZ AUGUSTINE 1150 HIDDEN LAKES WAY ROCKWALL, TX 75087

CONFIDENTIAL 1160 CRYSTAL LAKE DRIVE ROCKWALL, TX 75087 BAUGH MELVA Y 1168 CRYSTAL LAKE DR ROCKWALL, TX 75087 LAHAIR JOHN & NEALY 1174 CRYSTAL LAKE DR ROCKWALL, TX 75087

DEWBRE JUSTIN JOEL AND CHERYL CHRISTINE 1261 HIGHBLUFF LN ROCKWALL, TX 75087 KIERNAN KEVIN & KIMBERLY 1262 BLUE BROOK DRIVE ROCKWALL, TX 75087 HARVEY DERICK AND 1266 HIGHBLUFF LN ROCKWALL, TX 75087

LOSS RYAN AND LINDSEY 1274 BAY LINE DR ROCKWALL, TX 75087 SAVAGE CHRISTINA B AND 1275 BAY LINE DRIVE ROCKWALL, TX 75087 WHITTINGTON RANDALL S & CHRISTINA L 1302 PALASADES COURT ROCKWALL, TX 75087

JUAREZ ANALISA MARIE 1308 PALASADES COURT ROCKWALL, TX 75087 AVENDANO JOSE GREGORIO AND NEREIDA E 1314 PALASADES CT ROCKWALL, TX 75087 SCHEUMANN DONALD E & TERESA A 1324 PALASADES COURT ROCKWALL, TX 75087

BRUNER KURT & OLIVIA 1362 PETALUMA DR ROCKWALL, TX 75087 BALTHROP PAUL JAY AND VALERIE ANN BAKER
BALTHROP
1367 WHITE WATER LANE
ROCKWALL, TX 75087

FONTENOT THOMAS J & PATRICIA ANN 1368 WHITE WATER LN ROCKWALL, TX 75087

IVY FONDA & BARRY 1370 BAY LINE DRIVE ROCKWALL, TX 75087 ROBINSON JACK K JR & MADONNA M 1373 WHITE WATER LANE ROCKWALL, TX 75087 HILL JASON C & NICOLE L 1374 WHITE WATER LANE ROCKWALL, TX 75087 SHARRETT BRIAN AND MARGO 1375 CRESCENT COVE DR ROCKWALL, TX 75087 STIVER BRANDON LEE AND KIMBERLY MAY 1376 BAY LINE DR ROCKWALL, TX 75087 STEINBERG CORY 1379 WHITE WATER LANE ROCKWALL, TX 75087

MORRIS BRADY LEE AND MARCELLA 1380 WHITE WATER LN ROCKWALL, TX 75087 ALLEN FAMILY TRUST, ALBERT FREDERICK &
1381 CRESCENT COVE DR
ROCKWALL, TX 75087

LAMPTEY REBECCA A AND NII LANTE 1382 BAY LINE DRIVE ROCKWALL, TX 75087

JAGER STEPHEN & GENEVIEVE OBSON 1385 WHITE WATER LN ROCKWALL, TX 75087 CURRENT RESIDENT 1386 WHITE WATER LN ROCKWALL, TX 75087

BEATS DIANNA L 1387 CRESCENT COVE DR ROCKWALL, TX 75087

2017 R GAUNA & M CRUZ REVOCABLE TRUST 1390 BAY LINE DRIVE ROCKWALL, TX 75087 COLLINGS STEPHEN AND DENEA 1391 WHITE WATER LN ROCKWALL, TX 75087 TANTON CATHY 1392 WHITE WATER LANE ROCKWALL, TX 75087

SUDDUTH DEBBIE 1393 CRESCENT COVE DRIVE ROCKWALL, TX 75087 GARD JOSHUA AND SAMANTHA 1395 BAY LINE DR ROCKWALL, TX 75087

LOTT LAWRENCE L AND JEAN A 1401 BAY LINE DR ROCKWALL, TX 75087

ROGERS GENE FRANKLIN 1401 PALASADES COURT ROCKWALL, TX 75087 STALLCUP CHRISTOPHER AND ASHLEY 1402 MONTEGO COURT ROCKWALL, TX 75087 GARRETSON MICHAEL S & MELISSA A 1402 PALASADES COURT ROCKWALL, TX 75087

BENTLEY STEPHEN RAY & CLARISSE RENEE 1402 WHITE WATER LN ROCKWALL, TX 75087 HUDSON GAYLE AND CALVIN L JR 1403 CRESCENT COVE DR ROCKWALL, TX 75087 FAKE MARK C & KATHRYN K 1403 WHITE WATER LN ROCKWALL, TX 75087

HELIE ROBERT A AND MADELEINE B 1408 WHITE WATER LANE ROCKWALL, TX 75087 SAMFORD CHARLES T JR AND JESSICA D 1409 CRESCENT COVE DR ROCKWALL, TX 75087 MULLOWNEY PATRICK 1409 WHITE WATER LN ROCKWALL, TX 75087

MATHAI JOYCE 1414 WHITE WATER LN ROCKWALL, TX 75087 SHINDOLL LINDA J 1415 CRESCENT COVE DR ROCKWALL, TX 75087 DENNY READE EDWARD 1415 WHITE WATER LN ROCKWALL, TX 75087

GAUVIN COLLEEN 1421 WHITE WATER LANE ROCKWALL, TX 75087 CURRENT RESIDENT 1451 FM1141 ROCKWALL, TX 75087 TANNER WILMA GRACE 1451 FM 1141 ROCKWALL, TX 75087 CARUTH RIDGE ESTATES HOMEOWNERS
ASSOCIATION INC
5757 ALPHA RD STE 680
DALLAS, TX 75240

CARUTH RIDGE ESTATES HOMEOWNERS
ASSOCIATION INC
5757 ALPHA RD STE 680
DALLAS, TX 75240

HOFFMAN STEVEN AND DANA 576 LUNE CT LELAND, NC 28451

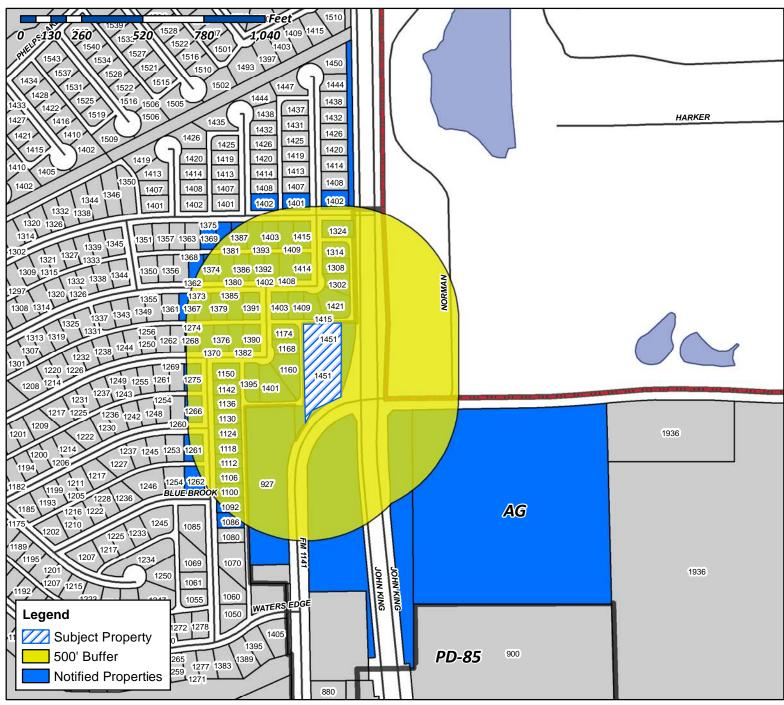
CURRENT RESIDENT 927 FM1141 ROCKWALL, TX 75087 AMERICAN RESIDENTIAL LEASING COMPANY LLC
ATTN: PROPERTY TAX DEPARTMENT
AGOURA HILLS, CA 91301



City of Rockwall

Planning & Zoning Department 385 S. Goliad Street Rockwall, Texas 75087 (P): (972) 771-7745 (W): www.rockwall.com The City of Rockwall GIS maps are continually under development and therefore subject to change without notice. While we endeavor to provide timely and accurate information, we make no guarantees. The City of Rockwall makes no warranty, express or implied, including warranties of merchantability and fitness for a particular purpose. Use of the information is the sole responsibility of the user.





Case Number: Z2019-017

Case Name: Zoning Change (AG to PD)

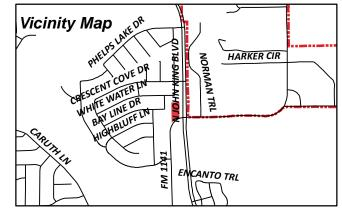
Case Type: Zoning

Zoning: Agricultural (AG) District

Case Address: 1451 FM-1141

Date Created: 8/20/2019

For Questions on this Case Call (972) 771-7745



To Whom It May Concern:

You are hereby notified that the City of Rockwall Planning and Zoning Commission and City Council will consider the following application:

Case No. Z2019-017: 1451 FM 1141

Hold a public hearing to discuss and consider a request by Lance Tyler of Marc Development, LLC for the approval of a zoning change from an Agricultural (AG) District to a Planned Development District for Two-Family (2F) District land uses to allow townhomes on a 1.27-acre tract of land identified as Tract 29 & 29-1 of the S. S. McCurry Survey, Abstract No. 146, City of Rockwall, Rockwall County, Texas, zoned Agricultural (AG) District, situated within the SH-205 By-Pass Overlay (SH-205 BY-OV) District, addressed as 1451 FM-1141, and take any action necessary.

For the purpose of considering the effects of such a request, the Planning and Zoning Commission will hold a public hearing on **Tuesday, 9/10/2019 at 6:00 p.m.**, and the City Council will hold a public hearing on **Monday, 9/16/2019 at 6:00 p.m.** These hearings will be held in the City Council Chambers at City Hall, 385 S. Goliad Street.

As an interested property owner, you are invited to attend these meetings. If you prefer to express your thoughts in writing please return the form to:

Korey Brooks
Rockwall Planning and Zoning Dept.
385 S. Goliad Street
Rockwall, TX 75087

You may also email your comments to the Planning Department at planning@rockwall.com. If you choose to email the Planning Department please include your name and address for identification purposes.

Your comments must be received by 9/16/2019 to ensure they are included in the information provided to the City Council.

Sincerely,

Ryan Miller, AICPDirector of Planning & Zoning





MORE INFORMATION ON THIS CASE CAN BE FOUND ON THE CITY'S WEBSITE: HTTPS://SITES.GOOGLE.COM/SITE/ROCKWALLPLANNING/DEVELOPMENT-CASES

| PLEASE RETURN THE BELOW FORM |
|----------------------------------------------------------------------|
| Case No. Z2019-017: 1451 FM 1141 |
| Please place a check mark on the appropriate line below: |
| \square I am in favor of the request for the reasons listed below. |
| I am opposed to the request for the reasons listed below. |
| |
| |
| |
| |
| Name: |
| Address: |

Tex. Loc. Gov. Code, Sec. 211.006 (d) If a proposed change to a regulation or boundary is protested in accordance with this subsection, the proposed change must receive, in order to take effect, the affirmative vote of at least three-fourths of all members of the governing body. The protest must be written and signed by the owners of at least 20 percent of either: (1) the area of the lots or land covered by the proposed change; or (2) the area of the lots or land immediately adjoining the area covered by the proposed change and extending 200 feet from that area.





To Whom It May Concern:

You are hereby notified that the City of Rockwall Planning and Zoning Commission and City Council will consider the following application:

Case No. Z2019-017: 1451 FM 1141

Hold a public hearing to discuss and consider a request by Lance Tyler of Marc Development, LLC for the approval of a zoning change from an Agricultural (AG) District to a Planned Development District for Two-Family (2F) District land uses to allow townhomes on a 1.27-acre tract of land identified as Tract 29 & 29-1 of the S. S. McCurry Survey, Abstract No. 146, City of Rockwall, Rockwall County, Texas, zoned Agricultural (AG) District, situated within the SH-205 By-Pass Overlay (SH-205 BY-OV) District, addressed as 1451 FM-1141, and take any action necessary.

For the purpose of considering the effects of such a request, the Planning and Zoning Commission will hold a public hearing on **Tuesday**, **9/10/2019** at **6:00 p.m.**, and the City Council will hold a public hearing on **Monday**, **9/16/2019** at **6:00 p.m.**. These hearings will be held in the City Council Chambers at City Hall, 385 S. Goliad Street.

As an interested property owner, you are invited to attend these meetings. If you prefer to express your thoughts in writing please return the form to:

Korey Brooks Rockwall Planning and Zoning Dept. 385 S. Goliad Street Rockwall, TX 75087

You may also email your comments to the Planning Department at planning@rockwall.com. If you choose to email the Planning Department please include your name and address for identification purposes.

Your comments must be received by 9/16/2019 to ensure they are included in the information provided to the City Council.

Sincerely,

Ryan Miller, AICP
Director of Planning & Zoning

DI EACE DETURN THE DELOW FORM





MORE INFORMATION ON THIS CASE CAN BE FOUND ON THE CITY'S WEBSITE: HTTPS://SITES.GOOGLE.COM/SITE/ROCKWALLPLANNING/DEVELOPMENT-CASES

| TELASE RETORNATIVE BELOW FORM | |
|-------------------------------------------------------------------------------------|--|
| Case No. Z2019-017: 1451 FM 1141 | |
| Please place a check mark on the appropriate line below: | |
| ☑ I am in favor of the request for the reasons listed below. | |
| ☐ I am opposed to the request for the reasons listed below. | |
| To improve the possibilities of future use. | |
| | |
| | |
| Name: Freil B. Janner Melda R Sanger | |
| Name: Seciel B. Janner Melda & Sanner Address: 1004 M. Harrison, Misst, Sy 76691 | |

Tex. Loc. Gov. Code, Sec. 211.006 (d) If a proposed change to a regulation or boundary is protested in accordance with this subsection, the proposed change must receive, in order to take effect, the affirmative vote of at least three-fourths of all members of the governing body. The protest must be written and signed by the owners of at least 20 percent of either: (1) the area of the lots or land covered by the proposed change; or (2) the area of the lots or land immediately adjoining the area covered by the proposed change and extending 200 feet from that area.

From: Miller, Ryan
To: Brooks, Korey
Subject: FW: Townhomes

Date: Tuesday, September 10, 2019 12:33:28 PM

Attachments: image003.png

image004.png

RYAN C. MILLER, AICP

DIRECTOR OF PLANNING & ZONING
• PLANNING & ZONING DIVISION
• CITY OF ROCKWALL 972.772.6441 OFFICE

RMILLER@ROCKWALL.COM

385 S. GOLIAD STREET • ROCKWALL, TX 75087

HELPFUL LINKS | <u>CITY OF ROCKWALL WEBSITE</u> | <u>PLANNING & ZONING DIVISION WEBSITE</u> | <u>MUNICIPAL CODE WEBSITE</u> <u>GIS DIVISION WEBSITE</u> | <u>CITY OF ROCKWALL INTERACTIVE MAPS</u> | <u>UNIFIED DEVELOPMENT CODE</u>

NOTES

From: Bruce Foith

Sent: Tuesday, September 10, 2019 12:23 PM **To:** Miller, Ryan <RMiller@rockwall.com> **Cc:** Pruitt, Jim <JimPruitt@rockwall.com> **Subject:**

Townhomes

We won't burden you with a lot of details since we are certain you have heard it all.

We strongly oppose the townhome project, z2019-017, at JKB & FM1141.

- 1. Density issues
- 2. Access to the town homes residents, delivery.
- 3. Design

Please, do not support this project!

Bruce & Lorna Foith 1087 Shady Lane Drive Rockwall 75087 972-832-0364

^{1: &}lt;u>APPOINTED AND ELECTED OFFICIALS</u>: BY REPLYING ALL TO THIS EMAIL YOU MAY BE IN VIOLATION OF THE TEXAS OPEN MEETINGS ACT. PLEASE REPLY ONLY TO THE SENDER.

²: PLEASE NOTE THAT ANY CORRESPONDENCE SENT TO CITY STAFF MAY BECOME PUBLIC RECORD

From: <u>Carri Noggle</u>
To: <u>Brooks, Korey</u>

Subject: John King/66 Townhomes

Date: Monday, August 26, 2019 4:57:08 PM

Attachments: image1.png

I have just heard of a plan to put townhomes right outside the entrance of our neighborhood. I would like it to be stated that I am against the building of these townhomes. We are losing green space at a ridiculously fast rate all around us. This area is becoming increasingly busy and congested, to turn left out of our neighborhood can be very risky at certain times of the day because of the traffic and speed at which people are driving on John King. Also, according to this comprehensive plan put out by the City of Rockwall, townhomes do not conform, as the lots would be in no way similar to the lots in the stone creek subdivision. Not to mention the flooding and drainage issue that this area is already experiencing, and will worsen with every new construction.

Concerned Citizen, Carri Noggle

?

From: Planning
To: Brooks, Korey

Subject: FW: Case Z2019-017 Townhouses

Date: Tuesday, September 10, 2019 10:48:30 AM

From: C Sparrow [mailto:ladycbird@mypbmail.com]

Sent: Tuesday, September 10, 2019 9:55 AM

To: Planning <planning@rockwall.com> **Subject:** Case Z2019-017 Townhouses

Korey -

As a citizen who will be directly affected by the proposed townhouses near the intersection of 1141 and John King, please know that I am strongly opposed to this project. Two words sum up my opposition: access and density. The proposed homes will only be accessable by an alley. What??? I don't care how long the driveways are (40' is proposed) and how many vehicles they will hold (4), ALL residents, delivery trucks, service vans, etc will travel up an alley! This is not acceptable. Children walking to the school bus stop will probably walk between houses on Hidden Lakes Drive, which will share that alley, to avoid alley traffic. Vehicles coming in opposite directions will not have room to pass each other. For that reason alone, this project should not be approved.

And the proposed density (12 homes on a little more than an acre of land) does not go along with the neighborhood standards or the city's own comprehensive development plan.

Please deny this project!

Thank you for your time.

Charlene Sparrow

1245 Highbluff Lane

Rockwall 75087

| | Case No. 22019-017: 1451 FM 1141 |
|-------|----------------------------------------------------------------|
| | Please place a check mark on the appropriate line below: |
| | ☐ I am in favor of the request for the reasons listed below. |
| | am opposed to the request for the reasons listed below. |
| (| Decreased property wille inconsistent wexisting propert |
| | height (3) increases begins sof traffic in faraind area conver |
| | of rights to penceful & quiet property enjoyment (5) Visual |
| 0110 | Leyesar & exposure to mole accessive noise were to |
| ira | Mand Dexecution & removed of muture trees to allow to |
| p 200 | Construction of the property exposing texisting residents |

Address: for eyecosive noise, light in easilon from cars heddings to Sec. 211.006 (d) If a proposed change to a regulation or boundary is protested in accordance with this subsection, the proposed change must receive, in order to take effect, the affirmative vote of at least three-fourths of all members of the governing body. The protest must be written and signed by the owners of at least 20 percent of either: (1) the area of the lots or land covered by the proposed change; or (2) the area of the lots or land immediately adjoining the area covered by the proposed change and extending 200 feet from that area.

PLEASE SEE LOCATION MAP OF SUBJECT PROPERTY ON THE BACK OF THIS NOTICE

1421 White Water 40

| | HTTP- //SITES. | GOOGLE.COM/SITL, | | | | |
|----------------------|----------------------------|------------------|-------|----------|----|--|
| PLEASE RETUI | RN THE BELOW FORM | | | / | | |
| Case No. Z2019-017 | : 1451 FM 1141 | | | | | |
| Please place a check | mark on the appropriate | e line below: | | | | |
| ☐ I am in favor of t | he request for the reasons | listed below. | | | | |
| am opposed to | the request for the reasor | s listed below. | | | | |
| will | reduce prope | rty value | of my | 1 hone | | |
| | | | | | | |
| | | | | | | |
| Name: | ory Steinber | 9 | | | | |
| | 379 Whi | 9 | Lane | Rockwall | TX | |

Tex. Loc. Gov. Code, Sec. 211.006 (d) If a proposed change to a regulation or boundary is protested in accordance with this subsection, the proposed change must receive, in order to take effect, the affirmative vote of at least three-fourths of all members of the governing body. The protest must be written and signed by the owners of at least 20 percent of either: (1) the area of the lots or land covered by the proposed change; or (2) the area of the lots or land immediately adjoining the area covered by the proposed change and extending 200 feet from that area.

From:

To: Brooks, Korey

Subject: Development going in at FM1141 and JK (Project Number Z2019-017).

Date: Tuesday, August 27, 2019 12:37:48 PM

Hi Korey,

Re: Z2019-017

I hope you are doing well. I am writing about this proposed development at FM1141 and JK. My husband and I oppose it as initiated now. It does not conform to the Comprehensive Plan for our district, SF Medium Density. Additionally, the three story homes don't fit in with any of the surrounding ones. We are a 1-2 story development. These units will loom over neighbors' yards.

It needs more of a barrier between the homes and JK than a four foot wrought iron fence. JK might transition to a state highway and homes along JK have further setbacks to help alleviate the road noise. There is also no access to this development except through the already crowded alley. I don't see room for visitor parking either.

Lastly, a neighbor noticed the survey plat (Page 20) mentions Caruth Lakes Phase 6. What does that mean? We have already finished building Phase 6. Who will manage these townhomes and their private park?

Thank you!

Donna Dorman

From: <u>Harry Green</u>
To: <u>Brooks, Korey</u>

Subject: Housing Plan 1141 and John King
Date: Monday, August 26, 2019 10:30:40 PM

Please be aware we are opposed to subject plan. We have not had official notice of this planned housing.

Harry & Elvina Green 1235 Waters Edge Drive

Sent from my iPhone

To Whom It May Concern:

You are hereby notified that the City of Rockwall Planning and Zoning Commission and City Council will consider the following application:

Case No. Z2019-017: 1451 FM 1141

Hold a public hearing to discuss and consider a request by Lance Tyler of Marc Development, LLC for the approval of a zoning change from an Agricultural (AG) District to a Planned Development District for Two-Family (2F) District land uses to allow townhomes on a 1.27-acre tract of land identified as Tract 29 & 29-1 of the S. S. McCurry Survey, Abstract No. 146, City of Rockwall, Rockwall County, Texas, zoned Agricultural (AG) District, situated within the SH-205 By-Pass Overlay (SH-205 BY-OV) District, addressed as 1451 FM-1141, and take any action necessary.

For the purpose of considering the effects of such a request, the Planning and Zoning Commission will hold a public hearing on **Tuesday**, **9/10/2019** at **6:00 p.m.**, and the City Council will hold a public hearing on **Monday**, **9/16/2019** at **6:00 p.m.** These hearings will be held in the City Council Chambers at City Hall, 385 S. Goliad Street.

As an interested property owner, you are invited to attend these meetings. If you prefer to express your thoughts in writing please return the form to:

Korey Brooks Rockwall Planning and Zoning Dept. 385 S. Goliad Street Rockwall, TX 75087

You may also email your comments to the Planning Department at planning@rockwall.com. If you choose to email the Planning Department please include your name and address for identification purposes.

Your comments must be received by 9/16/2019 to ensure they are included in the information provided to the City Council.

Sincerely,

Ryan Miller, AICP Director of Planning & Zoning

PLEASE RETURN THE BELOW FORM

USE THIS QR CODE TO GO DIRECTLY TO THE WEBSITE



MORE INFORMATION ON THIS CASE CAN BE FOUND ON THE CITY'S WEBSITE: HTTPS://SITES.GOOGLE.COM/SITE/ROCKWALLPLANNING/DEVELOPMENT-CASES

| nse No. Z2019-017: 1451 FM 1141 |
|---------------------------------------------------------------------------------|
| ease place a check mark on the appropriate line below: |
|] I am in favor of the request for the reasons listed below. |
| I am opposed to the request for the reasons listed below. |
| See attached |
| |
| |
| |
| Name: John & Newly Lahair Address: 1174 Crystal Lake Dr., Rockwell, TX 75087 |
| Address: 1174 Crystal Lake Dr., Rockwell, TX 75087 |

Tex. Loc. Gov. Code, Sec. 211.006 (d) If a proposed change to a regulation or boundary is protested in accordance with this subsection, the proposed change must receive, in order to take effect, the affirmative vote of at least three-fourths of all members of the governing body. The protest must be written and signed by the owners of at least 20 percent of either: (1) the area of the lots or land covered by the proposed change; or (2) the area of the lots or land immediately adjoining the area covered by the proposed change and extending 200 feet from that area.

Reasons for opposal to: Case No. 72019-017 1451 FM 1141 From: John and Nealy Lakair 1174 Cryptal Lake Dr. Rockwall, TX 75087 1. We (11.74 Crystal Lake Dr.) will be broked Up directly to drivewup of townhomer Joo Close' Marrow allegway. Loops as though each house on the allegway will be the same way. Accidents are bound to happen 2. We believe the townhomes will decrease the value of our home. 3. Townhomes will likely turn into rental graperties in approximately 4-5 years. 4. Our subdivision streets are already congested with parked cars. We don't need 15 or more cars to deal with. 5. More litter everywhere. Townhomes will be ege-sore to our neighborhook.

Zoning & Specific Use Permit Input Form

| Case Number * |
|--------------------------------------------------------------------------------------------------------------------------------------------------------------------------------------------|
| Please provide the Case Reference Number of the Zoning or Specific Use Permit (SUP) request that you are providing input on (Example: Z2019-001). |
| |
| Z2019-017:1451 FM1141 |
| |
| |
| Please place a check mark on the appropriate line below: * |
| I am in favor of the request. |
| |
| ✓ I am in opposition to the request. |
| |
| Please provide any additional information concerning your support or |
| opposition to the request. |
| |
| No other 2f zoning designation is anywhere near the proposed site. The proposed zoning |
| change would have negative effects on existing property owners due to overcrowding a small parcel of land, and the loss of privacy due to overlooking. The 2f zoning designation is out of |
| character for the existing single family dwellings near by. |
| |
| |
| Deem and ant Information |
| Respondent Information |
| Please provide your information. |
| |
| First Name * |
| First Name |
| Josh |
| |

| Last Name * | |
|---------------------|--|
| Gard | |
| | |
| | |
| Address * | |
| 1395 bay line dr | |
| | |
| City * | |
| Rockwall | |
| | |
| | |
| State * | |
| Texas | |
| | |
| Zip Code * | |
| 75077 | |
| 75077 | |
| | |
| Email Address * | |
| jgard2522@yahoo.com | |
| | |
| Diamental and | |
| Phone Number | |
| | |

| Please | check | all | that | apply: | * |
|--------|-------|-----|------|--------|---|
| | | | | | |

| ✓ I live nearby the proposed Zoning or Specific Use Permit (SUP) request. |
|-----------------------------------------------------------------------------------|
| I work nearby the proposed Zoning or Specific Use Permit (SUP) request. |
| I own property nearby the proposed Zoning or Specific Use Permit (SUP) request. |
| I own a business nearby the proposed Zoning or Specific Use Permit (SUP) request. |
| Other: |
| |
| How did you hear about this Zoning or Specific Use Permit (SUP) request? * |
| I received a property owner notification in the mail. |
| I read about the request on the City's website. |
| I saw a zoning sign on the property. |
| I read about the request in the Rockwall Herald Banner. |
| My neighbors told me about the request. |
| Other: |
| |

This content is neither created nor endorsed by Google.

Please place a check mark on the appropriate line below:

| I am in favor of the request for the reasons listed below.

| I am opposed to the request for the reasons listed below.

| Don't want town house in a residential neighborhood:

| Name: Kenneth Whisenheut Address: 1130 Midden Laker Way

<u>Tex. Loc. Gov. Code, Sec. 211.006 (d)</u> If a proposed change to a regulation or boundary is protested in accordance with this subsection, the proposed change must receive, in order to take effect, the affirmative vote of at least three-fourths of all members of the governing body. The protest must be written and signed by the owners of at least 20 percent of either: (1) the area of the lots or land covered by the proposed change; or (2) the area of the lots or land immediately adjoining the area covered by the proposed change and extending 200 feet from that area.

From: KIMBERLEY Brooks
To: Brooks, Korey

Subject: Zoning for Caruth Lakes Area

Date: Monday, August 26, 2019 4:35:00 PM

Dear planning and zoning personnel,

I would like to voice my displeasure for the new zoning Plans in the Caruth Lakes division area. From what I understand there are plans for 3 story townhomes in this development? Does this comply with the planned medium density development? I am worried about the impact on traffic, utilities and neighborhoods.

Thank you Kim Brooks Caruth Lakes resident

Sent from my iPhone

Case No. Z2019-017: 1451 FM 1141

Please place a check mark on the appropriate line below:

I am in favor of the request for the reasons listed below.

am opposed to the request for the reasons listed below.

The townhomes will have alley access only, no front parking. Traffic in alley whether cars, delivery people, workman, etc. would be parking in our neighborhood in Front of our houses & walking through our properties.

Name: Larry & Jeanie Lott

Address: 1401 Bay Line Dr

Tex. Loc. Gov. Code, Sec. 211.006 (d) If a proposed change to a regulation or boundary is protested in accordance with this subsection, the proposed change must receive, in order to take effect, the affirmative vote of at least three-fourths of all members of the governing body. The protest must be written and signed by the owners of at least 20 percent of either: (1) the area of the lots or land covered by the proposed change; or (2) the area of the lots or land immediately adjoining the area covered by the proposed change and extending 200 feet from that area.

From: Linda Shindoll
To: Brooks, Korey

Subject: Planned Development 1141 & John King Date: Monday, August 26, 2019 4:49:15 PM

Hello. I just found out about a planned townhouse development at 1141 & John King. I did not receive a letter or notification concerning this change. Your email address was given to me so that I can respond.

I am opposed to this planned development.

Linda J. Shindoll 1415 Crescent Cove Dr. 214 403 6098

Sent from Yahoo Mail on Android

From: <u>Miller, Ryan</u>
To: <u>Brooks, Korey</u>

Subject: FW: Z2019-017:1451 Fm 1141

Date: Tuesday, September 03, 2019 8:28:08 AM

RYAN C. MILLER, AICP
DIRECTOR OF PLANNING & ZONING • PLANNING & ZONING DIVISION • CITY OF ROCKWALL
972.772.6441 OFFICE
RMILLER@ROCKWALL.COM
385 S. GOLIAD STREET • ROCKWALL, TX 75087

HELPFUL LINKS | CITY OF ROCKWALL WEBSITE | PLANNING & ZONING DIVISION WEBSITE | MUNICIPAL CODE WEBSITE | GIS DIVISION WEBSITE | CITY OF ROCKWALL INTERACTIVE MAPS | UNIFIED DEVELOPMENT CODE

NOTES

1: APPOINTED AND ELECTED OFFICIALS: BY REPLYING ALL TO THIS EMAIL YOU MAY BE IN VIOLATION OF THE TEXAS OPEN MEETINGS ACT. PLEASE REPLY ONLY TO THE SENDER.
2: PLEASE NOTE THAT ANY CORRESPONDENCE SENT TO CITY STAFF MAY BECOME PUBLIC RECORD

----Original Message-----

From: Planning

Sent: Tuesday, September 3, 2019 8:23 AM To: Miller, Ryan <RMiller@rockwall.com> Subject: FW: Z2019-017:1451 Fm 1141

----Original Message-----

From: Mark Fake

Sent: Monday, September 2, 2019 3:18 PM
To: Planning <planning@rockwall.com>
Cc: kimdeatonfake84@gmail.com
Subject: Z2019-017:1451 Fm 1141

To: Ryan Miller

Director of Planning and Zoning

From: Mark and Kim Fake 1403 White Water Ln. Rockwall, Tx 75087 ph.: 214-394-0827

Mr. Miller and City Council Members,

Concerning Case #Z2019-017:1451 Fm 1141, I am opposed for the following reasons:

1. All homes in the vicinity are single family homes that share a common alleyway with the property. The alley will

be congested.

- 2. The city council has in the past consistently monitored lot sizes of developments along John King, and has been vigilant in NOT approving changes to lot sizes asked for by developers that would help over saturate the areas roads and utilities. Planning and Zoning should NOT approve this change as well.
- 3. The information that I have seen jams as many as 15 "townhomes" into a space that the adjoining neighborhood would have only built three or four homes. This proposal would jam 15 families into a space, just to maximize profit for a developer, instead of thinking about the surrounding neighborhood.
- 4. This plan would likely add fifteen or more cars to the roadways, and 15 more trash pick-ups which will certainly cause problems in the alleyway with litter, traffic, and noise. If this proposal was to build a few single family homes, then I would be all for it.
- 5. The homeowners I have spoken to about this are worried that the "townhomes" will likely become rental properties in relatively short order.
- 6. There would be no servicing these properties from the John King side, so all deliveries and services (UPS/Fedex/USPS-Mail/Pizzas/Phone/Internet/Furniture/Moving vans etc.) would have to be conducted in the alley where there is only room for a single vehicle. This would make it a mess for those of us that live on or near this alley.
- 7. The proposed plans are for too many homes jammed too tightly together. The appearance would be row houses, or more simply put, a concrete jungle, and an eyesore. The plan looks like it calls for carports, and not garages, so it would invite theft of vehicles left out overnight. Our neighborhood has already been susceptible to car break ins.

Thank you for your consideration,

Mark Fake

From: <u>Miller, Ryan</u>
To: <u>Brooks, Korey</u>

Subject: FW: 1141 and John king

Date: Wednesday, August 28, 2019 7:58:38 AM

Attachments: <u>image001.jpg</u>

image003.png image004.png image005.jpg

FYI ...

RYAN C. MILLER, AICP

DIRECTOR OF PLANNING & ZONING • PLANNING & ZONING DIVISION • CITY OF ROCKWALL 972.772.6441 OFFICE

RMILLER@ROCKWALL.COM

385 S. GOLIAD STREET • ROCKWALL, TX 75087

HELPFUL LINKS | <u>CITY OF ROCKWALL WEBSITE</u> | <u>PLANNING & ZONING DIVISION WEBSITE</u> | <u>MUNICIPAL CODE WEBSITE</u> GIS DIVISION WEBSITE | <u>CITY OF ROCKWALL INTERACTIVE MAPS</u> | <u>UNIFIED DEVELOPMENT CODE</u>

NOTES

From: MARTHA GRIFFEY <griffey4@sbcglobal.net>

Sent: Tuesday, August 27, 2019 7:02 PM **To:** Miller, Ryan <RMiller@rockwall.com>

Subject: 1141 and John king

I am wanting to express concern about the small parcel of land and the proposed plan for the townhomes at the intersection of 1141 and John King. It is concerning to have 3 story townhomes on such a small amount of land. I watched the live broadcast of the meeting when Mr. Tyler said the homes would fit in with style of homes in Caruth. I cannot see that his drawing shows they would. Maybe if they were being built close to Park Place homes off Washington.

This area along John King is becoming overcrowded already with all the development.

Martha Griffey

Sent from Yahoo Mail on Android

^{1: &}lt;u>APPOINTED AND ELECTED OFFICIALS</u>: BY REPLYING ALL TO THIS EMAIL YOU MAY BE IN VIOLATION OF THE TEXAS OPEN MEETINGS ACT. PLEASE REPLY ONLY TO THE SENDER.

²: PLEASE NOTE THAT ANY CORRESPONDENCE SENT TO CITY STAFF MAY BECOME PUBLIC RECORD

From: Melanie Ryder
To: Brooks, Korey
Subject: Zoning change

Date: Monday, August 26, 2019 6:35:25 PM

Attachments: image1.jpeg

To whom it may concern,

I am a Caruth Lakes resident, located at 1383 Waters Edge Dr and I oppose the proposed zoning change at the corner of 1141 and John King. My residence would be directly affected by this zoning change and I strongly disagree against it. I have seen the proposed development (to put 15 town homes on a 1.25 acre lot) and I disapprove. In my opinion, it will decrease the value of our neighborhood. It will also make the traffic through the proposed shared alley very difficult. In Rockwall's comprehensive plan it says that corner is zoned for medium density and what is planned and this proposed development does not conform to the planning. I am attaching the rediculous proposal and hope that you see this is not in Rockwall's best interest.

Melanie Ryder

| Case No. Z2019-017: 1451 FM 1141 |
|----------------------------------------------------------------------------------------------------------------------------------------------------|
| Please place a check mark on the appropriate line below: |
| ☐ I am in favor of the request for the reasons listed below. |
| I am opposed to the request for the reasons listed below. |
| > Inadequate parking (no street access parking other than Caruth lakes reighborhood. > Population density - cramming 15 units on less than 2 |
| > Population density - cramming 15 units on less than 2 |
| acres. > roperty value diminishment - At least 3 will tower |
| Name: Michael Aaron McGrew over our back force |
| Address: 1160 Crystal Lake Dr. giving full, unobstructed |
| View |

I LEADE INCIDENT THE PERUND I JAM.

Tex. Loc. Gov. Code, Sec. 211.006 (d) If a proposed change to a regulation or boundary is protested in accordance with this subsection, the proposed change must receive, in order to take effect, the affirmative vote of at least three-fourths of all members of the governing body. The protest must be written and signed by the owners of at least 20 percent of either: (1) the area of the lots or land covered by the proposed change; or (2) the area of the lots or land immediately adjoining the area covered by the proposed change and extending 200 feet from that area.

To Whom It May Concern:

You are hereby notified that the City of Rockwall Planning and Zoning Commission and City Council will consider the following application:

Case No. Z2019-017: 1451 FM 1141

Hold a public hearing to discuss and consider a request by Lance Tyler of Marc Development, LLC for the approval of a zoning change from an Agricultural (AG) District to a Planned Development District for Two-Family (2F) District land uses to allow townhomes on a 1.27-acre tract of land identified as Tract 29 & 29-1 of the S. S. McCurry Survey, Abstract No. 146, City of Rockwall, Rockwall County, Texas, zoned Agricultural (AG) District, situated within the SH-205 By-Pass Overlay (SH-205 BY-OV) District, addressed as 1451 FM-1141, and take any action necessary.

For the purpose of considering the effects of such a request, the Planning and Zoning Commission will hold a public hearing on Tuesday, 9/10/2019 at 6:00 p.m., and the City Council will hold a public hearing on Monday, 9/16/2019 at 6:00 p.m. These hearings will be held in the City Council Chambers at City Hall, 385 S. Goliad Street.

As an interested property owner, you are invited to attend these meetings. If you prefer to express your thoughts in writing please return the form

Korey Brooks Rockwall Planning and Zoning Dept. 385 S. Goliad Street Rockwall, TX 75087

You may also email your comments to the Planning Department at planning@rockwall.com. If you choose to email the Planning Department please include your name and address for identification purposes.

Your comments must be received by 9/16/2019 to ensure they are included in the information provided to the City Council.

Sincerely,

Ryan Miller, AICP Director of Planning & Zoning





MORE INFORMATION ON THIS CASE CAN BE FOUND ON THE CITY'S WEBSITE: HTTPS://SITES.GOOGLE.COM/SITE/ROCKWALLPLANNING/DEVELOPMENT-CASES

| | | |
|--|------|--|
| | | |
| | | |

PLEASE RETURN THE RELOW FORM

Case No. Z2019-017: 1451 FM 1141

Please place a check mark on the appropriate line below:

I am in favor of the request for the reasons listed below.

I am opposed to the request for the reasons listed below.

Lack of parking must enter + exit from alley !
where would they park; bisitors park, MailBoxes?
Inconsitent with neighborhool.
Name: Pot Allen

1381 Crescent Cove Dr. Address:

Tex. Loc. Gov. Code, Sec. 211.006 (d) If a proposed change to a regulation or boundary is protested in accordance with this subsection, the proposed change must receive, in order to take effect, the affirmative vote of at least three-fourths of all members of the governing body. The protest must be written and signed by the owners of at least 20 percent of either: (1) the area of the lots or land covered by the proposed change; or (2) the area of the lots or land immediately adjoining the area covered by the proposed change and extending 200 feet from that area.

September 10, 2019

Re:

Proposed Luxury Town Homes

Off of 1141 and John King

Dear Commission Members:

I, Pat Atkins, are in favor of the Proposed Luxury Town Homes. These individually plotted and platted Single-Family Owned Luxury Town Homes will be complementary to the area. At a price of \$450,000 a unit, it will provide somewhere around \$5,400,000.00 more in City Tax revenue for the City of Rockwall. Saddle Star Estates, which is a high-end neighborhood coming in on the North side of town on John King, welcomes it and see's the need and value behind it.

Sincerely,

bink Pathins

-0029E2C96527418...

Pat Atkins Director of Land Development and Acquisitions Saddle Star Land Development L.L.C.
3076 Hays Ln.
Rockwall , Texas 75087
972-388-6383
kpatatkins@yahoo.com

From: Planning
To: Brooks, Korey

Subject: FW: Proposed AT&T cell tower

Date: Wednesday, September 11, 2019 11:21:06 AM

Attachments: image003.png

image004.png

RYAN C. MILLER, AICP

DIRECTOR OF PLANNING & ZONING • PLANNING & ZONING DIVISION • CITY OF ROCKWALL 972.772.6441 OFFICE

RMILLER@ROCKWALL.COM

385 S. GOLIAD STREET • ROCKWALL, TX 75087

HELPFUL LINKS | <u>CITY OF ROCKWALL WEBSITE</u> | <u>PLANNING & ZONING DIVISION WEBSITE</u> | <u>MUNICIPAL CODE WEBSITE</u> GIS DIVISION WEBSITE | <u>CITY OF ROCKWALL INTERACTIVE MAPS</u> | <u>UNIFIED DEVELOPMENT CODE</u>

NOTES

From: Paul Fullington

Sent: Tuesday, September 10, 2019 5:03 PM **To:** Planning <planning@rockwall.com> **Subject:** Proposed AT&T cell tower

09/10/2019

Planning and Zoning Dept.

As a fox chase resident I oppose the construction of an AT&T cell tower across the street from our neighborhood. Ironically, the site for the tower is not too far from the proposed helipad that Presbyterian Hospital wanted to also place across the street from our neighborhood. We fought that battle and the helipad was relocated but flyovers over the Fox Chase neighborhood sometimes continue to this day despite Hospital promises that that would not happen. Big business does not always keep its promises.

A drive through of our neighborhood would show you just how well kept the homeowners keep their properties. Three years ago my wife and I drove to every neighborhood in Rockwall that sends their kids to

 $^{^{1}}$: <u>APPOINTED AND ELECTED OFFICIALS</u>: BY <u>REPLYING ALL</u> TO THIS EMAIL YOU MAY BE IN VIOLATION OF THE TEXAS OPEN MEETINGS ACT. PLEASE REPLY ONLY TO THE SENDER.

 $^{^2}$: PLEASE NOTE THAT ANY CORRESPONDENCE SENT TO CITY STAFF MAY BECOME PUBLIC RECORD

Rockwall Heath HS, to scout for suitable neighborhoods to host The Rockwall Heath HS March a thon for which we were the directors. We found that Chandlers Landing and Fox Chase had the best well kept neighborhoods and we marched in those neighborhoods.

We realize that we are strategically in a great location and maintaining our property values is important to us because our homes are an investment. A cell tower next to our neighborhood has the potential to devalue our homes.

A cell tower across the street from our homes places a risk of exposure to radiation. We don't need promises from AT&T that the risk of exposure is not real. And why is it acceptable to place our firefighters at great risk of radiation exposure? Don't we owe them more? Please do not place another cell tower next to Fox Chase.

There must be a industrial area where this tower can be placed.

Thanks,

Paul Fullington 3134 Oak Dr Rockwall, TX 75032

214-546-7381

Zoning & Specific Use Permit Input Form

Case Number * Please provide the Case Reference Number of the Zoning or Specific Use Permit (SUP) request that you are providing input on (Example: Z2019-001). Z2019-017 Please place a check mark on the appropriate line below: *

I am in favor of the request.

I am in opposition to the request.

Please provide any additional information concerning your support or opposition to the request.

I'm highly opposed to the rezoning of the listed property. First of all, there are no multifamily units in this entire single family housing. The only access would be the alleys designed for single family subdivision and parking in the back by alleyways also. How would deliveries, emergency personnel and other services get to the condos. The fact that 3 story units would be looking into our backyards and homes is very concerning. I guarantee that not one family would have purchased a home in this subdivision with condos already in place. There would be no way home values could maintain the value with such condos. This is a poor attempt in cramming multifamily housing on to a small piece of property for financial gain. I would think that the city council and town members would feel the same way if they received a letter concerning their neighborhood.

Thank you

Reade Denny

| Respondent Information |
|----------------------------------|
| Please provide your information. |
| First Name * |
| Reade |
| |
| Last Name * |
| Denny |
| |
| Address * |
| 1415 WHITE WATER LN |
| |
| City * |
| ROCKWALL |
| |
| State * |
| Texas |
| |
| Zip Code * |
| 75087 |
| |

Email Address *

| Phone Number |
|-----------------------------------------------------------------------------------|
| 469-432-4070 |
| |
| Please check all that apply: * |
| ☐ I live nearby the proposed Zoning or Specific Use Permit (SUP) request. |
| I work nearby the proposed Zoning or Specific Use Permit (SUP) request. |
| ✓ I own property nearby the proposed Zoning or Specific Use Permit (SUP) request. |
| I own a business nearby the proposed Zoning or Specific Use Permit (SUP) request. |
| Other: |
| |
| How did you hear about this Zoning or Specific Use Permit (SUP) request? * |
| I received a property owner notification in the mail. |
| I read about the request on the City's website. |
| I saw a zoning sign on the property. |
| I read about the request in the Rockwall Herald Banner. |
| My neighbors told me about the request. |
| Other: |

This content is neither created nor endorsed by Google.

Google Forms

 From:
 Rebecca Gray

 To:
 Brooks, Korey

Subject: Proposed zoning change

Date: Tuesday, August 27, 2019 5:43:49 PM

Hi there, I am a resident of Caruth Lakes and strongly oppose the zoning change of the NW corner of 1141 and John King. I moved to this neighborhood 8 years ago from a south side neighborhood because of the open space, less traffic and scenic charm. I loved living here. But our city is doing everything possible to destroy everything I and many others appreciated. We see more and more trees being destroyed, more land being cleared for development, every day. The residents don't want these changes but nobody seems to care. That particular piece of land is way too small for multi-family homes. There is no common sense to this proposal. Please, for the love of all things good, please abort this proposal and leave just a tiny bit of what your residents enjoy - green space, homes for wild critters, a little scenery. Stop destroying our town and trying to turn it into Plano. If we wanted to live in Plano, we would.

Respectfully, Rebecca Gray

Sent from my iPhone

From: Planning
To: Brooks, Korey

Subject: FW: Property under consideration Z2019-017

Date: Thursday, September 05, 2019 10:10:21 AM

From: Robbie LeMore

Subject: Property under consideration Z2019-017

Attn:

Planning & Zoning Commission Members

Jonathan Lyons - Chair Annie Fishman Eric Chodun –Vice Chair Mark Moeller Jerry Welch Tracey Logan John Womble

I want to voice my reasons for opposing this for your consideration.

- 1. Too small an area for that many properties.
- 2. Appears to be very high density for 1.2 acres
- 2. Three-story size...They will be looking directly into the back yards of the people across the alley
- 3. Only rear entry to homes. What an odd concept? Why do this?
- 4. Where will guests park when they visit? Perhaps blocking the existing alley?

Thank you.

Robbie LeMore

1225 Bay Line Drive

Rockwall, TX 75087

From: Stacie Bray
To: Brooks, Korey

Subject: Concern about high density development Date: Wednesday, August 28, 2019 7:55:55 AM

Hi!

I am a current resident of Caruth Lakes, off John King Blvd. I am writing to express my concern about the possible development coming.

My concern is that it is a high density complex (3 stories) that would not fit in with our single unit medium density housing and the sharing of a small alley for access.

This complex won't have a street in front for visitor parking and will most definitely cause traffic and parking issues.

It seems Rockwall is eager to develop every inch of land even if it not in the best interest of its current residents. I also also have a valid concern of a decrease in my property value because of this housing coming in right by my house.

Thank you for considering my concerns, Stacie Bray

Sent from my iPhone

From: Planning
To: Brooks, Korey

Subject: FW: No to the townhomes!!

Date: Wednesday, August 28, 2019 8:20:19 AM

From: Taylor Pointer

Sent: Tuesday, August 27, 2019 4:45 PM **To:** Planning cplanning@rockwall.com>

Subject: No to the townhomes!!

Please vote NO to the townhomes on 1114 and John king being proposed tomorrow night. These will be run down in no time and can compromise all of our home values.

Sincerely, Taylor Pointer 602 Williams st Rockwall, TX 75087

Sent from my iPhone



NOTICE OF PUBLIC HEARING CITY OF ROCKWALL, PLANNING & ZONING DEPARTMENT

PHONE: (972) 771-7745

EMAIL: PLANNING@ROCKWALL.COM

To Whom It May Concern:

You are hereby notified that the City of Rockwall Planning and Zoning Commission and City Council will consider the following application:

Case No. Z2019-017: 1451 FM 1141

Hold a public hearing to discuss and consider a request by Lance Tyler of Marc Development, LLC for the approval of a zoning change from an Agricultural (AG) District to a Planned Development District for Two-Family (2F) District land uses to allow townhomes on a 1.27-acre tract of land identified as Tract 29 & 29-1 of the S. S. McCurry Survey, Abstract No. 146, City of Rockwall, Rockwall County, Texas, zoned Agricultural (AG) District, situated within the SH-205 By-Pass Overlay (SH-205 By-OV) District, addressed as 1451 FM-1141, and take any action necessary.

For the purpose of considering the effects of such a request, the Planning and Zoning Commission will hold a public hearing on **Tuesday**, 9/10/2019 at 6:00 p.m., and the City Council will hold a public hearing on **Monday**, 9/16/2019 at 6:00 p.m. These hearings will be held in the City Council Chambers at City Hall, 385 S. Goliad Street.

As an interested property owner, you are invited to attend these meetings. If you prefer to express your thoughts in writing please return the form to:

Korey Brooks Rockwall Planning and Zoning Dept. 385 S. Goliad Street Rockwall, TX 75087

You may also email your comments to the Planning Department at planning@rockwall.com. If you choose to email the Planning Department please include your name and address for identification purposes.

Your comments must be received by 9/16/2019 to ensure they are included in the information provided to the City Council.

Sincerely,

Ryan Miller, AICP
Director of Planning & Zoning

PLEASE RETURN THE BELOW FORM

USE THIS OR CODE TO GO DIRECTLY TO THE WEBSITE



MORE INFORMATION ON THIS CASE CAN BE FOUND ON THE CITY'S WEBSITE: HTTPS://SITES.GOOGLE.COM/SITE/ROCKWALLPLANNING/DEVELOPMENT-CASES

| Case No. Z2019-017: 1451 FM 1141 |
|-----------------------------------------------------------------------------------------------------------------------------------------------------------------------------------------------------------------------------------------------------------------------------------------------------------------------------------------------------------------------------------------------------------------------------------------|
| Please place a check mark on the appropriate line below: |
| I am in favor of the request for the reasons listed below. |
| I am opposed to the request for the reasons listed below. |
| I, as well as many Residents in CARUTH LAKES, oppose the change to allow \$5 town homes on a 1.27 age tract. The town homes would have to use the entrances and alleys in Caruth Lakes as their only access to their homes. There is no planned parking area for guests or access to 1141 or John King Name: THOMAS GILPIN town homes would significantly negotive Address: 1100 HIDDEN LAKES WAY ROCKWALL, TX 75087 affect home value. |
| Mear this Vicinit |

Tex. Loc. Gov. Code, Sec. 211.006 (d) If a proposed change to a regulation or boundary is protested in accordance with this subsection, the proposed change must receive, in order to take effect, the affirmative vote of at least three-fourths of all members of the governing body. The protest must be written and signed by the owners of at least 20 percent of either: (1) the area of the lots or land covered by the proposed change; or (2) the area of the lots or land immediately adjoining the area covered by the proposed change and extending 200 feet from that area.

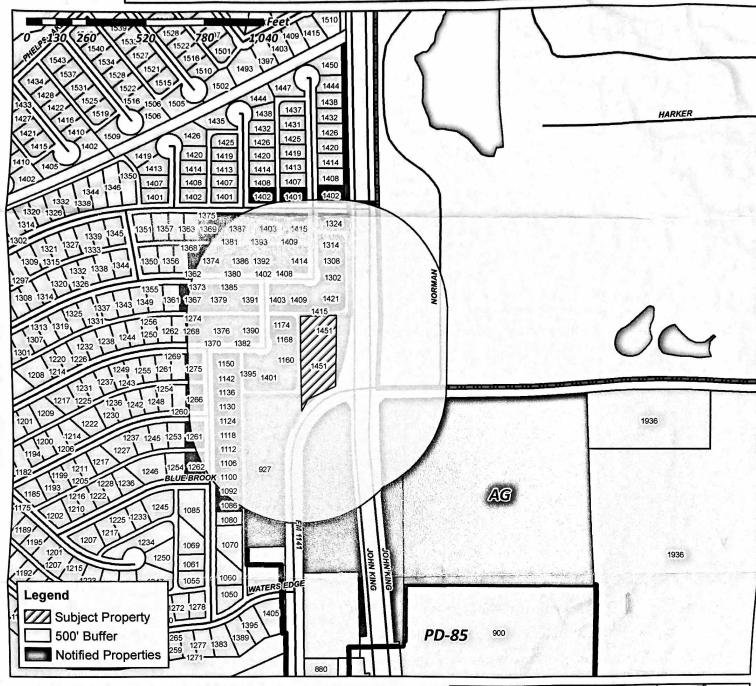
PLEASE SEE LOCATION MAP OF SUBJECT PROPERTY ON THE BACK OF THIS NOTICE



City of Rockwall

Planning & Zoning Department 385 S. Goliad Street Rockwall, Texas 75087 (P): (972) 771-7745 (W): www.rockwall.com The City of Rockwall GIS maps are continually under development and therefore subject to change without notice. While we endeavor to provide timely and accurate information, we make no guarantees. The City of Rockwall makes no warranty, express or implied, including warranties of merchantability and fitness for a particular purpose. Use of the information is the sole responsibility of the user.





Case Number: Z2019-017

Case Name: Zoning Change (AG to PD)

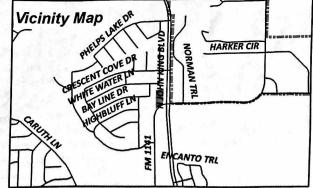
Case Type: Zoning

Zoning: Agricultural (AG) District

Case Address: 1451 FM-1141

Date Created: 8/20/2019

For Questions on this Case Call (972) 771-7745



From: Planning
To: Brooks, Korey

Subject: FW: Oppose case number Z2019-017 1451 FM 1141

Date: Monday, September 09, 2019 8:30:48 AM

Attachments: 1100 Hidden Lakes Oppose Case Number Z2019-17.pdf

More community opinion on Case number Z2019-017.pdf Community Opinion on Case Number Z2019-017.pdf

From: Thomas Gilpin

Sent: Sunday, September 8, 2019 12:50 PM **To:** Planning planning@rockwall.com>

Subject: Oppose case number Z2019-017 1451 FM 1141

Korey Brooks and Rockwall Planning and Zoning Department,

I am writing you in deep opposition to Case number Z2019-017. I, as well as many residents in Caruth Lakes and the community, oppose the change to allow 15 townhomes on a 1.27 acre tract. The residents of the townhomes would only have access to their homes by way of the Caruth Lakes neighborhood and alley ways. There is no planned access to 1141 or John King. There is also no planned parking for guests of residents other than driveways that are connected to the alleyways in the Caruth Lake subdivision. If residents of the townhomes have gatherings there is not sufficient parking and would have to park within the already established neighborhood. This plan is poorly designed and seems to have only one goal and that is to pack in as many residents into a 1.27 acre tract without any thought of the impact on residents of the townhomes and the residents of the established near by communities. The plan would significantly negatively affect home values near the vicinity of the development. I have attached a copy of my opposition as well as many opinions about the case from community residents via nextdoor.com.

Thank you, Thomas Gilpin 1100 Hidden Lakes Way Rockwall, TX 75087

13 NORTHWEST RESIDENTIAL DISTRICT

↑ NORTHERN ESTATES majority of the acreage in this district. These developments DISTRICT (PAGE 1-24) are the Caruth Lakes and Stone Creek Subdivisions. The remainder of this district is expected to develop with similar medium density residential housing product. DISTRICT STRATEGIES The Northwest Residential District is expected to continue to 2 Shops at Stone Creek provide master planned suburban neighborhoods in the BORDEAUX future and has no areas that are thought to be transitioning. B Based on these assumptions the strategies for this district EATHERSTONE DR are as follows: Suburban Residential. Many of the remaining tracts of NORTH LAKESHORE DISTRICT (PAGE 1-22) land in this area have been entitled with planned development districts that are targeted at bringing similar Suburban Residential products as those that Current Suburban Residential currently exist in the Caruth Lakes and Stone Creek Subdivisions. Any new residential development in NORTHEAST RESIDENTIAL DISTRICT (PAGE 1-23) these areas should be highly amenitized and include a mixture of lots similar to the lot mixture in the Stone Creek Subdivision. Neighborhood/Convenience Centers. The commercial in this district is intended to support the existing residential subdivisions and should be compatible in scale with the adjacent residential structures. These areas should provide pedestrian access between the E QUAIL RUN RD Neighborhood/Convenience Centers and the Suburban Residential developments. John King Boulevard Trail Plan. A ten (10) foot hike/bike trail should be incorporated along John King Boulevard with rest stops and signage as indicated in Appendix 'B' of this Comprehensive Plan. POINTS OF REFERENCE A. J. W. Williams Middle School B. The Park at Stone Creek C. Stone Creek Subdivision **D.** Fire Station #3 E. The Parks at Squabble Creek CARUTHIA F. Caruth Lakes Subdivision LAND USE PALETTES Current Land Use John King Boulevard ■ Future Land Use Trail Plan Rest Stop/Trailblazer Pylon DOWNTOWN DISTRICT (PAGE 1-14) ◆ CENTRAL DISTRICT (PAGE 1-13) 2 Kroger Shopping Center 00.96% 2 Future Neighborhood/Convenience Center 03.79% 05.99% 31.38% TXDOT 4D COMMERCIAL 9.38% MINOR COLLECTOR 2,347 RESIDENTIAL 90.62% M4U MIXED USE M4D 0.00% Current Suburban Residential COMMERCIAL/RETAIL (CR) 60.20-ACRES 09.38% 1,782 MEDIUM DENSITY RESIDENTIAL (MDR) 581.3-ACRES 90.62% 1.38% PARKS AND OPEN SPACE (OS) 315.22-ACRES PUBLIC (P) 38.11-ACRES 57.88% 8.95% 5,328 QUASI-PUBLIC (QP) 9.66-ACRES

DISTRICT DESCRIPTION

The *Northwest Residential District* is characterized by the two (2) large master planned communities that make up the

FISCAL IMPACT ANALYSIS TOOL

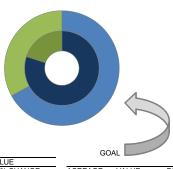
ASSUMPTIONS: (1) All values are based on the Appraised Value and not the Market Value; (2) All Agricultural (AG) District land is assumed to be residential under Current Zoning and zoned in accordance to the Future Land Use Map under Current Zoning at Build Out. DISCLAIMER: The information provided below is not a reasonable basis for the approval or denial of any zoning case. This is a general tool that is meant to assist elected and appointed officials in the understanding the potential fiscal impacts of a zoning request, and to track conformance to the Comprehensive Plan's targeted land use ratios of 80% residential to 20% commercial land use, which is intended to yield a 67% residential value to 33% commercial value. SUMMARY OF METHODOLOGY: The methods used in this study are based on a rough fiscal impact analysis, and involve reducing the City's land values down to a per square footage cost to estimate potential impact on existing property value. The cost of service model is constructed

around the City's current fiscal year costs versus the percentage of land area that is currently residential and non-residential. A per capita multiplier and average cost method were used to estimate sales tax. CASE NO.: Z2019-017

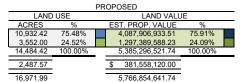
CASE NAME: Zoning Change (AG to PD) for Townhomes







| | PRESENT | | | | | | | | |
|-----------------|-----------|---------|--|-----------------------------|--|--|--|--|--|
| | LAND USE | | | LAND VALUE | | | | | |
| | ACRES | % | | EST. PROP. VALUE % | | | | | |
| RESIDENTIAL | 10,932.42 | 75.48% | | \$ 4,084,912,315.77 75.90% | | | | | |
| NON-RESIDENTIAL | 3,552.00 | 24.52% | | \$ 1,297,389,588.23 24.10% | | | | | |
| | 14,484.42 | 100.00% | | \$ 5,382,301,904.00 100.00% | | | | | |
| OPEN SPACE | 2,487.57 | | | \$ 380,531,381.26 | | | | | |
| TOTAL | 16,971.99 | | | \$ 5,762,833,285.26 | | | | | |



OTHER BENCHMARKS

Additional Citizens Added to Population Estimated Non-Resident Consumers in City

| LAN | ID USE | LAND VA | ALUE | | | |
|------|----------|-----------------|----------|---------|-------|------------|
| CRES | % CHANGE | CHANGE IN VALUE | % CHANGE | ACREAGE | VALUE | DIFFERENCE |
| - | 0.00% | 2,994,617.74 | 0.06% | 80% | 67% | -8.91% |
| - | 0.00% | - | 0.00% | 20% | 33% | -8.91% |
| | | 2,994,617.74 | 0.06% | 100% | 100% | |

| RESIDENTIAL NON-RESIDENTIAL OPEN SPACE | ACRES 19,687.93 4,809.14 24,497.07 | 80.37% 19.63% 100.00% | USE |
|-------------------------------------------------------|----------------------------------------------------------------------|-------------------------------------------|----------------|
| TOTAL | 30,611.56 | | |
| RESIDENTIAL NON-RESIDENTIAL OPEN SPACE TOTAL | ACRES 19,687.93 4,809.14 24,497.07 6,114.49 30,611.56 | POSED % 80.37% 19.63% 100.00% | JRE LAN MAP |
| | CHAN ACRES | IGE % | |
| RESIDENTIAL NON-RESIDENTIAL | | 0.00% 0.00% | |
| | | | 正 |

ESTIMATED COST/REVENUES

CHANGE

| | | [A] | | [B] | | [C] | | [B] - [C] |
|-----------------------------------------------|------|------------|----|----------------|-----|-------------------|-----|-------------------|
| | Curr | ent Zoning | C | Current Zoning | Dre | posed Zoning @ BO | | Difference of |
| BENCHMARKS | Curi | ent Zoning | Р | otential @ BO | PIC | posed Zoning @ BO | Pro | posed vs. Current |
| Residential Value | \$ | 146,520.00 | \$ | 1,317,220.23 | \$ | 2,994,617.74 | \$ | 1,677,397.51 |
| Non-Residential Value | \$ | - | \$ | - | \$ | - | \$ | - |
| Residential Acreage | | 1.27 | | 1.27 | \$ | 1.27 | \$ | 1.27 |
| Non-Residential Acreage | | - | | - | \$ | • | \$ | - |
| ANNUAL REVENUES | | | | | | | | |
| Residential Revenues | \$ | 589.16 | \$ | 5,300.18 | \$ | 12.041.36 | \$ | 6,741.17 |
| Non-Residential Revenues | \$ | - | \$ | - | \$ | .2,011.00 | Š | 0,7 |
| Direct Sales Tax Increase | \$ | _ | \$ | _ | \$ | | \$ | _ |
| Indirect Sales Tax Increase | \$ | 1,138.10 | \$ | 2,193.77 | \$ | 13,657.24 | \$ | 11,463.47 |
| Total Revenues | \$ | 1,138.10 | \$ | 7,493.96 | \$ | 25,698.60 | \$ | 18,204.64 |
| ANNUAL EXPENDITURES | | | | | | | | |
| Cost of Community Service for Residential | \$ | (2,024.99) | \$ | (13,162.46) | \$ | (25,312.42) | \$ | (12,149.96) |
| Cost of Community Service for Non-Residential | \$ | - 1 | \$ | | \$ | · · - / | \$ | |
| Total Estimated Expenditures | \$ | (2,024.99) | \$ | (13,162.46) | \$ | (25,312.42) | \$ | (12,149.96) |
| EST. ANN. COST/REVENUES | ď | (006.00) | • | /E 660 E0\ | • | 386.18 | \$ | 6.054.68 |
| EST. ANN. COST/REVENUES | ð | (886.89) | Ф | (5,668.50) | ð | 300.10 | Þ | 0,034.00 |



SURVEY PLAT



BRIAN S. RHODES Registered Professional Land Surveyor (972) 475-8940

This is to certify that I have, this date, made a careful and accurate survey on the ground of property 1451 F.M. 1141 , in the city of ROCKWALL, ROCKWALL COUNTY Texas.

STATE OF TEXAS COUNTY OF ROCKWALL

BEING a 0.724 of an acre parcel of land situated in the Samuel S. McCurry Survey, Abstract No. 146, 1 1/2 miles northeast from the town of Rockwall, Texas, being a parcel of land conveyed to Bacil H. Tanner and Nelda R. Tanner, as recorded in Instrument No. 20150000016186 of the Official Public Records of Rockwall County, Texas, as shown on survey, and being more particularly described by metes and bounds as follows:

BEGINNING at a found 1/2-inch iron rod for corner on the northwesterly right-of-way line of Farm to Market (F.M.) 1141, being the southeast corner of a called Green Space in Caruth Lakes, Phase 6, an addition to the City of Rockwall, according to the plat thereof, recorded in Volume F. Page 259, of the Plat Records of Rockwall County, Texas, and being the southwest corner of said Tanner parcel;

THENCE North 01 degrees 22 minutes 19 seconds West, leaving said right-of-way, a distance of 272.25 feet to a found 3/8-inch iron rod for corner, being the southwest corner of a parcel of land conveyed to Frank J. Tanner and Wilma G. Tanner, as recorded in Volume 134, Page 552, of the Deed Records of Rockwall County, Texas;

THENCE North 88 degrees 07 minutes 18 seconds East, along the south line of said Tanner/134-552 parcel, a distance of 158.42 feet to a set 1/2-inch yellow-capped iron rod for corner, being on the west line of Lot 1, Block X, of said addition, being on the west right-of-way line of John King Boulevard:

THENCE South 00 degrees 13 minutes 40 seconds West, along said right-of-way, a distance of 166.19 feet to a found "X" cut in concrete for corner, being on the northwesterly right-of-way line of said F.M. 1141;

THENCE South 65 degrees 08 minutes 37 seconds West, along said right-of-way, a distance of 136.40 feet to a found 1/2-inch iron rod for corner;

THENCE continuing along said right-of-way. South 26 degrees 57 minutes 27 seconds West, a distance of 60.41 feet to a PLACE OF BEGINNING and containing 31,540 square feet or 0.724 of an acre of land.





THIS CERTIFICATION DOES NOT TAKE INTO CONSIDERATION ADDITIONAL FACTS THAT AN ACCURATE TITLE SEARCH AND OR EXAMINATION MIGHT DISCLOSE.

1529 E. I-30, STE. 106, GARLAND, TX 75043 - FRM REGISTRATION NO. 10194052 The plot hereon is true, correct, and accurate representation of the property as determined by survey, the lines and dimensions of said property being as indicated by the plat:

TITLE AND ABSTRACTING WORK FURNISHED BY JAMES TANNER

THERE ARE NO ENCROACHMENTS, CONFLICTS, OR PROTRUSIONS, EXCEPT AS SHOWN.

1" = 60" Scale: 1/22/2019 Date:

G. F. No.:

OR OTHER PARTIES SHALL BE AT THEIR RISK AND UNDERSIGNED IS NOT RESPONSIBLE TO OTHER FOR ANY LOSS RESULTING THEREFROM. THIS SURVEY WAS PERFORMED EXCLUSIVELY FOR JAMES TANNER

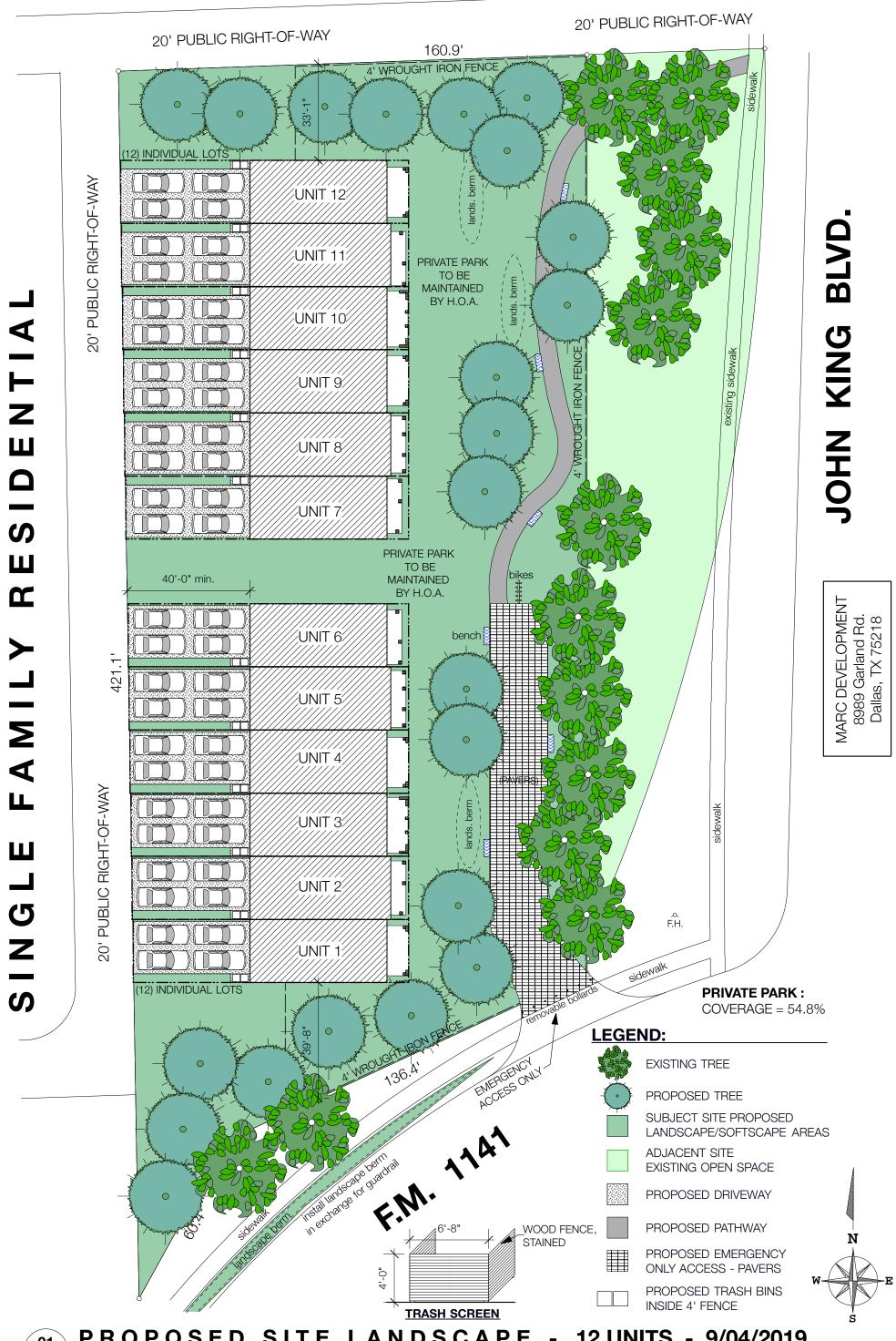
USE OF THIS SURVEY FOR ANY OTHER PURPOSE

103080 Job no.: Drawn by:

LEGEND CLLOS-CATED MON 800 SET UNLESS OTHERWISE NOTED



SINGLE FAMILY RESIDENTIAL



PROPOSED SITE LANDSCAPE - 12 UNITS - 9/04/2019 01

Scale: 1" = 30'-0" **1.00**/



























CITY OF ROCKWALL

ORDINANCE NO. 19-XX

AN ORDINANCE OF THE CITY COUNCIL OF THE CITY OF ROCKWALL, TEXAS, AMENDING THE UNIFIED DEVELOPMENT CODE [ORDINANCE NO. 04-38] OF THE CITY OF ROCKWALL, AS HERETOFORE AMENDED, SO AS TO CHANGE THE ZONING FROM AN AGRICULTURAL (AG) DISTRICT TO PLANNED DEVELOPMENT DISTRICT XX (PD-XX) FOR RESIDENTIAL-OFFICE (RO) DISTRICT LAND USES ON THE SUBJECT PROPERTY, BEING A 1.27-ACRE TRACT OF LAND IDENTIFIED AS TRACTS 29 & 29-1 OF THE S. S. McCURRY SURVEY, ABSTRACT NO. 146, CITY OF ROCKWALL, ROCKWALL COUNTY, TEXAS AND MORE FULLY DESCRIBED HEREIN BY EXHIBIT 'A' AND DEPICTED BY EXHIBIT 'B': PROVIDING FOR SPECIAL CONDITIONS; PROVIDING FOR A PENALTY OF FINE NOT TO EXCEED THE SUM OF TWO THOUSAND DOLLARS (\$2,000.00) FOR EACH PROVIDING FOR A SEVERABILITY CLAUSE: PROVIDING FOR A REPEALER CLAUSE; PROVIDING FOR AN EFFECTIVE DATE.

WHEREAS, the City of Rockwall has received a request from Lance Tyler of Marc Development, LLC for the approval of a zoning change from an Agricultural (AG) District to a Planned Development District for Residential-Office (RO) District land uses, on a 1.27-acre tract of land identified as Tracts 29 & 29-1 of the S. S. McCurry Survey, Abstract No. 146, City of Rockwall, Rockwall County, Texas and more fully described in *Exhibit 'A'* and depicted in *Exhibit 'B'* of this ordinance, which hereinafter shall be referred to as the *Subject Property* and incorporated by reference herein; and

WHEREAS, the Planning and Zoning Commission of the City of Rockwall and the governing body of the City of Rockwall in compliance with the laws of the State of Texas and the ordinances of the City of Rockwall have given the requisite notices by publication and otherwise, and have held public hearings and afforded a full and fair hearing to all property owners generally and to all persons interested in and situated in the affected area, and in the vicinity thereof, and the governing body in the exercise of its legislative discretion, has concluded that the Unified Development Code [*Ordinance No. 04-38*] should be amended as follows:

NOW, THEREFORE, BE IT ORDAINED BY THE CITY COUNCIL OF THE CITY OF ROCKWALL, TEXAS:

SECTION 1. That the *Subject Property* shall be used only in the manner and for the purposes authorized by this Planned Development District Ordinance and the Unified Development Code [*Ordinance No. 04-38*] of the City of Rockwall as heretofore amended, as amended herein by granting this zoning change, and as maybe amended in the future;

SECTION 2. That the development of the *Subject Property* shall generally be in accordance with the *Concept Plan*, depicted in *Exhibit 'C'* of this ordinance, attached hereto and incorporated herein by reference as *Exhibit 'C'*, which is deemed hereby to be a condition of approval of the amended zoning classification for the *Subject Property*;

SECTION 3. That the development of the *Subject Property* shall generally be in accordance with the *Master Parks and Open Space Concept Plan*, depicted in *Exhibit 'C'* of this ordinance, attached hereto and incorporated herein by reference as *Exhibit 'C'*, which is deemed hereby to

be a condition of approval of the amended zoning classification for the Subject Property;

SECTION 4. That the development of the *Subject Property* shall generally be in accordance with the *Concept Building Elevations*, depicted in *Exhibit 'D'* of this ordinance, attached hereto and incorporated herein by reference as *Exhibit 'D'*, which is deemed hereby to be a condition of approval of the amended zoning classification for the *Subject Property*;

SECTION 5. That the development of the *Subject Property* shall generally be in accordance with the *Density and Development Standards*, outlined in *Exhibit 'E'* of this ordinance, attached hereto and incorporated herein by reference as *Exhibit 'E'*, which is deemed hereby to be a condition of approval of the amended zoning classification for the *Subject Property*;

SECTION 6. That the development of the *Subject Property* shall be in conformance with the schedule listed below (except as set forth below with regard to simultaneous processing and approvals).

- (a) The procedures set forth in the City's subdivision regulations on the date this ordinance is approved by the City, as amended by this ordinance (*including Subsections 5(b) through 5(e) below*), shall be the exclusive procedures applicable to the subdivision and platting of the *Subject Property*.
- (b) The following plans and plats shall be required in the order listed below (except as set forth below with regard to simultaneous processing and approvals). The City Council shall act on an application for a Master Parks and Open Space Plan in accordance with the time period specified in Section 212.009 of the Texas Local Government Code.
 - (1) Master Parks and Open Space Plan
 - (2) PD Site Plan
 - (3) Final Plat
- (c) Master Parks and Open Space Plan. A Master Parks and Open Space Plan for the Subject Property, prepared in accordance with Exhibit 'C' of this ordinance, shall be considered for approval by the Planning and Zoning Commission and City Council (if necessary) following a recommendation of the Parks and Recreation Board.
- (d) PD Site Plan. A PD Site Plan for the development shall be submitted and shall identify all site/landscape/hardscape plan(s) for all open space, neighborhood parks, trail systems, street buffers and entry features.
- (e) Final Plat. Prior to the issuance of any building permits, a Final Plat shall be submitted for approval.

SECTION 6. That any person, firm, or corporation violating any of the provisions of this ordinance shall be deemed guilty of a misdemeanor and upon conviction shall be punished by a penalty of fine not to exceed the sum of *Two Thousand Dollars* (\$2,000.00) for each offense and each and every day such offense shall continue shall be deemed to constitute a separate offense:

SECTION 7. That if any section, paragraph, or provision of this ordinance or the application of that section, paragraph, or provision to any person, firm, corporation or situation is for any reason judged invalid, the adjudication shall not affect any other section, paragraph, or provision of this ordinance or the application of any other section, paragraph or provision to any other

Z2019-017: John King/FM-1141 (AG to PD) Ordinance No. 19-XX; PD-XX person, firm, corporation or situation, nor shall adjudication affect any other section, paragraph, or provision of the Unified Development Code, and the City Council declares that it would have adopted the valid portions and applications of the ordinance without the invalid parts and to this end the provisions for this ordinance are declared to be severable;

SECTION 8. The standards in this ordinance shall control in the event of a conflict between this ordinance and any provision of the Unified Development Code or any provision of the City Code, ordinance, resolution, rule, regulation, or procedure that provides a specific standard that is different from and inconsistent with this ordinance. References to zoning district regulations or other standards in the Unified Development Code (including references to the *Unified Development Code*), and references to overlay districts, in this ordinance or any of the Exhibits hereto are those in effect on the date this ordinance was passed and approved by the City Council of the City of Rockwall, Texas;

SECTION 9. That this ordinance shall take effect immediately from and after its passage;

PASSED AND APPROVED BY THE CITY COUNCIL OF THE CITY OF ROCKWALL, TEXAS, THIS THE 7TH DAY OF OCTOBER, 2019.

| ATTEST: | Jim Pruitt, Mayor |
|----------------------------------------------------|-------------------|
| Kristy Cole, City Secretary | |
| APPROVED AS TO FORM: | |
| Frank J. Garza, City Attorney | |
| 1 st Reading: <u>September 16, 2019</u> | |
| 2 nd Reading: October 7, 2019 | |

Exhibit 'A': Legal Description

BEING a 0.774-acre parcel of land situated in the Samuel S. McCurry Survey, Abstract No. 146, 1½ miles northeast from the town of Rockwall, Texas, being a parcel of land conveyed to Bacil H. Tanner and Nelda R. Tanner, are recorded in Instrument No. 20180000016386 of the Public Records of Rockwall County, Texas as shown on the survey, and being more particularly described by metes and bounds as follows:

BEGINNING at a found ½-inch iron rod found corner on the northwesterly right-of-way of Farm-to-Market (F.M.) 1141, being the southeast corner of a greenspace in Caruth Lakes, Phase 6, an addition to the City of Rockwall, according to the plat thereof, recorded in Volume F. Page 259, of the Plat Records of Rockwall County, Texas, and being the southwest corner of said Tanner parcel;

THENCE North 01 degrees 22 minutes 19 seconds West, leaving the said right-of-way, a distance of 272.25 feet to a 3/8-inch iron rod for corner, being the southeast corner of a parcel of land conveyed to Frank J. Tanner and Wilma G. Tanner, as recorded in volume 137, Page 552, of the Deed Records of Rockwall County, Texas;

THENCE North 88 degrees 07 minutes 18 seconds East, along the south line of said Tanner/134-552 parcel, a distance of 158.42-feet to a set ½-inch yellow-capped iron rod for corner being on the west line of Lot 1, Block X, of said addition, being on the west right-of-way line of John King Boulevard;

Thence South 00 degrees 13 minutes 40 seconds West, along said right-of-way, a distance of 166.19-feet to a found "X" cut in the concrete for corner, being on the northwesterly right-of-way line of said F.M. 1141;

Thence South 65 degrees, 08 minutes 37 seconds West, along said right-of-way, a distance of 136.40-feet to a found ½-inch iron rod for corner:

THENCE continuing along said right-of-way, South 26 degrees 57 minutes 27 seconds West, a distance of 60.41-feet to a PLACE OF BEGINNING and containing 31.540 square feet or 0.724 of an acre of land.

Exhibit 'B': Survey

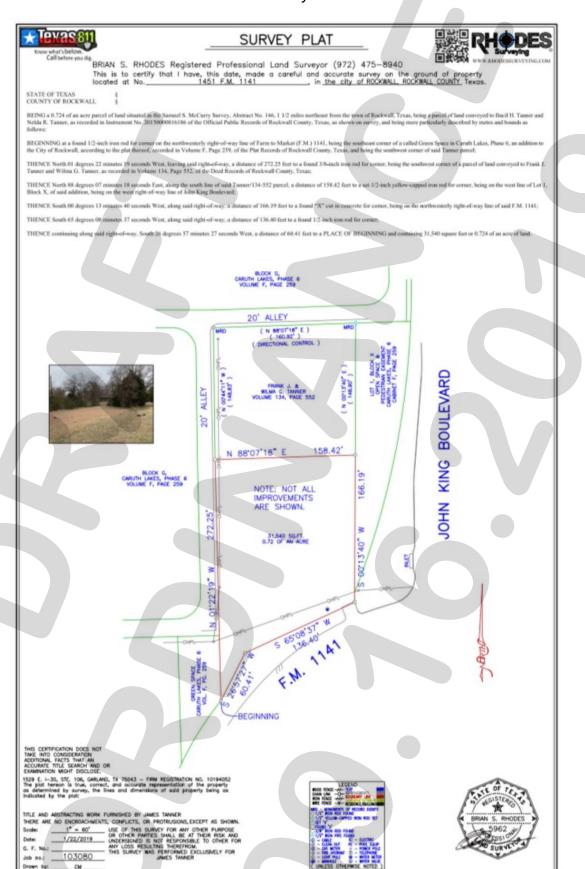


Exhibit 'C':Site, Master Parks, and Open Space Concept Plan

SINGLE FAMILY RESIDENTIAL

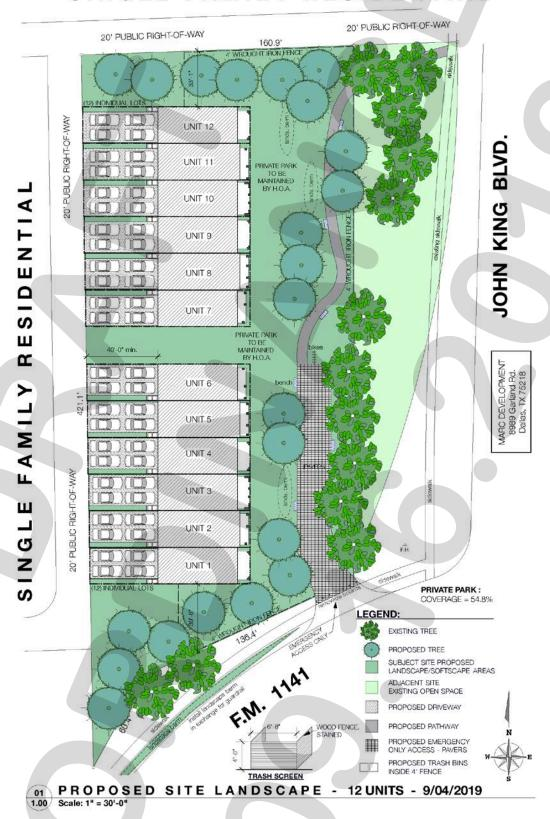


Exhibit 'D':Concept Building Elevations



Exhibit 'E':

Density and Development Standards

Density and Development Standards.

- 1. Permitted Uses. Unless specifically provided by this Planned Development District ordinance, only *Townhomes* constructed in conformance with *Exhibits 'C'* & 'D' shall be permitted on the *Subject Property*.
- 2. Density and Dimensional Requirements. Unless specifically provided by this Planned Development District ordinance, the development standards stipulated by the Residential-Office (RO) District, as specified by Article V, District Development Standards, of the Unified Development Code (UDC) are applicable to all development on the Subject Property. The maximum permissible density for the Subject Property shall not exceed 9.45 dwelling units per gross acre of land; however, in no case should the proposed development exceed 12 units. All lots shall conform to the standards depicted in Table 1, which are as follows:

Table 1: Lot Dimensional Requirements

| Minimum Lot Width ⁽¹⁾ | 24' |
|---------------------------------------------------------|----------|
| Minimum Lot Depth | 75' |
| Minimum Lot Area | 1,800 SF |
| Minimum Front Yard Setback (2) & (5) | 5' |
| Minimum Side Yard Setback (2) | 0'/10' |
| Minimum Length of Driveway Pavement | 30' |
| Maximum Height ⁽³⁾ | 36' |
| Minimum Rear Yard Setback (2) & (4) | 20' |
| Minimum Area/Dwelling Unit (SF) [Air Conditioned Space] | 2,000 SF |
| Maximum Lot Coverage | 45% |
| Permitted Encroachment in Required Setbacks (5) | Allowed |
| | |

General Notes:

- 1: The minimum lot width shall be measured at the Front Yard Building Setback.
- 2. No townhome shall be constructed closer than 30-feet from FM-1141 or the northern property line.
- 3: The *Maximum Height* shall be measured to the eave or top plate (*whichever is greater*) of the single-family home.
- 4: As measured from the rear yard property line.
- ⁵: Sunrooms, porches, stoops, bay windows, balconies, masonry clad chimney, eaves, and similar architectural features may encroach beyond the *Front Yard Building Setback* by up to ten (10) feet for a property; however, the encroachment shall not exceed five (5) feet on side yard setbacks (adjacent to a street) and shall not encroach into public right-of-way. A sunroom is an enclosed room no more than 15-feet in width that has glass on at least 50% of each of the encroaching faces.
- 6: A minimum of a ten (10) foot separation between detached buildings shall be required.
- 3. Building Standards. All development shall adhere to the following building standards:
 - (a) Masonry Requirement. The minimum masonry requirement for the exterior façades of all buildings shall be 90%. For the purposes of this ordinance, the masonry requirement shall be limited to full width brick, natural stone, and cast stone. Cementitious fiberboard horizontal lap-siding (e.g. HardiBoard or Hardy Plank) and stucco (i.e. three [3] part stucco or a comparable -- to be determined by staff) may be used for up to 90% of the masonry requirement.
 - (b) Roof Pitch. All buildings shall be designed such that no roof mounted mechanical equipment (i.e. HVAC, satellite, vents, etc.) shall be visible from any direction. Note: Screening of mechanical equipment is necessary for all equipment regardless of

Exhibit 'E':

Density and Development Standards

location (i.e. roof mounted, ground mounted, or otherwise attached to the building and/or located on the site).

- (c) Garage Orientation. All garages are required to be rear entry and shall generally conform to the Concept Plan depicted in Exhibit 'C' of this ordinance.
- 4. Anti-Monotony Restrictions. The building elevations shall generally conform to Exhibit 'D'; however, they shall also adhere to the following Anti-Monotony Requirements:
 - (1) Identical brick blends, paint colors, and cementaceous products (*i.e. Hardy Plank lap siding, etc.*) may not occur on adjacent (*side-by-side*) properties within the development without at least two (2) intervening townhomes of differing materials on the same side of the adjacent townhome beginning with the adjacent property.
 - (2) Front building elevations shall not repeat along any block face without at least two (2) intervening townhomes of differing appearance on the same block face within the development. The rear elevation of the townhomes backing to existing subdivision shall not repeat without at least two (2) intervening townhomes of differing appearance. Townhomes are considered to have a differing appearance if any of the following two (2) items deviate:
 - (a) Front Encroachment (i.e. porch and/or sunroom) Type and Layout
 - (b) Differing Primary Exterior Materials
 - (c) Roof Type and Layout
 - (d) Articulation of the Front Façade
 - (3) The development shall allow for a maximum of one (1) compatible roof color, and all roof shingles shall be an architectural or dimensional shingle (3-Tab Roofing Shingles are prohibited).
- 5. Fencing Standards. All fences shall be required to be wrought iron or tubular steel fence. Wrought iron/tubular steel fences shall be a minimum of four (4) feet in height; however, may not exceed a maximum of six (6) feet.
- 6. Landscape and Hardscape Standards.
 - (1) Landscape. Landscaping shall be reviewed and approved with the PD Site Plan. All Canopy/Shade Trees planted within this development shall be a minimum of four (4) caliper inches in size and all Accent/Ornamental/Under-Story Trees shall be a minimum of four (4) feet in total height.
 - (2) Landscape Buffers. All landscape buffers and plantings located within the buffers shall be maintained by the Homeowner's Association (HOA).
 - (a) Landscape Buffer and Sidewalks. A minimum of a ten (10) foot landscape buffer shall be provided along FM-1141 and shall incorporate ground cover, a built-up berm and shrubbery or a combination thereof along the entire length of the frontage. Berms and shrubbery shall have a minimum height of 30-inches and a maximum height of 48-inches. In addition, three (3) canopy trees and four (4) accent trees shall be planted per 100-feet of linear frontage. The developer shall

Exhibit 'E':

Density and Development Standards

also be responsible for the construction of a five (5) foot sidewalk situated within the landscape buffer adjacent to FM-1141.

- (3) *Irrigation Requirements*. Irrigation shall be installed for all required landscaping located within common areas, landscape buffers and/or open space. Irrigation installed in these areas shall be designed by a Texas licensed irrigator or landscape architect and shall be maintained by the Homeowner's Association (HOA).
- (4) *Hardscape*. Hardscape plans indicating the location of all sidewalks and trails shall be reviewed and approved with the *PD Site Plan*.
- 7. Lighting. Light poles shall not exceed 20-feet in total height (i.e. base and lighting standard). All fixtures shall be directed downward and be positioned to contain all light within the development area.
- 8. Trash Dumpster Enclosures. Trash dumpster enclosures shall be constructed and located in accordance with the detail and locations contained in Exhibit 'C' of this ordinance.
- 9. Buried Utilities. New distribution power-lines required to serve the Subject Property shall be placed underground, whether such lines are located internally or along the perimeter of the Subject Property, unless otherwise authorized by the City Council. Temporary power-lines constructed across undeveloped portions of the Subject Property to facilitate development phasing and looping may be allowed above ground, but shall not be considered existing lines at the time the area is developed, and if they are to become permanent facilities, such lines shall be placed underground pursuant to this paragraph. Franchise utilities shall be placed within a ten (10) foot public utility easement behind the sidewalk, between the home and the property line.
- 10. Homeowner's Association (HOA). A Homeowner's Association shall be created to enforce the restrictions established in accordance with the requirements of Section 38-15 of the Subdivision Regulations contained within the Municipal Code of Ordinances of the City of Rockwall. The HOA shall also maintain all private neighborhood parks, trails, open space and common areas (including drainage facilities), irrigation, landscaping, screening fences and neighborhood signage associated with this development.
- 11. Variances. The variance procedures and standards for approval that are set forth in the Unified Development Code shall apply to any application for variances to this ordinance.

From: Lance Tyler

To: Miller, Ryan

Cc: Brooks, Korey

Subject: 1141/John King

Date: Thursday, September 12, 2019 2:03:41 PM

Ryan,

I would like to withdraw our Request for Townhomes.

Please take off agenda for City Council on the 16th.

Be in touch soon,

Thank you,

Lance Tyler